CTC-0001 (NEW 07/2018)

### ROAD REPAIR AND ACCOUNTABILITY ACT OF 2017 PROJECT BASELINE AGREEMENT

South Watt Avenue Improvement Project - Florin Road to Jackson Road

Resolution LPP-P-2021-14B

	(will be completed by CTC)
1.	FUNDING PROGRAM
	Active Transportation Program
	Solutions for Congested Corridors Program
	State Highway Operation and Protection Program
	Trade Corridor Enhancement Program
2.	PARTIES AND DATE
2.1	This Project Baseline Agreement (Agreement) for the South Watt Avenue Improvement Project - Florin Road to Jackson Road, effective on, June 23, 2021 (will be completed by CTC), is made by and between the California Transportation Commission (Commission), the California Department of Transportation (Caltrans), the Project Applicant, Sacramento Transportation Authority, and the Implementing Agency, Sacramento County, sometimes collectively referred to as the "Parties".
3.	RECITAL
3.2	Whereas at its December 2, 2020 meeting the Commission approved the Local Partnership Program (Competitive), and included in this program of projects the <i>South Watt Avenue Improvement Project - Florin Road to Jackson Road</i> , the parties are entering into this Project Baseline Agreement to document the project cost, schedule, scope and benefits, as detailed on the Project Programming Request Form attached hereto as <u>Exhibit A</u> and the Project Report attached hereto as <u>Exhibit B</u> , as the baseline for project monitoring by the Commission.
3.3	The undersigned Project Applicant certifies that the funding sources cited are committed and expected to be available; the estimated costs represent full project funding; and the scope and description of benefits is the best estimate possible.
4.	GENERAL PROVISIONS
	The Project Applicant, Implementing Agency, and Caltrans agree to abide by the following provisions:
4.1	To meet the requirements of the Road Repair and Accountability Act of 2017 (Senate Bill [SB] 1, Chapter 5, Statutes of 2017) which provides the first significant, stable, and on-going increase in state transportation funding in more than two decades.
4.2	To adhere, as applicable, to the provisions of the Commission:
	Resolution Insert Number, "Adoption of Program of Projects for the Active Transportation Program", dated
	Resolution G-20-79, "Adoption of Program of Projects for the Local Partnership Program", dated December 2, 2020
	Resolution Insert Number, "Adoption of Program of Projects for the Solutions for Congested Corridors Program", dated
	Resolution Insert Number, "Adoption of Program of Projects for the State Highway Operation and Protection Program", dated
	Resolution Insert Number, "Adoption of Program of Projects for the Trade Corridor Enhancement Program", dated

Project Baseline Agreement Page 1 of 3

- 4.3 All signatories agree to adhere to the Commission's Local Partnership Program (Competitive), Guidelines. Any conflict between the programs will be resolved at the discretion of the Commission.
- 4.4 All signatories agree to adhere to the Commission's SB 1 Accountability and Transparency Guidelines and policies, and program and project amendment processes.
- 4.5 The Sacramento County agrees to secure funds for any additional costs of the project.
- 4.6 The Sacramento County agrees to report to Caltrans on a quarterly basis; after July 2019, reports will be on a semi-annual basis on the progress made toward the implementation of the project, including scope, cost, schedule, outcomes, and anticipated benefits.
- 4.7 Caltrans agrees to prepare program progress reports on a quarterly basis; after July 2019, reports will be on a semi-annual basis and include information appropriate to assess the current state of the overall program and the current status of each project identified in the program report.
- 4.8 The Sacramento County agrees to submit a timely Completion Report and Final Delivery Report as specified in the Commission's SB 1 Accountability and Transparency Guidelines.
- 4.9 All signatories agree to maintain and make available to the Commission and/or its designated representative, all work related documents, including without limitation engineering, financial and other data, and methodologies and assumptions used in the determination of project benefits during the course of the project, and retain those records for four years from the date of the final closeout of the project. Financial records will be maintained in accordance with Generally Accepted Accounting Principles.
- 4.10 The Transportation Inspector General of the Independent Office of Audits and Investigations has the right to audit the project records, including technical and financial data, of the Department of Transportation, the Project Applicant, the Implementing Agency, and any consultant or sub-consultants at any time during the course of the project and for four years from the date of the final closeout of the project, therefore all project records shall be maintained and made available at the time of request. Audits will be conducted in accordance with Generally Accepted Government Auditing Standards.

### 5. SPECIFIC PROVISIONS AND CONDITIONS

5.1 <u>Project Schedule and Cost</u>See Project Programming Request Form, attached as <u>Exhibit A</u>.

### 5.2 Project Scope

See Project Report or equivalent, attached as <u>Exhibit B</u>. At a minimum, the attachment shall include the cover page, evidence of approval, executive summary, and a link to or electronic copy of the full document.

5.3 Other Project Specific Provisions and Conditions

### Attachments:

Exhibit A: Project Programming Request Form

Exhibit B: Project Report

Project Baseline Agreement Page 2 of 3

### SIGNATURE PAGE TO PROJECT BASELINE AGREEMENT

South Watt Avenue Improvement Project - Florin Road to Jacks

Resolution	
Sabrina Drago	
Executive Director, Sacramento Transportation Authority	
Project Applicant	
Ron E. Vicari	5/5/2021 Date
Director, Sacramento County Department of Transportation	
Implementing Agency	
Larl I she for	5/13/2021
Amarjeet S. Benipal	Date
District Director	
California Department of Transportation	
Toks Omishakin	0 17 21 Date
Director	
California Department of Transportation	
Wilch W-	07/07/21
Mitchell Weiss	Date
Executive Director	
California Transportation Commission	

## EXHIBIT A: Project Programming Request Form TO PROJECT BASELINE AGREEMENT

South Watt Avenue Improvement Project - Florin Road to Jackson Road

### PROJECT PROGRAMMING REQUEST (PPR)

PRG-0010 (REV 08/2020)

PPR ID ePPR-5924-2020-0003 v2

21					
Amendment (Existin	ng Project) X YES	□ NO			Date 04/28/2021 20:30:12
Programs X L	PP-C LPP-	F SCCP	TCEP S	TIP Other	
District N.	S. EA	Project ID	PPNO	Nominat	ing Agency
03			1807	Sacramento Trar	sportation Authority
County	Route	PM Back	PM Ahead	Co-Nomin	ating Agency
Sacramento					Ø
20	3	**		MPO	Element
100				SACOG	Local Assistance
Pr	oject Manager/Conta	act	Phone	Email	Address
	Heather Yee		916-874-9182	yeeh@sa	accounty.net
Project Title					

South Watt Avenue Improvement Project - Florin Road to Jackson Road: STA nomination

### Location (Project Limits), Description (Scope of Work)

In Sacramento County, on South Watt Avenue from Jackson Road to Florin Road. Construct: widening from two to four lanes; installing buffered Class II bike lanes; sidewalks; intersection upgrades; constructing landscaped medians and center turn lanes; and rehabilitating and resurfacing the existing pavement.

Component		Implementing Agency									
PA&ED	Sacramento County	acramento County									
PS&E	Sacramento County	acramento County									
Right of Way	Sacramento County	acramento County									
Construction	Sacramento County	Sacramento County									
Legislative Districts				7							
Assembly:	7,8,9	Senate:	6	Congressional:	6,7						
Project Milestone				Existing	Proposed						
Project Study Report App	proved										
Begin Environmental (PA	&ED) Phase			01/03/2020	12/15/2006						
Circulate Draft Environme	ental Document	Document Type [	EIR	01/01/2021	06/11/2007						
Draft Project Report				03/01/2021	04/28/2021						
End Environmental Phase	e (PA&ED Milestone)			04/18/2021	12/05/2007						
Begin Design (PS&E) Pha	ase			06/01/2021	06/01/2021						
End Design Phase (Read	ly to List for Advertiser	nent Milestone)		01/03/2023	01/03/2023						
Begin Right of Way Phas	е			06/01/2021	06/01/2021						
End Right of Way Phase	(Right of Way Certifica	ation Milestone)		12/05/2022	12/05/2022						
Begin Construction Phase	e (Contract Award Mile	estone)		04/01/2023	04/01/2023						
End Construction Phase	(Construction Contract	Acceptance Miles	itone)	01/06/2025	01/06/2025						
Begin Closeout Phase				04/01/2025	04/01/2025						
End Closeout Phase (Clo	seout Report)			10/01/2025	10/01/2025						

### PROJECT PROGRAMMING REQUEST (PPR)

PRG-0010 (REV 08/2020)

PPR ID ePPR-5924-2020-0003 v2

Date 04/28/2021 20:30:12

### Purpose and Need

The primary purpose of this Project is to reduce congestion on South Watt Avenue between Jackson Road to Florin Road, providing mode choice by adding bike lanes and sidewalks, and providing safety improvements. The corridor is currently has a volume to capacity of 1.6, lacks complete bicycle and pedestrian facilities and has a high number of accidents (99 accidents/3 fatalities between 1/2014 and 12/2018).

This four-lane expansion will close the last gap needed to complete the 4-lane corridor south of US50.

This Project is identified as a Programmed Roadway Capacity need in SACOG's 2020 Metropolitan Transportation Plan/Sustainable Communities Strategy (MTP/SCS) to address current and future congestion and to enhance mobility for all modes of travel in the South Sacramento area.

This Project will provide needed safety infrastructure along this corridor such as: sidewalk construction: Class 2 bicycle lanes; transit accommodations including bus stops; raised landscaped medians; intersection upgrades; ADA improvements; traffic signal optimization; center left turn lanes, and many other features to enhance safety, reduce congestion and travel time, and increase mobility for more modes of transportation.

NHS Improvements X YES NO	Roadway Class 1	Reversible Lar	ne Analysis X YES NO
Inc. Sustainable Communities Strategy	Goals XES NO Reduce Greenhouse Gas	Emissions 🔀	YES NO
Project Outputs			
Category	Outputs	Unit	Total
Operational Improvement	Two-way left turn lanes	EA	4
Drainage	Culverts	LF	110
TMS (Traffic Management Systems)	Communications (fiber optics)	Miles	3
ADA Improvements	New curb ramp installed	EA	36
Active Transportation	Crosswalk	EA	16
Rail/ Multi-Modal	Grade separations/ rail crossing improvemnets	EA	Ĩ
TMS (Traffic Management Systems)	Closed circuit television cameras	EA	5
Operational Improvement	Intersection / Signal improvements	EA	5
TMS (Traffic Management Systems)	TMC interconnect projects	EA	5
Pavement (lane-miles)	Local road - new	Miles	6
Operational Improvement	Shoulder widening	EA	8
Bridge / Tunnel	Modified/Reconstructed bridges/tunnels	SQFT	9,010
Pavement (lane-miles)	Local road - rehabilitated Miles	Miles	6
TMS (Traffic Management Systems)	Traffic signal interconnect projects	EA	5
Active Transportation	Bicycle lane-miles	Miles	6
Active Transportation	Sidewalk miles	Miles	5.7

### PROJECT PROGRAMMING REQUEST (PPR)

PRG-0010 (REV 08/2020)

PPR ID ePPR-5924-2020-0003 v2

Date 04/28/2021 20:30:12

### Additional Information

The project is currently included in the MTIP as 3 projects, MPO ID numbers: SAC19290 (environmental, design, ROW from Florin to Jackson), SAC25192 (Construction from Fruitridge to Jackson), SAC25193 (Construction from Florin to Fruitridge). The first project (environmental, design, ROW from Florin to Jackson) is fully funded with local funds. The second project (Construction from Fruitridge to Jackson) is a segment of the full length and includes state STIP funds. The third project (Construction from Florin to Fruitridge) was unfunded. With the award of the LPP grant funds the two construction projects will be combined into a single project (one construction contract for the full project limits).

The following outputs are included in the ePPR but do not print due to the ten item limit of the form:

TMS (Traffic Management Systems) - TMC interconnect projects: 5 each

TMS (Traffic Management Systems) - Traffic signal interconnect projects: 5 each

TMS (Traffic Management Systems) - Communications (fiber optics): 3 Miles

Operational Improvement - Two-way left turn lanes: 4 each

Active Transportation - Crosswalk: 16 each, ~1,680 linear feet total

Drainage - Culverts: 110 linear feet

### Updated on 4/28/21:

Revised milestone dates for actual dates of CEQA clearance and removed NEPA as a document type. Original dates assumed and represented NEPA clearance as being needed. However NEPA is not required as funding is state only. CEQA is already complete. Revised Additional Information text to remove references to federal STIP funding and replace with State STIP funding.

Corrected project output quantity for Crosswalks. The Project will improve 16 crosswalks totaling about 1,680 linear feet. The units for this output are "each", not "feet" so the quantity was revised from 1,680 to 16.

### PROJECT PROGRAMMING REQUEST (PPR)

PRG-0010 (REV 08/2020)

PPR ID ePPR-5924-2020-0003 v2

	N.	Performance Indic	ators and Measures			
Measure	Required For	Indicator/Measure	Unit	Build	Future No Build	Change
Congestion	LPPF, LPPC,	Project Area, Corridor, County, or	Total Miles	116,100	70,400	45,700
Reduction	SCCP	Regionwide VMT per Capita and Total VMT	VMT per Capita	23.3	24.6	-1.3
	LPPF, LPPC,		Person Hours	4,037	5,161	-1,124
	SCCP	Person Hours of Travel Time Saved	Hours per Capita	0.06	0.14	-0.08
	LPPF, LPPC, SCCP	Daily Vehicle Hours of Delay	Hours	293	419	-126
System Reliability	LPPF, LPPC, SCCP	Peak Period Travel Time Reliability Index	Index	0.7	1	-0.3
	LPPF, LPPC, SCCP	Transit Service On-Time Performance	% "On-time"	0	0	0
Air Quality &	LPPF, LPPC,	Particulate Matter	PM 2.5 Tons	1.77	2.99	-1.22
SHG	SCCP, TCEP	Particulate Matter	PM 10 Tons	1.92	3.19	-1.27
	LPPF, LPPC, SCCP, TCEP	Carbon Dioxide (CO2)	Tons	231,193	342,551	-111,358
	LPPF, LPPC, SCCP, TCEP	Volatile Organic Compounds (VOC)	Tons	87.63	62.65	24.98
	LPPF, LPPC, SCCP, TCEP	Sulphur Dioxides (SOx)	Tons	2.27	3.35	-1.08
	LPPF, LPPC, SCCP, TCEP	Carbon Monoxide (CO)	Tons	1,028	1,253	-225
	LPPF, LPPC, SCCP, TCEP	Nitrogen Oxides (NOx)	Tons	216	325	-109
Safety	LPPF, LPPC, SCCP, TCEP	Number of Non-Motorized Fatalities and Non-Motorized Serious Injuries	Number	0.4	1	-0.6
	LPPF, LPPC, SCCP, TCEP	Number of Fatalities	Number	2	3	-1
	LPPF, LPPC, SCCP, TCEP	Fatalities per 100 Million VMT	Number	0.025	0.037	-0.012
	LPPF, LPPC, SCCP, TCEP	Number of Serious Injuries	Number	10	13	-3
	LPPF, LPPC, SCCP, TCEP	Number of Serious Injuries per 100 Million VMT	Number	1	1.2	-0.2
Accessibility	LPPF, LPPC, SCCP	Number of Jobs Accessible by Mode	Number	833,461	570,067	263,394
	LPPF, LPPC, SCCP	Number of Destinations Accessible by Mode	Number	41	0	41
	LPPF, LPPC, SCCP	Percent of Population Defined as Low Income or Disadvantaged Within 1/2 Mile of Rail Station, Ferry Terminal, or High-Frequency Bus Stop	%	42.39	0	42.39
Economic Development	LPPF, LPPC, SCCP, TCEP	Jobs Created (Direct and Indirect)	Number	3.19	0	3.19
Cost Effectiveness	LPPF, LPPC, SCCP, TCEP	Cost Benefit Ratio	Ratio	9.6	0	9.6
System		Do remark Condition Index	Index	100	38	62
reservation	LPPC, LPPF	Pavement Condition Index	Rating	Good	Poor	

### PROJECT PROGRAMMING REQUEST (PPR)

PRG-0010 (REV 08/2020)

PPR ID ePPR-5924-2020-0003 v2

	Performance Indicators and Measures												
Measure	Required For	Indicator/Measure	Unit	Build	Future No Build	Change							
System Preservation Bridges	LPPF, LPPC	Bridge Deck Rating	Rating	Good	Fair								
	LPPF, LPPC	Bridge Superstructure Rating	Rating	Good	Fair								
	LPPF, LPPC	Bridge Substructure Rating	Rating	Good	Fair								
Noise Level (Soundwalls Only)	LPPC, LPPF	Number of Receptors	Number	0	0	0							
	LPPC, LPPF	Properties Directly Benefited	Number	0	0	0							
	LPPC, LPPF	Number of Decibels	Number	0	0	0							

### PROJECT PROGRAMMING REQUEST (PPR)

PRG-0010 (REV 08/2020)

PPR ID ePPR-5924-2020-0003 v2

District	County	Route	EA	Project ID	PPNO
03	Sacramento				2211

South Watt Avenue Improvement Project - Florin Road to Jackson Road: STA nomination

		Fxist	ing Total P	roiect Cost	(\$1,000s)				
Component	Prior	21-22	22-23	23-24	24-25	25-26	26-27+	Total	Implementing Agency
E&P (PA&ED)	2,290							2,290	Sacramento County
PS&E	1,989							1,989	Sacramento County
R/W SUP (CT)								70.000.000.000.000	Sacramento County
CON SUP (CT)									Sacramento County
R/W		400						400	Sacramento County
CON			30,356					30,356	Sacramento County
TOTAL	4,279	400	30,356					35,035	350
		Propo	sed Total F	Project Cos	st (\$1,000s)				Notes
E&P (PA&ED)	2,290							2,290	
PS&E	1,989							1,989	
R/W SUP (CT)									
CON SUP (CT)									
R/W		400						400	
CON			30,356					30,356	
							1		
TOTAL	4,279	400	30,356					35,035	
2	4,279	400	30,356					35,035	
TOTAL	4,279 Local Fund			on Funds (	Committed	)		35,035	Program Code
TOTAL	Local Fund	s - Local T				)		35,035	20.10.400.100
TOTAL	Local Fund	s - Local T	ransportatio			25-26	26-27+	Total	
Fund #1:  Component E&P (PA&ED)	Local Fund	s - Local T	ransportatio Existing Fu	nding (\$1,	000s)	2275— 0M0200	26-27+		20.10.400.100
Fund #1:  Component E&P (PA&ED)	Local Fund	s - Local T	ransportatio Existing Fu	nding (\$1,	000s)	2275— 0M0200	26-27+	Total	20.10.400.100
TOTAL  Fund #1:  Component  E&P (PA&ED)  PS&E  R/W SUP (CT)	Local Fund Prior 2,290	s - Local T	ransportatio Existing Fu	nding (\$1,	000s)	2275— 0M0200	26-27+	Total 2,290	20.10.400.100
TOTAL  Fund #1:  Component  E&P (PA&ED)  PS&E  R/W SUP (CT)	Local Fund Prior 2,290	s - Local T	ransportatio Existing Fu	nding (\$1,	000s)	2275— 0M0200	26-27+	Total 2,290	20.10.400.100
Fund #1:  Component  E&P (PA&ED)  PS&E	Local Fund Prior 2,290	s - Local T	ransportatio Existing Fu	nding (\$1,	000s)	2275— 0M0200	26-27+	Total 2,290	20.10.400.100
Fund #1:  Component  E&P (PA&ED)  PS&E  R/W SUP (CT)  CON SUP (CT)	Local Fund Prior 2,290	s - Local T	ransportatio Existing Fu	nding (\$1,	000s)	2275— 0M0200	26-27+	Total 2,290	20.10.400.100
Fund #1:  Component E&P (PA&ED) PS&E R/W SUP (CT) CON SUP (CT) R/W	Local Fund Prior 2,290	s - Local T	ransportation Existing Fu 22-23	nding (\$1,	000s)	2275— 0M0200	26-27+	Total 2,290 100	20.10.400.100
Fund #1:  Component  E&P (PA&ED)  PS&E  R/W SUP (CT)  CON SUP (CT)  R/W  CON	Prior 2,290 100	21-22	ransportation Existing Fu 22-23	nding (\$1, 23-24	000s) 24-25	2275— 0M0200	26-27+	Total 2,290 100 4,640	20.10.400.100
Fund #1:  Component E&P (PA&ED) PS&E R/W SUP (CT) CON SUP (CT) R/W CON TOTAL	Prior 2,290 100	21-22	ransportation Existing Fu 22-23 4,640 4,640	nding (\$1, 23-24	000s) 24-25	2275— 0M0200	26-27+	Total 2,290 100 4,640	20.10.400.100 Funding Agency
Fund #1:  Component E&P (PA&ED) PS&E R/W SUP (CT) CON SUP (CT) R/W CON TOTAL	Prior 2,290 100 2,390	21-22	ransportation Existing Fu 22-23 4,640 4,640	nding (\$1, 23-24	000s) 24-25	2275— 0M0200	26-27+	Total 2,290 100 4,640 7,030	20.10.400.100 Funding Agency
Fund #1:  Component  E&P (PA&ED)  PS&E  R/W SUP (CT)  CON SUP (CT)  R/W  CON  TOTAL	Prior 2,290 100 2,390 2,290	21-22	ransportation Existing Fu 22-23 4,640 4,640	nding (\$1, 23-24	000s) 24-25	2275— 0M0200	26-27+	Total 2,290 100 4,640 7,030 2,290	20.10.400.100 Funding Agency
TOTAL  Fund #1:  Component  E&P (PA&ED)  PS&E  R/W SUP (CT)  CON SUP (CT)  R/W  CON  TOTAL  E&P (PA&ED)  PS&E	Prior 2,290 100 2,390 2,290	21-22	ransportation Existing Fu 22-23 4,640 4,640	nding (\$1, 23-24	000s) 24-25	2275— 0M0200	26-27+	Total 2,290 100 4,640 7,030 2,290	20.10.400.100 Funding Agency
Fund #1:  Component E&P (PA&ED) PS&E R/W SUP (CT) CON SUP (CT) R/W CON TOTAL  E&P (PA&ED) PS&E R/W SUP (CT)	Prior 2,290 100 2,390 2,290	21-22	ransportation Existing Fu 22-23 4,640 4,640	nding (\$1, 23-24	000s) 24-25	2275— 0M0200	26-27+	Total 2,290 100 4,640 7,030 2,290	20.10.400.100 Funding Agency
Fund #1:  Component  E&P (PA&ED)  PS&E  R/W SUP (CT)  CON SUP (CT)  R/W  CON  TOTAL  E&P (PA&ED)  PS&E  R/W SUP (CT)  CON SUP (CT)	Prior 2,290 100 2,390 2,290	21-22	ransportation Existing Fu 22-23 4,640 4,640	nding (\$1, 23-24	000s) 24-25	2275— 0M0200	26-27+	Total 2,290 100 4,640 7,030 2,290	20.10.400.100 Funding Agency

### PROJECT PROGRAMMING REQUEST (PPR)

PRG-0010 (REV 08/2020)

PPR ID ePPR-5924-2020-0003 v2

PRG-0010 (REV 08	3/2020)								
Fund #2:	Local Fund	ls - Develo	per Fees (C	ommitted)	lj.				Program Code
			Existing Fu	ınding (\$1	000s)				20.10.400.100
Component	Prior	21-22	22-23	23-24	24-25	25-26	26-27+	Total	Funding Agency
E&P (PA&ED)									
PS&E	1,889							1,889	
R/W SUP (CT)									
CON SUP (CT)									
R/W		400						400	
CON			3,439					3,439	
TOTAL	1,889	400	3,439					5,728	
		F	Proposed F	unding (\$1	,000s)				Notes
E&P (PA&ED)									
PS&E	1,889						^	1,889	
R/W SUP (CT)									
CON SUP (CT)									
R/W		400						400	
CON			3,439					3,439	
TOTAL	1,889	400	3,439					5,728	
Fund #3:	RIP - State	Cash (Cor	mmitted)				Jii (1		Program Code
-	16.		Existing Fu	ınding (\$1,	,000s)				20.30.600.620
Component	Prior	21-22	22-23	23-24	24-25	25-26	26-27+	Total	Funding Agency
E&P (PA&ED)									Sacramento Area Council of Govern
PS&E									
R/W SUP (CT)									
CON SUP (CT)									
R/W									
CON			9,000					9,000	
TOTAL			9,000					9,000	
		F	Proposed F	unding (\$1	,000s)	1			Notes
E&P (PA&ED)				1000					
PS&E									
R/W SUP (CT)									
CON SUP (CT)									
	1						+		†
R/W									
R/W CON			9,000					9,000	

### PROJECT PROGRAMMING REQUEST (PPR)

PRG-0010 (REV 08/2020)

PPR ID ePPR-5924-2020-0003 v2

Fund #4:	State SB1	LPP - Loca	al Partnershi	ip Program	n - Competi	tive progra	m (Committe	∋d)	Program Code	
	Existing Funding (\$1,000s)									
Component	Prior	21-22	22-23	23-24	24-25	25-26	26-27+	Total	Funding Agency	
E&P (PA&ED)										
PS&E										
R/W SUP (CT)										
CON SUP (CT)										
R/W										
CON			13,277					13,277		
TOTAL			13,277					13,277		
			Proposed F	unding (\$1	,000s)	100	40		Notes	
E&P (PA&ED)										
PS&E										
R/W SUP (CT)										
CON SUP (CT)										
R/W										
CON			13,277					13,277		
TOTAL			13,277					13,277		

### PROJECT PROGRAMMING REQUEST (PPR)

PPR-5924-2020-0003 \/2

PRG-0010 (REV 08/2020)	TOTAL MINING INC.	Q0201 (1114)			ePPR-5924	-2020-0003 <b>v</b> 2
100		Complete this page fo	r amendments only	<u>/</u>	Date 04/2	8/2021 20:30:12
District	Cour	nty	Route	EA	Project II	PPNO
03	Sacram	ento				2211
SECTION 1 - All Project	ts			,		
Project Background						
print ePPR for baseline	agreement					
Programming Change I	Requested					
4						
Reason for Proposed C	hange					
Revised milestone date NEPA clearance being	needed. However NE	EPA is not required as f	unding is state only.	CEQA is already co		
Information text to remo					0 ii	
Corrected project outpur are "each", not "feet" so			iprove 16 crosswalks	s totaling about 1,68	0 linear feet. The	units for this outpu
Print ePPR for baseline		vised from 1,000 to 10.				
If proposed change will		components, clearly exp	lain 1) reason for the	delay, 2) cost incre	ase related to the	delay, and 3) how
cost increase will be fur	naea					
Other Significant Inform	nation					
SECTION 2 - For SB1 I	Project Only					
Project Amendment Re	quest (Please follow	the individual SB1 prog	gram guidelines for s	pecific criteria)		
print ePPR for baseline	agreement					
A						
Approvals						
I hereby certify that the request.	above information is	s complete and accurate	e and all approvals ha	ave been obtained f	or the processing	ot this amendment
Name (Print	or Type)	Signa	ture	Title	е	Date

### SECTION 3 - All Projects

### Attachments

- 1) Concurrence from Implementing Agency and/or Regional Transportation Planning Agency
- 2) Project Location Map

### EXHIBIT B: Project Report TO PROJECT BASELINE AGREEMENT

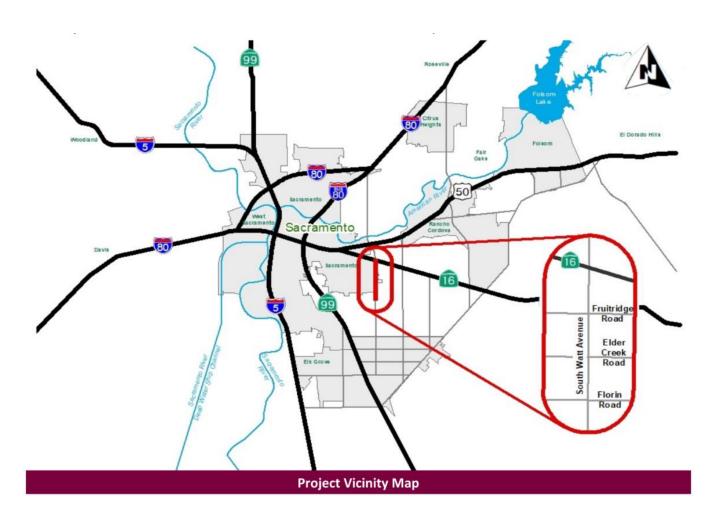
South Watt Avenue Improvement Project - Florin Road to Jackson Road

### **Project Report**

### For Project Approval

	On Route	South Watt Avenue
	Between	Florin Road
	And	Jackson Road (SR-16)
APPROVAL	RECOMME:	NDED:  **Fexchel f. Yee  HEATHER A. YEE, Project Manager
PROJECT AF	PPROVED:	
ST	TEVE WHITE	E. Chief of Engineering and Planning  DATE

### Vicinity Map



This project report has been prepared under the direction of the following registered civil engineer. The registered civil engineer attests to the technical information contained herein and the engineering data upon which recommendations, conclusions, and decisions are based.

4/28/2021

DATE



### **Table of Contents**

ı.	INTRODUCTION	I
2.	RECOMMENDATION	1
3.	BACKGROUND	2
4.	PURPOSE AND NEED	3
5.	CONSIDERATIONS REQUIRING DISCUSSION	4
6.	FUNDING, PROGRAMMING AND ESTIMATE	8
7.	DELIVERY SCHEDULE	10
8.	PROJECT PERSONNEL	11
9.	ATTACHMENTS	11

### 1. INTRODUCTION

Southern Sacramento County is a vibrant region of diverse communities, economic opportunity, and growth potential. With this growth comes a responsibility to ensure that the public infrastructure, including the transportation network that serves residents and business alike, can meet current demand and projected future needs. Transportation projects that address the holistic needs of the corridor- addressing immediate safety issues while planning for future expansion- promote responsible community growth.

South Watt Ave. is a critical transportation corridor for southern Sacramento County, providing freight and commuter access between Sacramento and Elk Grove and serving the rapidly growing communities in the area. The facility provides connections to U.S. 50 as well as key multimodal facilities, including the Sacramento Regional Transit light rail system and area greenways. In order to address key safety concerns while meeting the travel demand needs of the area, Sacramento County proposes to widen a section of South Watt Ave. between Florin Rd. and Jackson Rd. (S.R. 16). This roadway widening project is the **South Watt Ave. Improvement Project - Florin Road to** Jackson Road.

The proposed 3-mile long project will:

- Add 2 through traffic lanes
- Add 6 miles of sidewalks and bike lanes
- Create turn outs for future transit stops
- Improve 5 signalized intersections
- Replace the Morrison Creek Bridge

# This Project Will: Address safety issues Reduce congestion and VMT Increase access to multimodal options Facilitate Regional Growth Expand Transportation Options for Disadvantaged Communities

### 2. RECOMMENDATION

It is recommended that project be approved, as included in this Project Report, and that the project proceed to the design and right of way acquisition phase

### 3. BACKGROUND

Connecting the cities of Sacramento and Elk Grove, South Watt Ave. is a primary north-south corridor and major commuter facility that supports overall travel circulation in southern Sacramento County. The section of Watt Ave. north of Jackson Rd. is one of the region's most heavily traveled routes and has already been widened north and south of the project to provide additional capacity, and there are no parallel corridors in close enough proximity that provide access to the same destinations as South Watt Avenue. Though there are no existing transit facilities within the project corridor, it provides access to the Sacramento Regional Transit light rail system and the Watt/Manlove Light Rail Station north of the project. Sacramento Regional Transit has plans to expand bus service to the south along South Watt Ave. and this project will provide bus turnouts and infrastructure to accommodate this.

This section of South Watt Ave. has been designated as a Surface Transportation Assistance Act of 1982 (STAA) truck route; recent traffic counts have indicated that between 9 and 10 percent of all vehicles traveling through the project area are trucks. South Watt Ave. provides access to several industrial and commercial facilities in the Florin-Perkins area, including the Florin/Fruitridge Industrial Park adjacent to the corridor and the Packard Bell and Depot Park facilities to the west; trucks traveling to and from these facilities use South Watt Ave. to access the regional freight highway network that includes U.S. 50, State Route 99, and I-5, and I-80. With the region experiencing substantial economic growth,

freight traffic will continue to rely on South Watt Ave. to sustain its economic vitality.

### Project Relationship to the South Watt Ave. Corridor

The proposed project is the next critical step of improvements proposed for the South Watt Ave. corridor between Florin Rd. and Jackson Rd., increasing the capacity of the road way from a two-lane facility to a four-lane facility with bicycle, pedestrian, and transit accommodations. The ultimate configuration of the corridor will incorporate additional capacity improvements, widening the four-lane facility to a six-lane road way with similar multimodal accommodations.



North of the project, South Watt Ave. is a five to six-lane facility; because it provides connection to U.S. 50 and other regional corridors, commuters and freight traffic using South Watt Ave. within the project area face bottleneck conditions due to the limitation of the two-lane roadway. Construction of the project will facilitate movement within the larger north-south corridor.

### 4. PURPOSE AND NEED

### **Purpose:**

The purpose of the South Watt Ave. Improvement Project is to:



- Reduce congested Vehicle Miles Traveled (VMT) and reduce congestion
- Provide long term economic benefit
- Provide additional mode choices
- Improve safety for all road users



- Support planned infill
- Secure right of way for the long-term needs of regional traffic
- Protect water quality with modern storm water management practices

The corridor currently lacks complete bicycle and pedestrian facilities and has a high number of accidents (99 accidents with 3 fatalities between 1/2014 and 12/2018) triggering the need for additional transportation facilities. Consistent with the 2020 MTP this segment of South Watt will eventually need to be widened to 6-lanes. The presented project proposes to acquire the ultimate right of way needs for a 6-lane facility but only construct 4-lanes. This will allow for construction of permanent pedestrian, cyclists, transit, and stormwater facilities in their ultimate locations, preventing removal and reconstruction of this infrastructure when the road is ultimately widened to 6 lanes.

This project is identified as a Programmed Roadway Capacity need in SACOG's 2020 Metropolitan Transportation Plan/Sustainable Communities Strategy (MTP/SCS) to address current and future capacity needs and to enhance mobility for all modes of travel in the South Sacramento area.

### **Need:**

The South Watt Avenue Improvement project is needed to provide safe infrastructure along this corridor such as:

Sidewalk construction

Class II bike lanes

- Transit accommodations including bus stops
- Intersection and railroad crossing upgrades
- Traffic signal optimization

- Raised landscaped medians
- ADA Improvements
- Center left turn lanes

Many additional features will enhance safety, improve traffic operations, reduce travel time, and increase mobility for more modes of transportation.



### 5. CONSIDERATIONS REQUIRING DISCUSSION

The two primary risks for delivering this project on time are Right of Way acquisition and Environmental Permitting.

### A. Hazardous Materials Issues

Elevated concentrations of lead (from use of leaded gasoline) and other metals are sometimes associated with older roadways. Sampling for aerially-deposited lead (ADL) in unpaved areas along the existing roadways where soil will be disturbed as part of the proposed project improvement areas is recommended.

Yellow traffic markings (thermoplastic and paint) were observed on South Watt Avenue. These yellow traffic markings may potentially contain hazardous levels of lead chromate. Yellow traffic markings removed separately from the adjacent pavement should be removed and sampled for lead chromate prior to construction, consistent with Caltrans' Standard Special Provisions.

Although not anticipated, should impacted soil (as evidenced by staining and/or odors) be encountered during construction activities, it is recommended that the Caltrans Unknown Hazard Procedures be implemented during construction activities. The resident engineer overseeing construction should have available field monitoring equipment (e.g., photoionization detector [PID]) to facilitate timely detection of potentially hazardous conditions in the field.

### B. Right-of-Way Issues

Right of way acquisition will be required for the project as well as temporary construction easements.

The right of way phase is being conducted by the County and is well underway. With an existing right of way corridor width of 110 feet, most acquisitions will be minor sliver takes and Temporary Construction Easements (TCE). There are only 9 minor acquisitions and several TCE's associated with the project. No relocation assistance will be required. Given this, the schedule for right of way is adequate and will meet the LPP approval deadlines.

### C. Environmental Compliance

The construction of South Watt Avenue, including the limits from Florin to Jackson Road is included in the approved FSEIR document for the North Vineyard Station Specific Plan Roadway Improvements. The County adopted the FEIR for the North Vineyard Station Specific Plan in August 1998 and a FSEIR for the North Vineyard Station Specific Plan Roadway Improvements in December 2007. The proposed project is consistent with the approved FSEIR. The Notice of Determination for the two adopted environmental documents are included in this Project Report as Attachments C and D. The complete environmental documents can be viewed at: <a href="https://sacdot.saccounty.net/Pages/South-Watt-Avenue-Improvement-Project.aspx">https://sacdot.saccounty.net/Pages/South-Watt-Avenue-Improvement-Project.aspx</a>

The FSEIR discusses the overall South Watt project's potential to impact the human, physical and biological environment. Specifically, the FEIR and FSEIR analyzed land use, public services, public facilities financing, noise, biological resources, population and housing, utilities and service systems, transportation/traffic, agricultural impacts, growth inducing impacts, hydrology and water quality, cultural resources, hazards and hazardous materials, and air quality. All potential impacts under CEQA associated with the overall project are addressed and avoidance, minimization and /or mitigation measures as discussed in the FEIR and FSEIR. If the scope of work or project limits, change prior to completion of the preliminary engineering (PA&ED phase), during the final design (PS&E phase), and/or during the construction phase, an Environmental Re-Evaluation will be required to confirm the FEIR and FSEIR

environmental documentation for CEQA remain appropriate and complete.

The County has reduced risk associated with environmental compliance by completing the work with County staff supported by the consultant design team. Environmental permitting will be minimal for this project. The highest risk permit and coordination will be with the Central Valley Flood Control Board (CVFCB) for the Morrison Creek Bridge Replacement. The CVFCB permit process typically takes 6-12 months, well within the project schedule. This risk is being mitigated with early and persistent coordination with this project stakeholder.

### D. Railroad Coordination

While this proposed project will widen Watt Ave. to 4-lanes, the improved at grade crossing will accommodate a future ultimate roadway widening to 6-lanes. Accommodating the ultimate roadway width eliminates the need for extensive future railroad coordination.

### E. Life-Cycle Cost Analysis

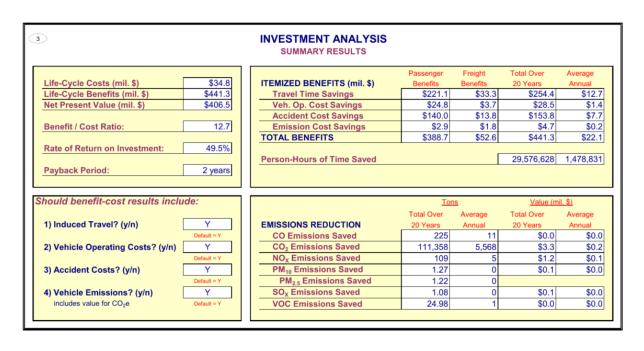
As demonstrated in the Cost Benefit Analysis (included as Attachment B), the South Wat Ave. Improvement Project will:

- Provide the region with overall Benefit/ Cost ratio of 9.6
- Annual average of over 1.4 million Person-Hours of time saved
- Improve safety by bringing the accident rate below the state's average for similar facilities
- Improve annual Air Quality by eliminating and estimated 5,585 tons of Co2 per year
- Increase trips by non-motorized forms of transportation (bicycle, pedestrian, and transit)

The California Life-Cycle Benefit/ Cost Analysis Model (Cal-B/C Sketch) version 7.2, dated February 2020 was utilized to determine the projects Benefit/ Cost ratio.

South Watt Ave. Improvement Project				
Project Evaluation Metric	Benefit/Cost			
Life-Cycle Costs (mil. \$)	\$ 34.8 M			
Life-Cycle Benefits (mil. \$)	\$ 334.5 M			
Net Present Value (mil. \$)	\$ 299.6 M			
Benefit/Cost Ratio	9.6			
Rate of Return on Investment	37.4 %			
Payback Period	3 years			

	South Watt In	nprovement Pro	oject (mil. \$)		
Merit Criteria	Benefit Categories	Passenger	Freight	Total Over	Average
Merit Criteria	belletit Categories	Benefits	Benefits	20 Years	Annual
	Travel Time Savings	\$ 222.1	\$ 33.3	\$ 254.4	\$ 12.7
Economic	Vehicle Operating Cost Savings	\$ 24.8	\$ 3.7	\$ 28.5	\$ 1.4
Safety	Accident Cost Savings	\$ 42.8	\$ 4.2	\$ 47.0	\$ 2.3
Community and Environmental	Emission Cost Savings	\$ 2.9	\$ 1.8	\$ 4.7	\$ 0.2
	TOTAL BENEFITS	\$ 291.5	\$ 43.0	\$ 334.5	\$ 16.7



### 6. FUNDING, PROGRAMMING AND ESTIMATE

### Funding/ Programming

The programmed funding for the project include: \$13,277,000 in LPP funds, \$9,000,000 in STIP (State) funds, and \$12,758,000 in Local Funds (sales tax measure and development impact fees).

Programming of funds is as proposed in the following Project Programming Request (PPR) tables.

		Exist	ing Total P	roject Cos	t (\$1,000s)				
Component	Prior	21-22	22-23	23-24	24-25	25-26	26-27+	Total	Implementing Agency
E&P (PA&ED)	2,290							2,290	Sacramento County
PS&E	1,989							1,989	Sacramento County
R/W SUP (CT)		ĺ	ĺ						Sacramento County
CON SUP (CT)									Sacramento County
R/W		400						400	Sacramento County
CON			30,356					30,356	Sacramento County
TOTAL	4,279	400	30,356					35,035	
		Propo	sed Total	Project Cos	st (\$1,000s)	)			Notes
E&P (PA&ED)	2,290							2,290	
PS&E	1,989							1,989	
R/W SUP (CT)									
CON SUP (CT)		j							
R/W		400						400	
CON			30,356					30,356	
TOTAL	4,279	400	30,356					35,035	
			Existing Fu			0.5.00	00.07		20.10.400.100
Component	Prior	21-22	22-23	23-24	24-25	25-26	26-27+	Total	Funding Agency
E&P (PA&ED)	2,290							2,290	
PS&E	100							100	
R/W SUP (CT)		İ							
CON SUP (CT)									
R/W									
CON			4,640					4,640	
TOTAL	2,390		4,640					7,030	
		F	Proposed F	unding (\$1	,000s)				Notes
E&P (PA&ED)	2,290							2,290	
PS&E	100							100	
R/W SUP (CT)									
CON SUP (CT)									
R/W									
CON			4,640					4,640	
TOTAL	2.390		4,640					7,030	

Fund #2:	Local Fund	ls - Develo	per Fees (C	committed)					Program Code
			Existing Fu						20.10.400.100
Component	Prior	21-22	22-23	23-24	24-25	25-26	26-27+	Total	Funding Agency
E&P (PA&ED)									
PS&E	1,889							1,889	
R/W SUP (CT)									
CON SUP (CT)									
R/W		400						400	
CON			3,439					3,439	
TOTAL	1,889	400	3,439					5,728	
			Proposed F	unding (\$1	,000s)				Notes
E&P (PA&ED)									
PS&E	1,889							1,889	
R/W SUP (CT)									
CON SUP (CT)									
R/W		400						400	
CON			3,439					3,439	
TOTAL	1,889	400	3,439					5,728	
Fund #3:	RIP - State	Cash (Co	mmitted)						Program Code
			Existing Fu	ınding (\$1,	000s)				20.30.600.620
Component	Prior	21-22	22-23	23-24	24-25	25-26	26-27+	Total	Funding Agency
E&P (PA&ED)									Sacramento Area Council of Government
PS&E									
R/W SUP (CT)									
CON SUP (CT)									
R/W									
CON			9,000					9,000	
TOTAL			9,000					9,000	
			Proposed F	unding (\$1	,000s)				Notes
E&P (PA&ED)									
PS&E									
R/W SUP (CT)									
CON SUP (CT)									
R/W									
CON			9,000					9,000	
TOTAL			9,000					9,000	
Fund #4:	State SB1	LPP - Loca	al Partnersh	nin Program	n - Compet	itive progra	ım (Committ	ed)	Program Code
Tulia II-1.	Otato OD I	EI I EOO	Existing F			nive progre	iii (00iiiiiii	00)	20.30.210.210
Component	Prior	21-22	22-23	23-24	24-25	25-26	26-27+	Total	Funding Agency
E&P (PA&ED)	11101		22 23	2021	2120	1020	20 21	rotai	T amang rigano,
PS&E					<del>                                     </del>				1
R/W SUP (CT)									1
CON SUP (CT)					<del>                                     </del>				1
R/W					-	-			-
CON			13,277		<del>                                     </del>			13,277	7
TOTAL			13,277		<del>                                     </del>			13,277	-
TOTAL			Proposed F	Lundina (\$	1 000s)			10,211	Notes
			Порозоці	unung (¢	1,0003)				Notes
F&P (PA&FD)									
E&P (PA&ED)									
PS&E									
PS&E R/W SUP (CT)									
PS&E R/W SUP (CT) CON SUP (CT)									
PS&E R/W SUP (CT) CON SUP (CT) R/W			40.077					49.077	7
PS&E R/W SUP (CT) CON SUP (CT)			13,277 13,277					13,277	

### **Estimate**

The total project cost estimate broken down by phase and escalated to the year of phase use dollars is provided in the following table below. The source of these funds are identified in the e-PPR/ Funding section.

Project Phase	Co	st per Phase
Project Approval and Environmental	\$	2,290,000
Plans, Specs, Estimate	\$	1,989,000
Right of Way	\$	400,000
Construction	\$	30,356,000
Total Project Cost	\$	35,035,000

### 7. DELIVERY SCHEDULE

The following project milestone schedule is proposed for programming purposes:

Project Milestone			Existing	Proposed
Project Study Report Approved				
Begin Environmental (PA&ED) Phase				12/15/2006
Circulate Draft Environmental Document	Document Type	EIR		06/11/2007
Draft Project Report				04/28/2021
End Environmental Phase (PA&ED Mile	estone)			12/05/2007
Begin Design (PS&E) Phase				06/01/2021
End Design Phase (Ready to List for Ad	dvertisement Milest	one)		01/03/2023
Begin Right of Way Phase				06/01/2021
End Right of Way Phase (Right of Way	Certification Milest	one)		12/05/2022
Begin Construction Phase (Contract Av	vard Milestone)			04/01/2023
End Construction Phase (Construction	Contract Acceptant	ce Milestone)		01/06/2025
Begin Closeout Phase				04/01/2025
End Closeout Phase (Closeout Report)				10/01/2025

### 8. PROJECT PERSONNEL

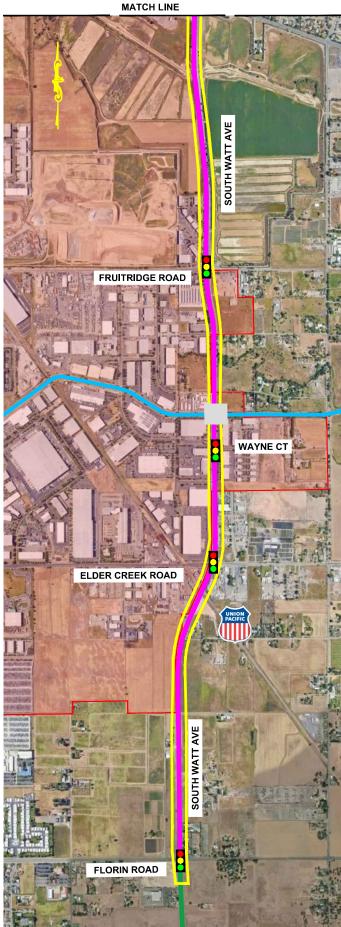
This project will be completed by the County of Sacramento, Department of Transportation, Capital Improvement Section. The current project manager is Heather Yee, <a href="mailto:yeeh@saccounty.net">yeeh@saccounty.net</a>, Phone: 916-874-9182

The County has contracted with a consultant team to assist with the delivery of the project. The prime consultant is Dewberry | Drake Haglan.

### 9. ATTACHMENTS

- A. Project Scope
- B. Life Cycle Analysis, Version 7.2
- C. Notice of Determination North Vineyard Station Specific Plan (93-SFB-0238) Complete Environmental Document can be viewed at: <a href="https://sacdot.saccounty.net/Pages/South-Watt-Avenue-Improvement-Project.aspx">https://sacdot.saccounty.net/Pages/South-Watt-Avenue-Improvement-Project.aspx</a>
- D. Notice of Determination North Vineyard Station Specific Plan Roadway Improvements (06-PWE-0194)
   Complete Environmental Document can be viewed at: <a href="https://sacdot.saccounty.net/Pages/South-Watt-Avenue-Improvement-Project.aspx">https://sacdot.saccounty.net/Pages/South-Watt-Avenue-Improvement-Project.aspx</a>

Attachment A



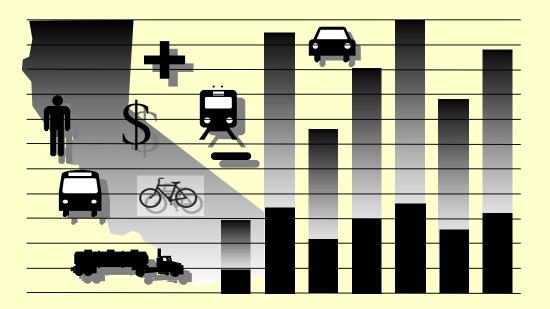


MATCH LINE





# California Life-Cycle Benefit/Cost Analysis Model (Cal-B/C Sketch) Version 7.2



Office of Transportation Economics Division of Transportation Planning

February 2020

For questions and comments, please contact:

	PROJECT:	South Watt A	venue Improvement Pr	roject - Florin R	d. to Jackson Rd.
Ī	(1A)	PROJ	ECT DATA		1C
	Type of Project Select pro	ject type from list	General Highway		Actual 3-Year Accidents (Total Accidents (Total Accidents)
	Length of	n (enter 1 for So. Cal., 2 for Construction Period wo-Way Data	No. Cal., or 3 for rural)  2 years 2 enter 1 or 2	2	Fatal Accidents ( Injury Accidents Property Damage
	Length of Peak	Period(s) (up to 24 h	Current		Statewide Basic Av

District:

1B HIGH	WAY DESIGN AND TRA	AFFIC DATA	4
Highway Design		No Build	Build
Roadway Type (F	wy, Exp, Conv Hwy)	С	С
Number of Gene		2	4
Number of HOV/	HOT Lanes	0	0
HOV Restriction	(2 or 3)	·	~~~~~
Exclusive ROW f		N	
Highway Free-Flo	ow Speed	28	36
Ramp Design Sp	eed (if aux. lane/off-ramp proj		35
Length (in miles)	Highway Segment Impacted Length	3.0 3.0	3.0 3.0
	Impacted Length	3.0	3.0
Average Daily Traffic			
	Current	24,800 No Build	Build
	Base (Year 1)	26,114	26,114
	Forecast (Year 2040)	38,600	38,600
Average Hourly HOV/			0
Percent of Induc	ed Trips in HOV (if HOT or 2-to	o-3 conv.)	100%
Percent Traffic in Wea		1	0.0%
Percent Trucks (include		9%	9%
Truck Speed	Trvo, ii applicabio)	28	070
O B 1/-/		Peak	Non-Peak
On-Ramp Volume			
	ume (if aux. lane/on-ramp pro		0
Metering Strateg	y (1, 2, 3, or D, if on-ramp proj	.)	
Queue Formation (if q	ueuing or grade crossing project)	Year 1	Year 20
Arrival Rate (in v	ehicles per hour)	0	0
Departure Rate (	in vehicles per hour)	0	0
Pavement Condition	(if pavement project)	No Build	Build
IRI (inches/mile)		6	6
irti (iriorios/filile)	Forecast (Year 20)	8	3
A	(41/01		
Average Vehicle Occu		No Build	Build
General Traffic	Non-Peak	1.30	1.30
High Occupancy	Peak	1.15	1.15
High Occupancy	Vehicle (if HOV/HOT lanes)	2.15	2.15

Actual 3-Year Accident Data (from Table B)		
	Count (No.)	Rate
Total Accidents (Tot)	99	1.24
Fatal Accidents (Fat)	3	0.037
Injury Accidents (Inj)	96	1.20
Property Damage Only (PDO) Accidents	0	0.00
Statewide Basic Average Accident Rate	No Build	Build
Rate Group		
Accident Rate (per million vehicle-miles)	1.47	1.10
Percent Fatal Accidents (Pct Fat)	0.083%	0.033%
		0.740%

EA: PPNO:

nnual Person-Ti	rips	No Build	Build
	Base (Year 1)		
	Forecast (Year 20)		}
	ring Peak Period	25%	
ercent New Trip	s from Parallel Hig	hway	100%
nnual Vehicle-M	liles	No Build	Build
	Base (Year 1)		1
	Forecast (Year 20)		1
verage Vehicles	Train (if rail project)	1	:
verage Transit 1	Travel Time	No Build	Build
In-Vehicle	Non-Peak (in minu	ites)	0.0
	Peak (in minutes)	<u> </u>	0.0
Out-of-Vehicle			0.0
	Peak (in minutes)	0.0	0.0
ighway Grade C	crossina	Current Year 1	Year 20
Annual Number		0	
	n Time (in min.)	0.0	
	(		
		No Posta	Build
ransit Agency C		No Build	
Annual Capital I		(	\$0

Model should be run for both roads for intersection or bypass highway projects, and may be run twice for connectors. Press button below to prepare model to enter data for second road. After data are entered, results reflect total project benefits.

Prepare Model for Second Road

Enter all project costs (in today's dollars) in columns 1 to 7. Costs during construction should be entered in the first eight rows. Project costs (including maintenance and operating costs) should be net of costs without project.

Construction P 1	Project Support	(2) DIRECT INITIAL COSTS R/W \$400	Construction	(4) STS SUBSEQUE Maint J Op.  \$10. \$10. \$10. \$10. \$10. \$10. \$10. \$1	\$20 \$20 \$20 \$20 \$20		Transit Agency Cost Savings	TOTAL COST Constant Dollars  \$19.857,000 \$15,178,000 0 0 0 0 0 0 0 \$30,000 \$30,000 \$30,000	Present Value \$19,857.00 \$14,594,2  \$27,73 \$26,67 \$25,64
Construction P 1	Project Support Period	R/W	Construction \$15,178	SUBSEQUE  Maint./ Op.  \$10. \$10. \$10. \$10. \$10. \$10.	\$20 \$20 \$20 \$20 \$20		Agency Cost	Constant Dollars  \$19,857,000 \$15,178,000 0 0 0 0 0 0 0 0 0 0 0 0 0 0 0 0 0	Present Value \$19,857.00 \$14,594.2 \$27,73 \$26,67 \$25,64
Construction P 1	Project Support Period	R/W	Construction \$15,178	\$10. \$10. \$10. \$10.	\$20 \$20 \$20 \$20 \$20		Cost	Constant Dollars  \$19,857,000 \$15,178,000 0 0 0 0 0 0 0 0 0 0 0 0 0 0 0 0 0	Present Value \$19,857.00 \$14,594.2 \$27,73 \$26,67 \$25,64
Construction P 1	Support Period		\$15,178	Op. \$10. \$10. \$10. \$10. \$10. \$10. \$10. \$10	\$20 \$20 \$20 \$20 \$20		Cost	Constant Dollars  \$19,857,000 \$15,178,000 0 0 0 0 0 0 0 0 0 0 0 530,000 \$30,000 \$30,000	Present Value \$19,857,00 \$14,594,2 \$24,77 \$26,61 \$25,64
Construction P 1	Support Period		\$15,178	\$10. \$10. \$10. \$10.	\$20 \$20 \$20 \$20 \$20		Savings	\$19,857,000 \$15,178,000 0 0 0 0 0 0 0 0 0 0 0 0 0 0 0 0 0	\$19,857,0 \$14,594,2 \$14,594,2 \$27,7 \$26,6 \$25,6
1 2 2 3 4 4 5 5 8 8 roject Open 1 2 2 3 3 4 4 4 5 5 6 6 7 7 7 7 8 8 6 7 7 7 7 8 8 7 9 9 9 9 11 11 11 11 11 11 11 11 11 11 1		\$400		\$10. \$10. \$10. \$10.	\$20 \$20 \$20			\$15,178,000 0 0 0 0 0 0 0 0 0 0 0 0 0 0 0 0 0	\$14,594,2 \$27,7: \$26,6 \$25,6
1 2 2 3 4 4 5 5 8 8 roject Open 1 2 2 3 3 4 4 4 5 5 6 6 7 7 7 7 8 8 6 7 7 7 7 8 8 7 9 9 9 9 11 11 11 11 11 11 11 11 11 11 1		\$400		\$10 \$10 \$10	\$20 \$20 \$20			\$15,178,000 0 0 0 0 0 0 0 0 0 0 0 0 0 0 0 0 0	\$14,594, \$27,7 \$26,6 \$25,6
2 3 4 5 5 6 6 7 7 8 8 9 9 9 111 112				\$10 \$10 \$10	\$20 \$20 \$20			\$15,178,000 0 0 0 0 0 0 0 0 0 0 0 0 0 0 0 0 0	\$14,594, \$27,7 \$26,6 \$25,6
3 4 5 5 6 6 7 7 8 8 9 9 10 10 11 11 12				\$10 \$10 \$10	\$20 \$20 \$20			0 0 0 0 0 0 0 0 0 0 0 0 0 0 0 0 0 0 0	\$27,7 \$26,6 \$25,6
4				\$10 \$10 \$10	\$20 \$20 \$20			0 0 0 0 0 530,000 \$30,000 \$30,000	\$26,6 \$25,6
5 6 7 8 8 Project Open 1 2 2 3 4 4 5 5 6 6 7 8 9 9 11 1 1 1 1 1 1 1 1 1 2				\$10 \$10 \$10	\$20 \$20 \$20			0 0 0 0 \$30,000 \$30,000 \$30,000	\$26,6 \$25,6
6 7				\$10 \$10 \$10	\$20 \$20 \$20			\$30,000 \$30,000 \$30,000	\$26,6 \$25,6
7. 8 roject Open 1 2 3 4 5 6 7 8 9 10 11 11 12				\$10 \$10 \$10	\$20 \$20 \$20			\$30,000 \$30,000 \$30,000	\$26,6 \$25,6
8 /roject Open 1				\$10 \$10 \$10	\$20 \$20 \$20			\$30,000 \$30,000 \$30,000	\$26,6 \$25,6
7 oject Open 1				\$10 \$10 \$10	\$20 \$20 \$20			\$30,000 \$30,000 \$30,000	\$26,6 \$25,6
1 2 3 3 4 5 5 6 6 7 7 8 8 9 9 10 11 11 12				\$10 \$10 \$10	\$20 \$20 \$20			\$30,000 \$30,000	\$26, \$25,
2 3 4 5 6 7 8 9 10 11				\$10 \$10 \$10	\$20 \$20 \$20			\$30,000 \$30,000	\$26,6 \$25,6
3 4 5 6 7 8 9 10 11				\$10 \$10	\$20 \$20			\$30,000	\$25,6
4 5 6 7 8 9 10 11				\$10	\$20		~~~~~		
5 6 7 8 9 10 11									\$24,6
6 7 8 9 10 11					\$20			\$30,000 \$30,000	\$23,
7 8 9 10 11 12				\$10					\$22,
8 9 10 11 12				\$10	\$20 \$20	ļ		\$30,000 \$30,000	\$21,
9 10 11 12				\$10 \$10	\$20			\$30,000	\$21,
10 11 12				\$10					\$20,
11 12					\$20			\$30,000	
12				\$10 \$10	\$20 \$20			\$30,000	\$19,4 \$18,7
				\$10 \$10	\$20 \$20			\$30,000 \$30,000	\$18,0
				\$10 \$10					
13					\$20	ļ		\$30,000	\$17,3
14				\$10	\$20	ļ		\$30,000	\$16,6
15				\$10	\$20	ļ		\$30,000	\$16,0
16				\$10	\$20			\$30,000	\$15,4
17				\$10	\$20	<b></b>		\$30,000	\$14,8
18				\$10	\$20			\$30,000	\$14,2
19				\$10	\$20			\$30,000 \$30,000	\$13,6 \$13.1
20 Total				\$10	\$20				

Present Value = <u>Future Value (in Constant Dollars)</u> (1 + Real Discount Rate) ^ Year District:

PROJECT: South Watt Avenue Improvement Project - Florin Rd. to Jackson Rd.

3

EA: PPNO:

3

### **INVESTMENT ANALYSIS**

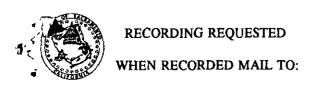
**SUMMARY RESULTS** 

Life-Cycle Costs (mil. \$)	\$34.8
Life-Cycle Benefits (mil. \$)	\$441.3
Net Present Value (mil. \$)	\$406.5
Benefit / Cost Ratio:	12.7
Rate of Return on Investment:	49.5%
Payback Period:	2 years

	Passenger	Freight	Total Over	Average
ITEMIZED BENEFITS (mil. \$)	Benefits	Benefits	20 Years	Annual
Travel Time Savings	\$221.1	\$33.3	\$254.4	\$12.7
Veh. Op. Cost Savings	\$24.8	\$3.7	\$28.5	\$1.4
Accident Cost Savings	\$140.0	\$13.8	\$153.8	\$7.7
<b>Emission Cost Savings</b>	\$2.9	\$1.8	\$4.7	\$0.2
TOTAL BENEFITS	\$388.7	\$52.6	\$441.3	\$22.1
Person-Hours of Time Saved	29,576,628	1,478,831		

Should benefit-cost results inclu	ıde:
1) Induced Travel? (y/n)	Υ
	Default = Y
2) Vehicle Operating Costs? (y/n)	Υ
	Default = Y
3) Accident Costs? (y/n)	Υ
	Default = Y
4) Vehicle Emissions? (y/n)	Υ
includes value for CO₂e	Default = Y

	<u>Tor</u>	<u>ns</u>	Value (mil. \$)	
	Total Over	Average	Total Over	Average
EMISSIONS REDUCTION	20 Years	Annual	20 Years	Annual
CO Emissions Saved	225	11	\$0.0	\$0.0
CO <sub>2</sub> Emissions Saved	111,358	5,568	\$3.3	\$0.2
NO <sub>X</sub> Emissions Saved	109	5	\$1.2	\$0.1
PM <sub>10</sub> Emissions Saved	1.27	0	\$0.1	\$0.0
PM <sub>2.5</sub> Emissions Saved	1.22	0		
SO <sub>X</sub> Emissions Saved	1.08	0	\$0.1	\$0.0
VOC Emissions Saved	24.98	1	\$0.0	\$0.0



County of Sacramento, Department of Environmental Review and Assessment 827 Seventh Street, Room 220 Sacramento, CA 95814

CONTACT PERSON: Dennis E. Yeast

TELEPHONE: (916) 874-7914

### **ENDORSED:**

AUG 2 4 1998

JOHN DARK, CLERK-RECORDER

By Q, Deputy

SPACE ABOVE THIS LINE RESERVED FOR RECORDER'S USE

### NOTICE OF DETERMINATION

SUBJECT: FILING OF NOTICE OF DETERMINATION IN COMPLIANCE WITH SECTION 21108 OR 21152 OF THE PUBLIC RESOURCES CODE

PROJECT TITLE: NORTH VINEYARD STATION SPECIFIC PLAN CONTROL NUMBER(S): 93-SFB-0238 STATE CLEARINGHOUSE NUMBER (IF SUBMITTED): 96032057
PROJECT LOCATION: The subject property consists of 1,594.5± acres located within the Vineyard Community Planning Area. The proposed project is bounded by Florin Road to the north, Gerber Road to the south, the northerly extension of Vineyard Road on the east, and generally by Elder Creek on the west.
ASSESSOR'S PARCEL NUMBER(S): Various
DESCRIPTION OF PROJECT: (See attachment)
This is to advise that the County of Sacramento (XLead Agency Responsible Agency) has approved above described project on August 12, 1998 and has made the following determination concerning the above described project:
1. The project [_Xwillwill not] have a significant effect on the environment.
2. XAn Environmental Impact Report was prepared for this project pursuant to the provisions of CEQ
A Negative Declaration was prepared for this project pursuant to the provisions of CEQA.
3. Mitigation measures [_were _were not] made a condition of the approval of the project.
4. A mitigation monitoring and reporting program [_Xwaswas not] adopted.
5. A statement of Overriding Considerations [waswas not] adopted for this project.
6. Findings [werewere not] made pursuant to the provisions of CEQA.
7. California State Department of Fish and Game Fees (AB 3158)
<ul> <li>a. [] The project has been found to be de minimis thus not subject to the provisions of AB 315</li> <li>b. M The project is not de minimis and is, therefore, subject to the following fees: <ul> <li>[] \$1,250 for review of a Negative Declaration</li> <li>[] \$ 850 for review of an Environmental Impact Report</li> <li>[] \$ 25 for County Fish and Game program processing fees.</li> </ul> </li> </ul>
This is to certify that the environmental document and record of project approval is available to the Gene Public at: 827 Seventh Street, Room 220, Sacramento, CA, 95814.

ENVIRONMENTAL COORDINATOR OF SACRAMENTO COUNTY STATE OF CALIFORNIA

Foler L. De Morales

For Dennis E. Yeast

Environmental Coordinator

Copy To: State of California
Office of Planning and Research
1400 Tenth Street, Room 121
Sacramento, CA 95814

X County of Sacramento
County Clerk
600 8th Street, Room 101
Sacramento, CA 95814

### ATTACHMENT

North Vineyard Station Specific Plan (Control Number: 93-SFB-0238)

The proposed project consists of the following:

- 1. A General Plan Amendment to change the land use designation of 1,594.5 $\pm$  acres from Urban Development Area to Low Density Residential, Medium Density Residential, Commercial and Office, and Recreation.
- 2. A General Plan Amendment to change the Transportation Diagram to designate Waterman Road between Florin Road and Gerber Road as an "Arterial" roadway.



COUNTY OF SACRAMENTO **DEPARTMENT OF ENVIRONMENTAL** REVIEW AND ASSESSMENT 827 SEVENTH STREET, ROOM 220 SACRAMENTO, CA 95814

CONTACT PERSON: JOYCE HORIZUMI TELEPHONE: (916) 874-7914

### ENDORSED:

DEC 1 4 2007

CRAIG A. KRAMIN CLERK-RECORDER

### SPACE ABOVE RESERVED FOR RECORDER'S USE

### NOTICE OF DETERMINATION

### SUBJECT:

Filing of Notice of Determination in compliance with SECTION 21108 or 21152 of the Public Resources Code

NORTH VINEYARD STATION SPECIFIC PLAN ROADWAY IMPROVEMENTS

CONTROL NUMBER:

06-PWE-0194

### STATE CLEARINGHOUSE NUMBER (IF SUBMITTED):

2006112105

### PROJECT LOCATION:

The proposed project is located in the southern central section of Sacramento County and roughly bounded by Jackson Road to the north, Excelsior Road to the east, Calvine Road to the south and Elk Grove-Florin Road/South Watt Avenue to the west. The City of Sacramento borders and in some areas encompasses South Watt Avenue and the City of Elk Grove borders Calvine Road. The project roadways that extend east to west include Jackson Road, Elder Creek Road, Florin Road, Gerber Road and Calvine Road. Elk Grove-Florin Road/South Watt Avenue, Bradshaw Road, Vineyard Road and Excelsior Road extend north to south.

### APN:

N/A

### DESCRIPTION OF PROJECT:

The roadway improvements are a result of the traffic mitigation measures identified in the previously approved North Vineyard Station Specific Plan (NVSSP) Environmental Impact Report (EIR) and additional traffic analysis based on the proposed phasing of project development conducted since the approval of the EIR. These measures are in addition to the standard conditions applied to individual parcels within the North Vineyard Station Specific Plan area.

A summary of the roadway configuration at project completion is provided for each of the project roadways with the phasing of each improvement specified below. Construction timing of the project improvements is organized into recorded lot triggers, and frontage improvements are organized by geographic triggers. These recorded lot triggers are set at intervals that are determined by the number of recorded residential building lots. Improvements at each trigger are to commence construction prior to the recordation of that particular trigger. For example, improvements under trigger 901 would need to commence construction prior to the recordation of the 901<sup>st</sup> residential building lot. Frontage roadway improvements are phased based on geographic conditions, when the first residential lot is constructed in a given section of roadway; frontage improvements along that section of roadway are triggered. The phasing of project improvements may vary from planned phasing if deemed necessary by the Sacramento County Department of Transportation. The following comprise the proposed project roadway improvements.

### **Bradshaw Road**

### Roadway Configuration Upon Completion of Project:

- Six lanes from Calvine Road to Jackson Road
- Curb, gutter, and sidewalk on Bradshaw Road from Calvine Road to Jackson Road
- Box culverts with headwalls on Bradshaw Road at the Gerber Creek Crossing
- Improved bridge/culvert on Bradshaw Road from Tributary Road to Elder Creek Crossing and on Bradshaw Road at Morrison Creek Crossing
- Pedestrian signal and crossing on Bradshaw Road at Gerber Creek
- Traffic signal at Bradshaw Road and '9' Street, '10' Street and '11' Street
  Three through lanes on north and south legs of the intersection of Elder Creek Road at Bradshaw Road
- Upgraded signalized intersection at Bradshaw Road and Jackson Road

### Calvine Road

### Roadway Configuration Upon Completion of Project:

- Six lanes with median from Short Road to Vineyard Road
- Two lanes from Vineyard Road to Excelsior Road
- Shoulders on Calvine Road from Vineyard to Excelsior Road
- Widen the at-grade railroad crossing on Calvine Road at the CCTC Railroad
- Bridge/culvert improvements on Calvine Road at the CCTC railroad
- Bridge/culvert improvements on Calvine Road at the Laguna Creek Crossing west of Bradshaw Road
- Bridge/culvert improvements at Tributary No.1 to Laguna Creek Crossing just west of Excelsior Road

### Elder Creek Road

### Roadway Configuration Upon Completion of Project:

- Shoulders on Elder Creek Road from South Watt Avenue to Excelsior Road
- Two through, two left turns, one right turn lane in the east and west direction (leg improvements) at Elder Creek Road and Bradshaw Road intersection
- Four <u>Two</u> lanes from South Watt Avenue to Excelsior Road

### Elk Grove-Florin Road

### Roadway Configuration Upon Completion of Project:

- Six lanes from Calvine Road to Elder Creek Road
- New bridge on Elk Grove-Florin at the Elder Creek Crossing

### **Excelsior Road**

### Roadway Configuration Upon Completion of Project:

- Two lanes and shoulders on Excelsior Road from Calvine Road to Jackson Road
- Three-way widened intersection at Excelsior Road and Elder Creek Road
- Improved bridge/culvert on Excelsior Road at the tributary to the Elder Creek Crossing between Florin Road and Elder Creek Road
- North and south bound standard six by four intersection at Excelsior Road and Jackson Road with two left turns, one right turn and two through lanes (intersection leg improvements) extending 450 feet from the intersection

### Florin Road

### Roadway Configuration Upon Completion of Project:

- Four lanes with median from Elk Grove-Florin Road/South Watt Avenue to Bradshaw Road
- Four lanes from Bradshaw Road to Vineyard Road
- Three through lanes on north and south legs at the intersection of Florin Road and Elk Grove-Florin Road/South Watt Avenue
- Shoulders on the north side of Florin Road from Elk Grove-Florin Road/South Watt Avenue to Vineyard Road
- Shoulders on Florin Road from Vineyard Road to Excelsior Road
- Widen the at-grade railroad crossing and bridge/culvert on Florin Road at the CCTC Railroad crossing
- Curb, gutter and sidewalks on Florin Road (south side) from Elk Grove-Florin Road/South Watt Avenue to Excelsior Road
- New bridge on Florin Road at the Elder Creek crossing
- Improved bridge/culvert on Florin Road from Tributary No. 1 to Gerber Creek Crossing
- Four-way six by six intersection with three through lanes, two left turn lanes and one right turn lane (intersection leg
  improvements) extending 450 feet at the intersection of Florin Road and Bradshaw Road
- Widened intersection of Florin Road and Vineyard Road including pavement and curb return (public street improvements) for a three-way six by two-plus intersection signal and two through lanes, two left turn lanes and one right turn lane (intersection leg improvements) extending 450 feet at the intersection
- New pavement and curb return (public street improvements) for a four-way intersection with two through lanes, two left turn lanes and one right turn lane (intersection leg improvements) extending 450 feet at the intersection of Florin Road and Excelsior Road
- Three-way six by four intersection with signal at Florin Road and Waterman Road
- Improved intersection and signals at Florin Road and '8' Street
- Improved intersection and signals at Florin Road and '9' Street
- Improved intersection and signals at Florin Road and '12' Street
- Modified signalization at the intersection of Florin Road and the Elk Grove-Florin Road/South Watt Avenue

### Gerber Road

### Roadway Configuration Upon Completion of Project:

- Four lanes with median on Gerber Road from Elk Grove-Florin Road to Vineyard Road
- Curb, gutter and sidewalks on Gerber Road (north side) from Gerber Creek Crossing #3 to Vineyard Road
- Shoulders on Gerber Road from Vineyard Road to Excelsior Road
- Improved bridge/culvert on Gerber Road at the Gerber Creek Crossing No. 1 just east of the Vineyard Road
- Two new box culverts with headwalls on Gerber Road at Gerber Creek Crossing #2 (just east of Bradshaw Road)
- Two new box culverts with headwalls on Gerber Road at Gerber Creek Crossing #3 (just west of Bradshaw Road)
- Four-way four by six intersection with two left turn and one right turn lane for each intersection leg and two though lanes on Gerber Road and three through lanes on Elk Grove-Florin Road in each direction (intersection leg improvements) extending 450 feet from the intersection
- Four by six intersection with two left turn and one right turn lane for each intersection leg and two though lanes on Gerber Road and three through lanes on Bradshaw Road in each direction (intersection leg improvements) extending 450 feet from the intersection
- New intersection at Gerber Road and Vineyard Road with pavement and curb returns (public street improvements) for a fourway four by two-plus intersection with two left turn and one right turn for each intersection leg and two through lanes on Gerber Road and one through lane on Vineyard Road (intersection leg improvements) extending 450 feet from the intersection
- New pavement and curb returns (public street improvements) at the four-way intersection of Gerber Road and Excelsior Road with two left turns, one right turn and two through lanes (intersection leg improvements) extending 450 feet from the intersection
- Three-way four by two intersection with signal at Gerber Road and existing Passallis Lane ('1' Street),
- Three-way four by four intersection with signal at Gerber Road and Waterman Road
- Signal at Gerber Road and '2' Street based on a three-way four by two intersection

### **Jackson Road**

### Roadway Configuration Upon Completion of Project:

- Four lanes with median from South Watt Avenue to Excelsior Road
- Four-way four by six intersection and signal at the intersection of Jackson Road and South Watt Avenue with two left turns and one right turn lanes for each intersection leg, three through lanes on South Watt Avenue and two through lanes on Jackson Road (intersection leg improvements) extending 450 feet from the intersection
- Two left-turns, one right turn lane and two through lanes in the eastbound direction on Jackson Road at Bradshaw Road
- Improved bridge/culvert on Jackson Road at the Morrison Creek Crossing just east of Bradshaw Road

### South Watt Avenue

### Roadway Configuration Upon Completion of Project:

- Six lanes with median from Florin Road to Folsom Boulevard
- Four-way four by six intersection and signal including a turn lane at South Watt Avenue and Elder Creek Road

### Vineyard Road

### Roadway Configuration Upon Completion of Project:

- Two lanes with shoulders from Calvine Road to Gerber Road
- Two lanes, a center two-way turn lane, and curb, gutter, and sidewalks from Gerber Road to Florin Road
- Improved intersection and signals at Vineyard Road and '15' Street

### NAME OF PUBLIC AGENCY APPROVING PROJECT:

Sacramento County

### NAME OF PERSON OR AGENCY CARRYING OUT PROJECT:

Sacramento County, Municipal Services Agency Department of Transportation

This is to advise that the County of Sacramento (Lead Agency) has approved the above described project on December 5, 2007 and has made the following determinations concerning the above described project.

- The project will have a significant effect on the environment.
- A Final Supplemental Environmental Impact Report was certified as adequate and complete on December5, 2007.
- Mitigation measures were made a condition of the approval of the project.
- A mitigation monitoring and reporting program was adopted.
- A statement of Overriding Considerations was adopted for this project. 5.
- Findings were made pursuant to the provisions of CEQA.
- California State Department of Fish and Game Code §711.4

The project has been found to:

- Be subject to the following fees:

  - i. \$2,500 for review of an Environmental Impact Report.
    ii. \$23 for County Fish and Game program processing fees.

Joyce Horizumi **ENVIRONMENTAL COORDINATOR OF** SACRAMENTO COUNTY, STATE OF CALIFORNIA

Conv To:

County of Sacramento County Clerk, 600 8th Street, Room 101 Sacramento, CA	95814
State of California OPR, 1400 Tenth Street, Room121 Sacramento, CA 95814	00017