


California Transportation Commission

2020 STATE TRANSPORTATION IMPROVEMENT PROGRAM

Hearing Briefing Book






2020 STIP HEARING BRIEFING BOOKCalifornia Transportation Commission

This briefing book is a compilation of all the 2020 Regional Transportation Improvement Programs (RTIPs) and the 2020 Interregional Transportation Improvement Program (ITIP), presented in a single format. The individual RTIPs and the ITIP were transmitted to the Commission in a wide variety of formats. The presentation here represents CTC staff's understanding and interpretation of those transmittals and is subject to correction and revision. The briefing book contains:

- Statewide Summary: this one-page summary includes, for each region and the interregional program, the total of highway and road projects, and rail and transit projects, proposed for the 2020 STIP. It also includes a comparison for each region and the interregional program of the new programming proposed against the 2020 fund estimate capacity. The summary table also provides a comparison of total cumulative programming by year with the cumulative year-by-year fund estimate capacity.
- **Individual RTIP/ITIP Listings**: this is a summary of each RTIP and ITIP. Each summary includes:
 - STIP projects programmed at the time the Fund Estimate was adopted (August 2019).
 These are projects remaining from the 2018 STIP that were assumed to be carried forward.
 - Highway Project Proposals. This listing includes highway and road projects as well as bicycle and pedestrian projects. The listing also includes changes to prior programming and proposed project deletions.
 - Rail and Transit Project Proposals. This listing includes projects that were eligible for PTA funding in prior years, including changes to prior programming and proposed project deletions. These projects must now be eligible for State Highway Account or Federal funds.
 - o Total Proposed Programming. This is the sum of the amounts proposed for highways, rail, and transit projects.
 - o Notes. This identifies the date of the RTIP/ITIP document on which the summary is based, together with various notes, comments, questions, or issues identified to date.
 - O At the bottom of each summary is the STIP share calculation showing:
 - Total County Share as of June 30, 2019
 - Existing programming as of approval of the Fund Estimate in August 2019 (includes Commission actions through December 2019)
 - Share Balance Either an unprogrammed balance or an amount advanced/overdrawn
 - Proposed New Programming
 - 2020 STIP formula net share distribution (Target)



SUMMARY OF 2020 RTIP/ITIP PROPOSALS BY COUNTY

(\$1,000's)


	Program			Totals Progra				FE	Under (Over)
County	Total	Prior	2020-21	2021-22	2022-23	2023-24	2024-25	Target	Target
Alameda	29,395	0	28,663	0	0	166	566	34,669	5,274
Alpine	1,039	0	(3,182)	4,184	0	20	17	366	(673)
Amador	56	0	(6)	(7)	(7)	38	38	5,053	4,997
Butte	165	0	(20)	(20)	(21)	113	113	3,542	3,377
Calaveras	67	0	(7)	(8)	(9)	45	46	1,332	1,265
Colusa	0	0	0	0	0	0	0	3,283	3,283
Contra Costa	5,163	0	0	(1,873)	1,873	4,776	387	36,253	31,090
Del Norte	40	0	(5)	(5)	(6)	28	28	0	(40)
El Dorado CTC	113	0	(14)	(14)	(15)	78	78	2,369	2,256
Fresno Glenn	43,544 1,578	(1,245)	400 860	0 596	(133)	42,745 135	399 1,365	49,294 3,162	5,750 1,584
Humboldt	1,576	(1,245)	52	(50)	(50)	100	1,305	3,162	(166)
Imperial	294	0	(37)	(30)	(36)	202	202	3,195	2,901
Inyo	597	0	(29)	(28)	339	157	158	0,193	(597)
Kern	750	1,300	2,450	50	(3,650)	300	300	0	(750)
Kings	75	0	0	0	0	75	0	0	(75)
Lake	108	0	(5,031)	5,041	0	48	50	189	81
Lassen	6,256	0	395	2,241	520	1,550	1,550	6,356	100
Los Angeles	46,344	0	398	38,302	(39,866)	44,085	3,425	0	(46,344)
Madera	116	0	(14)	(14)	(13)	78	79	0	(116)
Marin	155	0	18	0	0	31	106	0	(155)
Mariposa	0	0	0	0	0	0	0	4,499	4,499
Mendocino	2,070	0	(467)	(13)	1,632	810	108	3,134	1,064
Merced	29,874	0	(356)	140	140	140	29,810	30,370	496
Modoc	2,033	0	(26)	(3,101)	1,003	4,118	39	920	(1,113)
Mono	6,448	0	2,700	0	0	3,748	0	6,566	118
Monterey	19,932	7,875	(9,988)	19,196	2,446	201	202	19,932	0
Napa	20,102	(300)	(13) 60	19,135 60	(13) 60	1,223 59	70 60	2,460	(17,642)
Nevada	1,199	900			(88,539)		110.934	3,239 6,960	2,040
Orange Placer TPA	27,360 213	0	78,950 (25)	(80,000) (26)	(26)	6,015 144	110,934	0,960	(20,400) (213)
Plumas	3,093	0	170	1,120	621	19	1,163	3,094	(213)
Riverside	21,274	0	(800)	68,778	(49,100)	2,396	0	21,274	0
Sacramento	32,359	0	(92)	(91)	9,901	7,097	15,544	36,107	3,748
San Benito	54	0	(8)	(6)	(6)	37	37	0	(54)
San Bernardino	23,659	(2,890)	(37,037)	(32,711)	72,092	1,068	23,137	23,659	0
San Diego	21,232	0	89,063	0	(88,253)	19,210	1,212	18,409	(2,823)
San Francisco	8,370	0	0	0	0	131	8,239	9,918	1,548
San Joaquin	14,043	0	(22,553)	10,090	18,032	8,183	291	3,726	(10,317)
San Luis Obispo	0	(1,500)	(7,223)	(1,441)	10,012	152	0	3,070	3,070
San Mateo	7,603	0	(3,217)	3,217	0	7,311	292	9,201	1,598
Santa Barbara	251	0	(44)	(44)	(43)	240	142	251	0
Santa Clara	8,937	0	4,754	0	3,319	194	670	12,569	3,632
Santa Cruz	5,083	(2,853)	1,003	1,835	4,929	53	116	5,083	0
Shasta	3,583	0	(16)	0 (16)	3,402	57	124	3,583	0
Sierra	7,112	0	(16) 5	(16) 266	21 446	21	2,259	4,226 7,112	4,216 0
Siskiyou Solano	39,256	0	(1,939)	40,939	0	4,136 80	176	10,261	(28,995)
Sonoma	39,250	0	153	(197)	81	61	216	545	(20,993)
a	5,396	 	=0.4	(20)		215		= 000	0
Stanislaus	73	0	(8)	(39)	3,802	215 49	49	9,222	9,149
Tahoe RPA	0	0	0	0	0	0	0	0,222	0,110
Tehama	1,161	0	(14,309)	14,309	15	133	1,013	1,912	751
Trinity	815	0	(2,585)	(80)	2,878	557	45	1,385	570
Tulare	8,073	(91)	4,664	(3,100)	(1,900)	8,500	0	0	(8,073)
Tuolumne	72	0	(8)	(9)	(9)	49	49	886	814
Ventura	518	0	(18)	(18)	(110)	308	356	68,307	67,789
Yolo	11,787	0	7,683	3,915	(18)	103	104	16,332	4,545
Yuba	3,385	0	3,322	(6)	(6)	37	38	14,304	10,919
Statewide Regional	472,765	1,196	117,407	110,451	(134,273)	171,625	206,359	516,975	44,210
Interregional Program (1)	52,383	7,491	8,666	(9,857)	(41,600)	87,683	0	52,414	31
	,		-,	\	, , , , , , , , , ,	,			
TOTAL	525,148	8,687	126,073	100,594	(175,873)	259,308	206,359	569,389	44,241
Cumulative Programmed		8,687	134,760	235,354	59,481	318,789	525,148		

Cumulative Programmed
 8,687
 134,760
 235,354
 59,481
 318,789
 525,148

 Cumulative Capacity
 161,870
 78,963
 105,139
 80,389
 324,889
 569,389

 Cumulative Under (Over) Fund Est
 (55,797)
 (130,215)
 20,908
 6,100
 44,241

⁽¹⁾ Does not include Butte's proposal for ITIP funding



						Ala	me	da											
									Projec	t Totals	by Fisca	l Year			Projec	t Totals I	by Com	ponent	
Agency	Rte	PPNO	Project	Ext	Del.	Voted	Total	Prior	20-21	21-22	22-23	23-24	24-25	R/W	Const	E&P	PS&E	R/W Sup	Con Sup
Highway Pro	niects:																		
ACTC	<u> </u>	2179	Planning, programming, and monitoring	SB 184		Aug-18	565	565	0	0	0	0	0	0	565	0	0	0	0
MTC			Planning, programming, and monitoring	SB 184		Aug-18	140	140	0	0	0	0	0	0		0	0		_
Caltrans	84		Widen, s/o Ruby Hill-Rt 680, Rt 84/680 IC Imprvs	02 101		71449 10	11,114	11,114	0	0	0	0	0	0		0	0		_
Caltrans	80		Gilman IC Bike/Ped Overcrossing & Access Improvments (ATP)				25,784		25,784	0	0	0	0	0	-	0	0	_	,
ACTC	- 00	2179					1,535	0		0	0	0	0	0		0	0	_	
MTC			Planning, programming, and monitoring				466	0	-	155	161	0	0	0	,	0	0	_	-
			3,1 3 0,																
			Subtotal, Highway Projects				39,604	11,819	27,469	155	161	0	0	0	24,090	0	0	0	15,514
Rail and Tra	neit Proi	iocts:																	
BART			19th Street Oakland BART Station Modernization			Oct-18	3.726	3.726	0	0	0	0	0	0	3,726	0	0	0	0
27			Total of our canada by a constant modernization			000.00	0,. 20	0,120		-					0,.20				
			Subtotal, Rail & Transit Projects				3,726	3,726	0	0	0	0	0	0	3,726	0	0	0	0
		<u> </u>																	
	Tota	l Progra	ammed or Voted since July 1, 2018				43,330												
	PRO	POSED	2020 PROGRAMMING																
Highway Pro	oject Pro																		
Caltrans	80	2323	Gilman IC Bike/Ped Overcrossing & Access Improvments (ATP)				-25,784		-25,784	0	0	0	0	0	-21,384	0	0	0	-4,400
Caltrans	80	2323	Gilman IC Bike/Ped Overcrossing & Access Improvments (ATP)				41,229	0	41,229	0	0	0	0	0	,	0	0	0	5,815
ACTC		2179	Planning, programming, and monitoring				-1,535	0	-1,535	0	0	0	0	0		0	0	0	0
ACTC		2179	Planning, programming, and monitoring				2,022	0	1,628	0	0	0	394	0		0	0	0	0
MTC		2100	Planning, programming, and monitoring				-466	0	-150	-155	-161	0	0	0	-466	0	0	0	0
MTC		2100	Planning, programming, and monitoring				804	0	150	155	161	166	172	0	804	0	0	0	0
			Subtotal, Highway Proposals				16,270	0	15,538	0	0	166	566	0	14,855	0	0	0	1,415
			Subtotal, Highway Proposals				10,270	0	13,330	- 0	U	100	300		14,000	0			1,413
Rail and Tra	nsit Proj	ect Pro	posals:																
AC Transit	bus	2113B	Transbay replacement buses			NEW	13,125	0	13,125	0	0	0	0	0	13,125	0	0	0	0
			Subtotal, Rail and Transit Proposals				13.125	0	13,125	0	0	0	0	0	13,125	0	0	0	0
			·				-, -		,						,0				
	Tota	l Propo	sed 2020 STIP Programming				29,395												

Notes:	
RTIP adopted on 12/18/19	
Balance of STIP County Share, Alameda	
Total County Share, June 30, 2019	61,518
Total Now Programmed or Voted Since July 1, 2018	43,330
Unprogrammed Share Balance	18,188
Share Balance Advanced or Overdrawn	0
Proposed New Programming	29,395
Minimum	23,354
Target	34,669
Maximum	56,723
Under (Over) Target	5,274

					Al	pine	9											
								Projec	t Totals	by Fiscal	l Year			Projec	t Totals b	y Comp	onent	
Agency	Rte PPNO	Project	Ext	Del.	Voted	Total	Prior	20-21		22-23	23-24	24-25	R/W				R/W Sup	Con Su
Highway Project	cts:																	
Alpine LTC	A1950	Planning, programming, and monitoring			Aug-18	19	19	0	0	0	0	0	0	19	0	0	0	(
Alpine County	loc 3115	Hot Springs Road reconstruction, Ph1	SOF		Mar-19	340	340	0	0	0	0	0	0	0	0	340	0	(
Alpine LTC	A1950	Planning, programming, and monitoring			Dec-19	20	20	0	0	0	0	0	0	20	0	0	0	(
Alpine County	loc 3115	Hot Springs Road reconstruction, Ph1	SOF			3,347	0	3,347	0	0	0	0	0	3,347	0	0	0	(
Alpine County	loc 6626	Hot Springs Creek bridge, replace (HBP)	SOF			335	0	335	0	0	0	0	0	335	0	0	0	(
Alpine LTC	A1950	Planning, programming, and monitoring				47	0	15	16	16	0	0	0	47	0	0	0	(
		Subtotal, Highway Projects				4,108	379	3,697	16	16	0	0	0	3,768	0	340	0	
	Total Progra	mmed or Voted since July 1, 2018				4,108												
	PROPOSED	2020 PROGRAMMING																
Highway Projec	ct Proposals:																	
Alpine County	loc 3115	Hot Springs Road reconstruction, Ph1	SOF			-3,347	0	-3,347	0	0	0	0	0	-3,347	0	0	0	-
Alpine County	loc 3115	Hot Springs Road reconstruction, Ph1	SOF			4,184	0	0	4,184	0	0	0	0	4,184	0	0	0	(
Alpine County	loc 6626	Hot Springs Creek bridge, replace (HBP)	SOF			-335	0	-335	0	0	0	0	0	-335	0	0	0	(
Alpine County	loc 6626	Hot Springs Creek bridge, replace (HBP)	SOF			500	0	500	0	0	0	0	0	500	0	0	0	(
Alpine LTC	A1950	Planning, programming, and monitoring				-47	0	-15	-16	-16	0	0	0	-47	0	0	0	1
Alpine LTC	A1950	Planning, programming, and monitoring				84	0	15	16	16	20	17	0	84	0	0	0	(
		Subtotal, Highway Proposals				1,039	0	-3,182	4,184	0	20	17	0	1,039	0	0	0	(
	Total Propos	sed 2020 STIP Programming				1,039												

Notes: RTIP adopted on 11/19/19	
Proposal above Maximum	
Proposal above maximum	
Balance of STIP County Share, Alpine	
Total County Share, June 30, 2019	3,983
Total Now Programmed or Voted Since July 1, 2018	4,108
Unprogrammed Share Balance	0
Share Balance Advanced or Overdrawn	125
Proposed New Programming	1,039
Minimum	29
Target	366
Maximum	1,023
Under (Over) Target	(673)

				An	nado	or											
							Projec	t Totals	by Fisca	l Year			Projec	t Totals	by Com	ponent	
Agency	Rte PPNO	Project	Ext Del.	Voted	Total	Prior	20-21	21-22	22-23	23-24	24-25	R/W	Const	E&P	PS&E	R/W Sup	Con Sup
Highway Projec	cts:																
Amador County	loc 2454	Rt 88 Pine Grove improvs, R/W		Oct-18	2,751	2,751	0	0	0	0	0	2,751	0	0	0	0	C
Amador CTC		Planning, programming, and monitoring		Jan-19	29	29	0	0	0	0	0	0	29	0	0	0	C
Amador CTC	B1950	Planning, programming, and monitoring		Dec-19	29	29	0	0	0	0	0	0	29	0	0	0	C
Amador CTC	B1950	Planning, programming, and monitoring			135	0	45	45	45	0	0	0	135	0	0	0	0
		Subtotal, Highway Projects			2,944	2,809	45	45	45	0	0	2,751	193	0	0	0	C
	Total Progra	mmed or Voted since July 1, 2018			2,944												
	PROPOSED	2020 PROGRAMMING															
Highway Projec	ct Proposals:																
Amador CTC		Planning, programming, and monitoring			-135	0	-45	-45	-45	0	0	0	-135	0	0	0	0
Amador CTC	B1950	Planning, programming, and monitoring			191	0	39	38	38	38	38	0	191	0	0	0	0
		Subtotal, Highway Proposals			56	0	-6	-7	-7	38	38	0	56	0	0	0	C
	Total Propos	sed 2020 STIP Programming			56												

Notes:	
RTIP adopted on 12/12/19	
Balance of STIP County Share, Amador	
Total County Share, June 30, 2019	6,883
Total Now Programmed or Voted Since July 1, 2018	2,944
Unprogrammed Share Balance	3,939
Share Balance Advanced or Overdrawn	0
Proposed New Programming	56
Minimum	4,288
Target	5,053
Maximum	6,544
Under (Over) Target	4,997

					В	utte	•											
								Projec	t Totals	by Fisca	l Year			Projec	t Totals I	by Comp	onent	-
Agency	Rte PPNO	Project	Ext	Del.	Voted	Total	Prior	20-21	21-22	22-23	23-24	24-25	R/W	Const	E&P	PS&E	R/W Sup	Con Sup
Highway Pro	oiects:																	
Caltrans		Psng Lns, Palermo-Ophir, Seg 1 (RIP)(SHOPP)(decr at vote)			Mar-19	4,070	4.070	0	0	0	0	0	0	3,000	0	145	225	700
Caltrans		Passing Lanes, Cox-Palermo, Seg 2 (RIP)(SHOPP)				6,600	1,800	4,800	0	0	0	0	900	4,200	0	400	500	600
Caltrans		Passing Lanes, East Gridley-Co Line, Seg 3 (RIP) (SHOPP)				10,900	2.300	0	8,600	0	0	0	650	7,500	300	600	750	1.100
Caltrans		Passing Lanes, Segments 4&5 (\$1,788 APDE)				4.000	4.000	0	0	0	0	0	0	0	4.000	0	0	0
BCAG		Planning, programming, and monitoring				400	0	133	133	134	0	0	0	400	0	0	0	0
		Subtotal, Highway Projects				25,970	12,170	4,933	8,733	134	0	0	1,550	15,100	4,300	1,145	1,475	2,400
	Total Progra	ammed or Voted since July 1, 2018				25,970												
	PROPOSED	2020 PROGRAMMING																
Highway Pro	oject Proposals:																	
BCAG		Planning, programming, and monitoring				-400	0	-133	-133	-134	0	0	0	-400	0	0	0	0
BCAG		Planning, programming, and monitoring				565	0	113	113	113	113	113	0	565	0	0	0	0
		<u> </u>																
		Subtotal, Highway Proposals				165	0	-20	-20	-21	113	113	0	165	0	0	0	0
	Total Propos	sed 2020 STIP Programming				165												
	. Стал. горо																	
	PROPOSED	2020 PROGRAMMING - By Region in ITIP																
Regional Pr	oposals for ITIP	Funding:																
Caltrans	70 9824A	Passing Lanes, Segments 4&5, Ph1-NorthBound				13,500	0	13,500	0	0	0	0	3,000	4,800	0	2,000	2,500	1,200
		Subtotal, Regional Proposals for ITIP Funding				13,500	0	13,500	0	0	0	0	3,000	4,800	0	2,000	2,500	1,200
		, , , , , , , , , , , , , , , , , , , ,				,		,					,	,				

Notes: RTIP adopted on 12/12/19 PPNO 9824A - Proposing ITIP funding, project not included in the ITIP propos	al
Balance of STIP County Share, Butte	
Total County Share, June 30, 2019	24,715
Total Now Programmed or Voted Since July 1, 2018	25,970
Unprogrammed Share Balance	0
Share Balance Advanced or Overdrawn	1,255
Proposed New Programming	165
Minimum	1,278
Target	3,542
Maximum	7,955
Under (Over) Target	3,377

						Cala	aver	as											
									Projec	t Totals	by Fiscal	l Year			Projec	t Totals	by Comp	onent	
Agency	Rte	PPNO	Project	Ext	Del.	Voted	Total	Prior	20-21	21-22	22-23	23-24	24-25	R/W					Con Sup
Highway Project	ts:																		
Calaveras COG		1950	Planning, programming, and monitoring			Aug-18	52	52	0	0	0	0	0	0	52	0	0	0	0
Calaveras Co.			Rt 4 Wagon Trail Expressway (SHOPP)(ext 6-19)	Mar-20	SOF		2,800	2,800	0	0	0	0	0	2,800	0	0	0	0	0
Calaveras COG	C		Planning, programming, and monitoring			Dec-19	51	51	0	0	0	0	0	0	51	0	0	0	0
Calaveras Co.			Rt 4 Wagon Trail Expressway (SHOPP)	SOF			4,427	0	4,427	0	0	0	0	0	4,427	0	0	0	0
Calaveras COG			Planning, programming, and monitoring				161	0	53	54	54	0	0	0	161	0	0	0	0
			Subtotal, Highway Projects				7,491	2,903	4,480	54	54	0	0	2,800	4,691	0	0	0	0
•	Total F	rogra	mmed or Voted since July 1, 2018				7,491												
	PROP	OSED	2020 PROGRAMMING																
Highway Project	t Propo	sals:																	
Calaveras Co.	loc	3067	Rt 4 Wagon Trail Expressway (SHOPP)	SOF			-4,427	0	-4,427	0	0	0	0	0	-4,427	0	0	0	0
Calaveras Co.	loc	3067	Rt 4 Wagon Trail Realignment-Wstrn Segmnt (SHOPP)	SOF			4,427	0	4,427	0	0	0	0	0	4,427	0	0	0	0
Calaveras COG	C	1950	Planning, programming, and monitoring				-161	0	-53	-54	-54	0	0	0	-161	0	0	0	0
Calaveras COG	C	1950	Planning, programming, and monitoring				228	0	46	46	45	45	46	0	228	0	0	0	0
			Subtotal, Highway Proposals				67	0	-7	-8	-9	45	46	0	67	0	0	0	0
	Total F	ropos	ed 2020 STIP Programming				67												

Notes:	
RTIP adopted on 12/4/19	
Balance of STIP County Share, Calaveras	
Total County Share, June 30, 2019	7,491
Total Now Programmed or Voted Since July 1, 2018	7,491
Unprogrammed Share Balance	0
Share Balance Advanced or Overdrawn	0
Proposed New Programming	67
Minimum	417
Target	1,332
Maximum	3,114
Under (Over) Target	1,265

					Co	olus	a											
								Projec	t Totals	by Fisca	l Year			Projec	t Totals	by Com	ponent	
Agency	Rte PPNC	Project	Ext	Del.	Voted	Total	Prior	20-21	21-22	22-23	23-24	24-25	R/W	Const	E&P	PS&E	R/W Sup	Con Sup
Highway Pro	jects:																	
		Subtotal, Highway Projects				0	0	0	0	0	0	0	0	0	0	0	0) C
	Total Progr	ammed or Voted since July 1, 2018				0												
	PROPOSED) 2020 PROGRAMMING																
Highway Proj	ject Proposals																	
		Subtotal, Highway Proposals				0	0	0	0	0	0	0	0	0	0	0	0	0
Rail and Tran	sit Project Pro	posals:																
		Subtotal, Rail and Transit Proposals				0	0	0	0	0	0	0	0	0	0	0	0	0
	Total Propo	sed 2020 STIP Programming				0												

Notes:	
Did not submit an RTIP	
Letter submitted on December 31, 2019	
Balance of STIP County Share, Colusa	
Total County Share, June 30, 2019	2,401
Total Now Programmed or Voted Since July 1, 2018	0
Unprogrammed Share Balance	2,401
Share Balance Advanced or Overdrawn	0
Proposed New Programming	0
Minimum	2,677
Target	3,283
Maximum	4,463
Under (Over) Target	3,283

					(Contr	a Co	osta											
									Proje	ct Totals	by Fiscal	Year			Projec	t Totals I	y Comp	onent	
Agency	Rte	PPNO	Project	Ext	Del.	Voted	Total	Prior	20-21	21-22	22-23	23-24	24-25	R/W	Const	E&P	PS&E	R/W Sup	Con Sup
Highway Pro	iocte:																		
CCTA		20110	Planning, programming, and monitoring	SB 184		Aug-18	454	454	0	0	0	0	0	0	454	0	0	0	0
MTC			Planning, programming, and monitoring	SB 184		Aug-18	91	91	0	0	0	0	0	0	91	0	0	0	0
CC County	loc	2025J	0,1 0 0,	OD 104		Oct-18	2,650	2,650	0	0	0	0	0	0	2,650	0	0	0	0
Caltrans	100		Rt 680/4 interchange, widen Rt 4 (Ph3)(16S-03)(RW 1-19)			close	5,100	5.100	0	0	0	0	0	4,800	2,030	0	0	300	0
Richmond	loc		Rt 80/Central Ave IC, Ph2 (local rd realign.)			CIOSC	7.773	0,100	5,900	1.873	0	0	0	5,900	1.873	0	0	0	0
CCTA	loc		Rt 80/San Pablo Dam Rd interchange, Phase 2				9,200	0	0,900	9,200	0	0	0	9,200	0	0	0	0	0
CCTA	loc		Rt 4 Operational Improvements, Phase 1				7.500	0	0	7,500	0	0	0	9,200	0	0	7,500	0	0
CCTA	IOC		Planning, programming, and monitoring				1.067	0	355	356	356	0	0	0	1,067	0	7,500	0	0
							,	-			104			0		0	0		0
MTC		2118	Planning, programming, and monitoring				302	0	97	101	104	0	0	U	302	U	U	0	U
			Subtotal, Highway Projects				34,137	8,295	6,352	19,030	460	0	0	19,900	6,437	0	7,500	300	0
Rail and Trai	nsit Proj	ects:																	
BART	rail	2010C1	Concord BART Station Modernization			Oct-18	3,500	3,500	0	0	0	0	0	0	0	0	3,500	0	0
BART	rail	2010B	Walnut Creek BART TOD Access Improv	SOF			5,300	5,300	0	0	0	0	0	0	5,300	0	0	0	0
BART	rail	2010C1	Concord BART Station Modernization				9,500	0	9,500	0	0	0	0	0	9,500	0	0	0	0
			Subtotal, Rail & Transit Projects				18,300	8,800	9,500	0	0	0	0	0	14,800	0	3,500	0	0
	Total	Progra	mmed or Voted since July 1, 2018				52,437												
	PRO	POSED	2020 PROGRAMMING																
Highway Pro																			
Richmond			Rt 80/Central Ave IC, Ph2 (local rd realign.)				-7,773	0	-5,900	-1,873	0	0	0	-5,900	-1,873	0	0	0	0
Richmond			Rt 80/Central Ave IC, Ph2 (local rd realign.)				7,773	0	5,900	0	1.873	0	0	5,900	1,873	0	0	0	0
CC County	loc		Treat Blvd, N Main St-Jones Rd, corridor improvs			NEW	1,600	0	0,000	0	0	1,600	0	0,000	1,600	0	0	0	0
CCTA	loc					NEW	3,000	0	0	0	0	3,000	0	0	0	3,000	0	0	0
CCTA	.00						-1,067	0	-355	-356	-356	0	0	0	-1,067	0,000	0	0	0
CCTA			Planning, programming, and monitoring				1,410	0	355	356	356	68	275	0	1,410	0	0	0	0
MTC		2118	0,1 0 0,				-302	0	-97	-101	-104	0	0	0	-302	0	0	0	0
MTC			Planning, programming, and monitoring				522	0	97	101	104	108	112	0	522	0	0	0	0
		2110	. is.i.i.g, p. sgranning, and mornoring				022	0	31	101	1.54	.50	112	- 0	ULL	0	- 0		
			Subtotal, Highway Proposals				5,163	0	0	-1,873	1,873	4,776	387	0	2,163	3,000	0	0	0
	Total	Dran-	and 2020 STIP Programming				E 160												
	ıota	Propos	sed 2020 STIP Programming				5,163												

Notes:	
RTIP adopted on 12/18/19	
Balance of STIP County Share, Contra Costa	
Total County Share, June 30, 2019	77,406
Total Now Programmed or Voted Since July 1, 2018	52,437
Unprogrammed Share Balance	24,969
Share Balance Advanced or Overdrawn	0
Proposed New Programming	5,163
Minimum	28,506
Target	36,253
Maximum	51,352
Under (Over) Target	31,090

			Del	No	rte											
						Projec	t Totals	by Fisca	l Year			Projec	t Totals	by Com	ponent	
Rte PPN	o Project	Ext De	el. Voted	Total	Prior	20-21	21-22	22-23	23-24	24-25	R/W	Const	E&P	PS&E	R/W Sup	Con Sup
cts:																
	2 Planning, programming, and monitoring	SB 184	Aug-18	42	42	0	0	0	0	0	0	42	0	0	0	0
103	Planning, programming, and monitoring		, in the second	100	0	33	33	34	0	0	0	100	0	0	0	0
	Subtotal, Highway Projects			142	42	33	33	34	0	0	0	142	0	0	0	0
Total Prog	rammed or Voted since July 1, 2018			142												
PROPOSE	D 2020 PROGRAMMING															
ct Proposal	s:															
				-100	0	-33	-33	-34	0	0	0	-100	0	0	0	0
103	2 Planning, programming, and monitoring			140	0	28	28	28	28	28	0	140	0	0	0	0
	Subtotal, Highway Proposals			40	0	-5	-5	-6	28	28	0	40	0	0	0	0
Total Prop	osed 2020 STIP Programming			40												
	Total Prog PROPOSE t Proposal: 103	tis: 1032 Planning, programming, and monitoring 1032 Planning, programming, and monitoring Subtotal, Highway Projects Total Programmed or Voted since July 1, 2018 PROPOSED 2020 PROGRAMMING t Proposals: 1032 Planning, programming, and monitoring 1032 Planning, programming, and monitoring 1032 Planning, programming, and monitoring	Planning, programming, and monitoring Subtotal, Highway Projects Total Programmed or Voted since July 1, 2018 PROPOSED 2020 PROGRAMMING Et Proposals: 1032 Planning, programming, and monitoring Planning, programming, and monitoring Planning, programming, and monitoring Subtotal, Highway Proposals	Rte PPNO Project Ext Del. Voted tts: 1032 Planning, programming, and monitoring SB 184 Aug-18 1032 Planning, programming, and monitoring Subtotal, Highway Projects Total Programmed or Voted since July 1, 2018 PROPOSED 2020 PROGRAMMING tt Proposals: 1032 Planning, programming, and monitoring Planning, programming, and monitoring Subtotal, Highway Proposals	Rte PPNO Project Ext Del. Voted Total tts: 1032 Planning, programming, and monitoring SB 184 Aug-18 42 1032 Planning, programming, and monitoring 100 Subtotal, Highway Projects 142 Total Programmed or Voted since July 1, 2018 142 PROPOSED 2020 PROGRAMMING tt Proposals: 1032 Planning, programming, and monitoring 1032 Planning, programming, and monitoring 140 Subtotal, Highway Proposals Subtotal, Highway Proposals	tes: 1032 Planning, programming, and monitoring SB 184 Aug-18 42 42 1032 Planning, programming, and monitoring 100 0 Subtotal, Highway Projects 142 42 Total Programmed or Voted since July 1, 2018 142 PROPOSED 2020 PROGRAMMING Et Proposals: 1032 Planning, programming, and monitoring 1032 Planning, programming, and monitoring 140 0 Subtotal, Highway Proposals 40 0	Rte PPNO Project Ext Del. Voted Total Prior 20-21 tts: 1032 Planning, programming, and monitoring SB 184 Aug-18 42 42 0 1032 Planning, programming, and monitoring 100 0 33 Subtotal, Highway Projects 142 42 33 Total Programmed or Voted since July 1, 2018 142 PROPOSED 2020 PROGRAMMING tt Proposals: 1032 Planning, programming, and monitoring 100 0 -33 1032 Planning, programming, and monitoring 100 0 -33 1032 Planning, programming, and monitoring 140 0 28 Subtotal, Highway Proposals 40 0 0 -5	Rte PPNO Project Ext Del. Voted Total Prior 20-21 21-22	Rte PPNO Project Fxt Del. Voted Total Prior 20-21 21-22 22-23	Rte PPNO Project Ext Del. Voted Total Prior 20-21 21-22 22-23 23-24 21-22 22-23 23-24 21-22 22-23 23-24 21-22 22-23 23-24 21-22 22-23 23-24 21-22 22-23 23-24 21-22 22-23 23-24 21-22 22-23 23-24 21-22 22-23 23-24 21-22 22-23 23-24 21-22 22-23 23-24 21-22 22-23 23-24 21-22 22-23 23-24 21-22 22-23 23-24 21-22 22-23 23-24 21-22 22-23 23-24 21-22 22-23 23-24 21-22 22-23 23-24 21-22 22-23 23-24 21-22 21-22 22-23 23-24 21-22 22-23 23-24 21-22 22-23 23-24 21-22 22-23 23-24 21-22 22-23 23-24 21-22 22-23 23-24 21-22 23-24 21-22 23-24 21-22 22-23 23-24 21-22 23-24 22-23 23-24 23-24 24-2 24-2 33-33 34-4 24-2 33-33 34-4 24-2 33-33 34-4 24-2 33-34 34	Rte PPNO Project Fix Del. Voted Total Prior 20-21 21-22 22-23 23-24 24-25	Rte PPNO Project Fix Del. Voted Total Prior 20-21 21-22 22-23 23-24 24-25 R/W	Rte PPNO Project Fix Del. Voted Total Prior 20-21 21-22 22-23 23-24 24-25 R/W Constants: 1032 Planning, programming, and monitoring SB 184 Aug-18 42 42 0 0 0 0 0 0 0 0 0	Rte PPN0 Project P	Rte Prop Project Fix Del. Voted Total Prior 20-21 21-22 22-23 23-24 24-25 R/W Const E & P PS&E	Rte PPNO Project Ext Del. Voted Total Prior 20-21 21-22 22-23 23-24 24-25 R/W Const E & P PS&E R/W Suppose R/W R/W

Notes:	
RTIP adopted on 12/3/19	
Balance of STIP County Share, Del Norte	
Total County Share, June 30, 2019	(7,355)
Total Now Programmed or Voted Since July 1, 2018	142
Unprogrammed Share Balance	0
Share Balance Advanced or Overdrawn	7,497
Proposed New Programming	40
Minimum	0
Target	0
Maximum	0
Under (Over) Target	(40)

		E	I Dor	ado	CT	С										
						Projec	t Totals	by Fisca	l Year			Projec	t Totals	by Com	ponent	
Rte PPNO	Project	Ext De	. Voted	Total	Prior					24-25	R/W					Con Sur
rojects:																
0L14	Planning, programming, and monitoring		Jun-19	70	70	0	0	0	0	0	0	70	0	0	0	(
0L14	Planning, programming, and monitoring			277	0	92	92	93	0	0	0	277	0	0	0	C
	Subtotal, Highway Projects			347	70	92	92	93	0	0	0	347	0	0	0	C
Total Progra	ammed or Voted since July 1, 2018			347												
PROPOSED	2020 PROGRAMMING															
roject Proposals																
				-277	0	-92	-92	-93	0	0	0	-277	0	0	0	(
0L14	Planning, programming, and monitoring			390	0	78	78	78	78	78	0	390	0	0	0	С
	Subtotal, Highway Proposals			113	0	-14	-14	-15	78	78	0	113	0	0	0	С
Total Propo	sed 2020 STIP Programming			113												
	Ojects: OL14 Total Progra PROPOSED oject Proposals: OL14	ojects: 0L14 Planning, programming, and monitoring 0L14 Planning, programming, and monitoring Subtotal, Highway Projects Total Programmed or Voted since July 1, 2018 PROPOSED 2020 PROGRAMMING oject Proposals: 0L14 Planning, programming, and monitoring 0L14 Planning, programming, and monitoring	Rte PPNO Project Ext Del ojects: OL14 Planning, programming, and monitoring OL14 Planning, programming, and monitoring Subtotal, Highway Projects Total Programmed or Voted since July 1, 2018 PROPOSED 2020 PROGRAMMING oject Proposals: OL14 Planning, programming, and monitoring OL14 Planning, programming, and monitoring Subtotal, Highway Proposals	Rte PPNO Project Ext Del. Voted ojects: OL14 Planning, programming, and monitoring Subtotal, Highway Projects Total Programmed or Voted since July 1, 2018 PROPOSED 2020 PROGRAMMING oject Proposals: OL14 Planning, programming, and monitoring OL14 Planning, programming, and monitoring Subtotal, Highway Proposals Subtotal, Highway Proposals	Rte PPNO Project Ext Del. Voted Total ojects: OL14 Planning, programming, and monitoring Jun-19 70 OL14 Planning, programming, and monitoring 277 Subtotal, Highway Projects 347 Total Programmed or Voted since July 1, 2018 347 PROPOSED 2020 PROGRAMMING oject Proposals: OL14 Planning, programming, and monitoring -277 OL14 Planning, programming, and monitoring 390 Subtotal, Highway Proposals 113	Rte PPNO Project Ext Del. Voted Total Prior ojects: OL14 Planning, programming, and monitoring Jun-19 70 70 OL14 Planning, programming, and monitoring 277 0 Subtotal, Highway Projects 347 70 Total Programmed or Voted since July 1, 2018 PROPOSED 2020 PROGRAMMING oject Proposals: OL14 Planning, programming, and monitoring 277 0 Planning, programming, and monitoring 390 0 Subtotal, Highway Proposals 113 0	Rte PPNO Project Ext Del. Voted Total Prior 20-21 ojects: OL14 Planning, programming, and monitoring Jun-19 70 70 0 OL14 Planning, programming, and monitoring 277 0 92 Subtotal, Highway Projects 347 70 92 Total Programmed or Voted since July 1, 2018 347 PROPOSED 2020 PROGRAMMING oject Proposals: OL14 Planning, programming, and monitoring 2-277 0 -92 OL14 Planning, programming, and monitoring 390 0 78 Subtotal, Highway Proposals 113 0 -14	Rte PNO Project Totals Rte PNO Project Ext Del. Voted Total Prior 20-21 21-22 ojects: OL14 Planning, programming, and monitoring Jun-19 70 70 0 0 OL14 Planning, programming, and monitoring 277 0 92 92 Subtotal, Highway Projects 347 70 92 92 Total Programmed or Voted since July 1, 2018 347 PROPOSED 2020 PROGRAMMING oject Proposals: OL14 Planning, programming, and monitoring -277 0 -92 -92 OL14 Planning, programming, and monitoring 390 0 78 78 Subtotal, Highway Proposals Subtotal, Highway Proposals	Project Totals by Fisca Rte PPNO Project Ext Del. Voted Total Prior 20-21 21-22 22-23	Rte PPNO Project Ext Del. Voted Total Prior 20-21 21-22 22-23 23-24	Rte PPNO Project Ext Del. Voted Total Prior 20-21 21-22 22-23 23-24 24-25	Rte PPNO Project Ext Del. Voted Total Prior 20-21 21-22 22-23 23-24 24-25 R/W	Rte PPNO Project Ext Del. Voted Total Prior 20-21 21-22 22-23 23-24 24-25 R/W Const	Rte PPNO Project P	Rte PPNO Project Fix Del. Voted Total Prior 20-21 21-22 22-23 23-24 24-25 R/W Const E & P PS&E	Rte PPNO Project Ext Del. Voted Total Prior 20-21 21-22 22-23 23-24 24-25 R/W Const E & P PS&E R/W Suppose Planning, programming, and monitoring Jun-19 70 70 0 0 0 0 0 0 0

Notes: RTIP adopted on 12/5/19	
Balance of STIP County Share, El Dorado CTC	
Total County Share, June 30, 2019	432
Total Now Programmed or Voted Since July 1, 2018	347
Unprogrammed Share Balance	85
Share Balance Advanced or Overdrawn	0
Proposed New Programming	113
Minimum	801
Target	2,369
Maximum	5,425
Under (Over) Target	2,256

						Fr	esn	0												
						Project	Totals I	by Fisca	l Year		Project Totals by Component									
Agency	Rte	PPNO	Project	Ext	Del.	Voted	Total	Prior	20-21	21-22			24-25	R/W		E&P			Con Sup	
Highway Proj	ects:																			
Caltrans	180	6489	West Freeway, landscaping				5,344	644	4,700	0	0	0	0	0	4,000	68	575	1	700	
Caltrans	41	6705	Excelsior Expressway (RIP)				2,000	2,000	0	0	0	0	0	2,000	0	0	0	0	0	
Fresno	loc	6289	Rt 99/Veterans Blvd Interchange, Phase 3				14,616	14,616	0	0	0	0	0	0	14,616	0	0	0	0	
Caltrans	99	6288	South Fresno Interchange (APDE)				3,000	3,000	0	0	0	0	0	0	0	3,000	0	0	0	
COFCG		6L01	Planning, programming, and monitoring				1,197	0	399	399	399	0	0	0	1,197	0	0	0	0	
			Subtotal, Highway Projects				26,157	20,260	5,099	399	399	0	0	2,000	19,813	3,068	575	1	700	
	Total	Progra	mmed or Voted since July 1, 2018				26,157													
	PROF	POSED	2020 PROGRAMMING																	
Highway Proj	ect Prop	osals:																		
Caltrans	99	6288	South Fresno Interchange (APDE)				-3,000	-3,000	0	0	0	0	0	0	0	-3,000	0	0	0	
Caltrans	99	6288	South Fresno Interchange				45,346	3,000	0	0	0	42,346	0	0	34,746	3,000	0	0	7,600	
Caltrans	180	6489	West Freeway, landscaping				-5,344	-644	-4,700	0	0	0	0	0	-4,000	-68	-575	-1	-700	
Caltrans	180	6489	West Freeway, landscaping				5,744	644	5,100	0	0	0	0	0	4,300	68	575	1	800	
COFCG		6L01	Planning, programming, and monitoring				-1,197	0	-399	-399	-399	0	0	0	-1,197	0	0	0	0	
COFCG		6L01	Planning, programming, and monitoring				1,995	0	399	399	399	399	399	0	1,995	0	0	0	0	
			Subtotal, Highway Proposals				43,544	0	400	0	0	42,745	399	0	35,844	0	0	0	7,700	
	Total	Propos	sed 2020 STIP Programming				43,544													

Notes:	
RTIP adopted on 12/11/19	
Balance of STIP County Share, Fresno	
Total County Share, June 30, 2019	63,013
Total Now Programmed or Voted Since July 1, 2018	26,157
Unprogrammed Share Balance	36,856
Share Balance Advanced or Overdrawn	0
Proposed New Programming	43,544
Minimum	40,754
Target	49,294
Maximum	65,937
Under (Over) Target	5,750

						G	lenr	1											
									Proiec	t Totals	by Fisca	l Year			Proiec	t Totals b	v Com	onent	
Agency	Rte	PPNO	Project	Ext	Del.	Voted	Total	Prior	20-21		22-23		24-25	R/W				R/W Sup	Con Sup
Highway Proje	cts:																		
Orland	loc	3785	Tehama St, UPRR-Woodward Av, recon (ext 6-18)	Oct-18		Oct-18	60	60	0	0	0	0	0	0	0	0	60	0	0
Orland	loc	3785	Tehama St, UPRR-Woodward Ave, reconstruct			Jun-19	1,020	1,020	0	0	0	0	0	0	1,020	0	0	0	0
Glenn County	loc	1325	Co Rd 306, CR 200-CR 305, rehab				1,264	40	1,224	0	0	0	0	5	1,224	15	20	0	0
Willows	loc	1323	Lassen Street, Sycamore-Wood St, reconstruct				760	760	0	0	0	0	0	0	675	0	85	0	0
Orland	loc	1326	Sixth St, pavement preservation				485	485	0	0	0	0	0	0	485	0	0	0	0
Orland	loc	3786	Road M 1/2, Rt 32-Bryant St, reconstruct				687	0	0	687	0	0	0	0	687	0	0	0	0
Willows	loc	1327	Pacific Avenue, reconstruct				820	0	0	0	820	0	0	0	728	0	92	0	0
			Subtotal, Highway Projects				5,096	2,365	1,224	687	820	0	0	5	4,819	15	257	0	0
	Total	Progra	mmed or Voted since July 1, 2018				5,096												
	Total	i logic	innied of voted since daily 1, 2010				0,000												
	PROF	POSED	2020 PROGRAMMING																
Highway Proje	ct Prop																		
Willows	loc		Pacific Avenue, reconstruct				-820	0	0	0	-820	0	0	0	-728	0	-92	0	0
Willows	loc		Pacific Avenue, reconstruct				860	0	860	0	0	0	0	0	860	0	0	_	0
Willows	loc		Lassen Street, Sycamore-Wood St, reconstruct				-760	-760	0	0	0	0	0	0	-675	0	-85	0	0
Willows	loc		Lassen Street, Sycamore-Wood St, reconstruct				798	0	0	798	0	0	0	0	713	0	85		0
Orland	loc	1326	Sixth St, pavement preservation				-485	-485	0	0	0	0	0	0	-485	0	0	-	0
Orland	loc	1326	Sixth St, pavement preservation				485	0	0	485	0	0	0	0	485	0	0	-	0
Orland	loc	3786	Road M 1/2, Rt 32-Bryant St, reconstruct				-687	0	0	-687	0	0	0	0	-687	0	0	-	0
Orland	loc						687	0	0	0	687	0	0	0	687	0	0	-	0
Glenn County	loc	1806	Co Rd 200, CR 306-Spanish Camp, reconstruct			NEW	1,500	0	0	0	0	135	1,365	15	1,365	35	85	0	0
			Subtotal, Highway Proposals				1,578	-1,245	860	596	-133	135	1,365	15	1,535	35	-7	0	0
															-				
	Total	Propos	sed 2020 STIP Programming				1,578												
	1																		

Notes: RTIP adopted on 11/21/19 PPNO 1323 - Cannot change prior year programming PPNO 1326 - Cannot change prior year programming	
Balance of STIP County Share, Glenn	
Total County Share, June 30, 2019	7,334
Total Now Programmed or Voted Since July 1, 2018	5,096
Unprogrammed Share Balance	2,238
Share Balance Advanced or Overdrawn	0
Proposed New Programming	1,578
Minimum	2,527
Target	3,162
Maximum	4,397
Under (Over) Target	1,584

						Hur	nbo	ldt											
						Hui	IIDU	iut	D	- 4 T - 4 - 1 - 1	51	1.3/			Desired	T-4-1-			
A	D4a		Duelost	F.,4	Dal	Vatad	Tatal	Prior		ct Totals t 21-22		23-24	24-25	R/W			by Comp		
Agency	Rte	PPNO	Project	Ext	Del.	Voted	Total	Prior	20-21	21-22	22-23	23-24	24-25	R/VV	Const	EAP	PS&E	R/W Sup	Con Sup
Highway Project Humboldt Co		0004	Librarda del Branco Tarrillo Tarrado Descrito Carrado (n. 10. 10. 10. 10. 10. 10. 10. 10. 10. 10	A 40		Oct-18	550	550		_	0	0	0	_	0	0	550		
	loc		Humboldt Bay Trail(Eureka-Bracut Sgmt)(ext 6-18)	Aug-18			2.000	2.000	0	0		0	0	2.000		0	550 0	0	0
Humboldt Co Trinidad	loc		Rt 101, Eureka-Arcata corridor imprvment, R/W (ext 6-18)	Aug-18 SOF		Oct-18 Oct-18	2,000	2,000	0	0	0	0	0	2,000	-	40	0	0	0
Eureka			Downtown Trinidad, ped & connectivity imprvmnts Waterfront Drive Connection, Phase 2	SOF		Oct-18	735	735	0	-	0	0	0	0	-	0	0		
	loc		,	SOF						0	0	0	0				-	0	0
Humboldt Co	loc		Garberville, Redwood Dr, vehicle/bike/ped improvs (APDE)			Jan-19	50	50	0	0	-	-		0	-	50	0	0	0
Humboldt Co	loc		7 / 1 / 1	SOF		Mar-19	10	10	0	0	0	0	0	0	-	10	0	0	0
Blue Lake	loc		Greenwood, Railroad & Hatchery Rd imprvmts (APDE)	SOF		May-19	120	120	0	0	0	0	0	0		120	0	0	0
Trinidad Rancheria	_		Rt 101 Trinidad Area access improvements (APDE)			Jun-19	775	775	0	0	0	0	0	0	-	775	0	0	0
Humboldt Co	loc		7 / 1 / 1	SOF		Jun-19	20	20	0	0	0	0	0	0		0	20	0	0
Humboldt COG			Planning, programming, and monitoring	SB 184		Aug-19	80	80	0	0	0	0	0	0		0	0	0	0
Humboldt Co	loc		Garberville, Redwood Dr, vehicle/bike/ped improvs (APDE)	SOF		Aug-19	176	176	0	0	0	0	0	0		0	176	0	0
Fortuna	loc		Rt 101/Kenmar Rd IC improvements (APDE)			Aug-19	550	550	0	0	0	0	0	0	-	550	0	0	0
Caltrans	101	2389	Eureka-Arcata corridor-Mitigation (split from 72)(RIP)				6,159	6,159	0	0	0	0	0	306	3,456	304	1,144	69	880
Blue Lake	loc		, , , ,	SOF			130	130	0	0	0	0	0	0	-	0	130	0	0
Humboldt Co	loc	2514	McKinleyville, widen shoulder/ped safety imprvmts	SOF			270	270	0	0	0	0	0	5	265	0	0	0	0
Arcata	loc	2509	Old Arcata Rd, rehab & ped/bike improvmts (ATP)				2,538	150	2,388	0	0	0	0	0		0	150	0	0
Caltrans	101	72	Eureka-Arcata corridor improvement (RIP)				20,371	6,546	13,825	0	0	0	0	660	11,432	2,613	2,846	427	2,393
Trinidad	loc	2516	Downtown Trinidad, ped & connectivity imprvmnts	SOF			510	60	450	0	0	0	0	15	435	0	60	0	0
Fortuna	loc	2511	Redwood Way, Fortuna Blvd-Rohnerville Rd, imprvmts (ATP)				1,150	0	1,150	0	0	0	0	0		0	0	0	0
Eureka	loc	2374	Hawthorne, Felt & 14th Streets, rehabilitation	SOF			650	0	650	0	0	0	0	0	650	0	0	0	0
Eureka	loc	2373	Highland Ave and Koster St, rehabilitation	SOF			650	0	650	0	0	0	0	0	650	0	0	0	0
Humboldt COG		2002P	Planning, programming, and monitoring				403	0	103	150	150	0	0	0	403	0	0	0	0
			Subtotal, Highway Projects				37,937	18,421	19,216	150	150	0	0	2,986	21,644	4,462	5,076	496	3,273
	Total	Progra	mmed or Voted since July 1, 2018				37,937												
			2020 PROGRAMMING																
Highway Project																			
Humboldt COG		2002P					-403	0	-103	-150	-150	0	0	0		0	0	0	0
Humboldt COG		2002P	Planning, programming, and monitoring				569	0	155	100	100	100	114	0	569	0	0	0	0
			Subtotal, Highway Proposals				166	0	52	-50	-50	100	114	0	166	0	0	0	0
	Total	Propos	sed 2020 STIP Programming				166												
	lotal	riopos	Sec 2020 STIF Flogialillilling				100												
	N1 - 4 -																		

	II.		
Notes: RTIP adopte	d on 11/21/19		
Balance of S	STIP County Share, Humboldt		
	Total County Share, June 30, 2019		32,312
	Total Now Programmed or Voted Since July 1, 2018		37,937
	Unprogrammed Share Balance		0
	Share Balance Advanced or Overdrawn		5,625
Proposed Ne	w Programming		166
	Minimum		0
	Target		0
	Maximum		2,140
Under (Over)	Target		(166)

					lm	peria	al											
								Projec	t Totals I	by Fiscal	Year			Projec	t Totals	by Comp	onent	
Agency	Rte PPN	Project	Ext	Del.	Voted	Total	Prior	20-21	21-22	22-23	23-24	24-25	R/W		E&P			Con Sur
Highway Pro	ojects:																	
ICTC	720	Planning, programming, and monitoring			May-19	300	300	0	0	0	0	0	0	300	0	0	0	C
Caltrans	8 52	6 Imperial Av IC, reconstruct (\$1,500 incr at vote)			Aug-19	43,580	43,580	0	0	0	0	0	3,646	28,656	0	3,289	1,989	6,000
ICTC	720	Planning, programming, and monitoring				716	0	239	239	238	0	0	0	716	0	0	0	C
		Subtotal, Highway Projects				44,596	43,880	239	239	238	0	0	3,646	29,672	0	3,289	1,989	6,000
	Total Prog	rammed or Voted since July 1, 2018				44,596												
	PROPOSE	D 2020 PROGRAMMING																
Highway Pro	oject Proposals	:																
ICTC	720					-716	0	-239	-239	-238	0	0	0	-716	0	0	0	(
ICTC	720					1,010	0	202	202	202	202	202	0	1,010	0	0	0	С
		Subtotal, Highway Proposals				294	0	-37	-37	-36	202	202	0	294	0	0	0	С
	Total Prop	osed 2020 STIP Programming				294												

Notes:	
RTIP adopted on 11/13/19	
· ·	
Balance of STIP County Share, Imperial	
Total County Share, June 30, 2019	40,412
Total Now Programmed or Voted Since July 1, 2018	44,596
Unprogrammed Share Balance	0
Share Balance Advanced or Overdrawn	4,184
Proposed New Programming	294
Minimum	0
Target	3,195
Maximum	11,062
Under (Over) Target	2,901

						nyo												
								Projec	ct Totals	by Fisca	l Year			Projec	t Totals	by Comp	onent	
ncy Rte	PPNC	Project	Ext	Del.	Voted	Total	Prior	20-21				24-25	R/W				R/W Sup	Con Sup
wav Proiects:																		
	4040	Dispuise assumentation and assuitation			D 10	400	400	0	0	0				400	0	0	0	_
LTC		Planning, programming, and monitoring	A 40		Dec-18	100	100		0	0	0	0	0	100			0	- 0
op loc		Paiute Reservation, Seibu to School bike path (ext 6-18)	Apr-19		May-19	480	480	0	0	0	0	0	0	480	0	0	0	0
		Freeman Gulch wideng, Seg 1 (w/Mono)(RW CCA 6-19)			close	-387	-387	0	0	0	0	0	-325	0	0	0	-62	0
County loc		, , ,			Oct-19	1,369	0	0	1,369	0	0	0	0	1,369	0	0	0	
LTC		Planning, programming, and monitoring			Dec-19	100	100	0	0	0	0	0	0	100	0	0	0	0
County loc		,				61	0	61	0	0	0	0	0	0	61	0	0	0
op loc		East Line Street Bridge, replacement				191	0	191	0	0	0	0	0	0	191	0	0	0
rans 395	170	Olancha-Cartago 4-lane expressway (RIP 25%)				41,487	17,992	0	23,495	0	0	0	9,920	20,795	3,748	2,924	1,400	2,700
LTC	1010	Planning, programming, and monitoring				555	0	185	185	185	0	0	0	555	0	0	0	0
		Subtotal, Highway Projects				43,956	18,285	437	25,049	185	0	0	9,595	23,399	4,000	2,924	1,338	2,700
Total	l Progr	ammed or Voted since July 1, 2018				43,956												
PRO	POSED	D 2020 PROGRAMMING																
way Project Proj	posals																	
op loc	2658	East Line Street Bridge, replacement				-191	0	-191	0	0	0	0	0	0	-191	0	0	0
op loc		East Line Street Bridge, replacement				319	0	191	0	128	0	0	0	0	191	128	0	0
County loc						-61	0	-61	0	0	0	0	0	0	-61	0	0	0
County loc	2659	Lone Pine Town Streets, rehabilitation				300	0	61	0	239	0	0	0	0	61	239	0	0
LTC	1010	Planning, programming, and monitoring				-555	0	-185	-185	-185	0	0	0	-555	0	0	0	0
LTC		Planning, programming, and monitoring				785	0	156	157	157	157	158	0	785	0	0	0	0
		Subtotal, Highway Proposals				597	0	-29	-28	339	157	158	0	230	0	367	0	0
		, , , , , , , , , , , , , , , , , , , ,											-					
Total	Propo	sed 2020 STIP Programming				597												
Total	l Propo	sed 2020 STIP Programming				597												

Notes: RTIP adopted on 12/12/19	
Proposal above Target	
Balance of STIP County Share, Inyo	
Total County Share, June 30, 2019	24,519
Total Now Programmed or Voted Since July 1, 2018	43,956
Unprogrammed Share Balance	(
Share Balance Advanced or Overdrawn	19,437
Proposed New Programming	597
Minimum	(
Target	(
Maximum	(
Under (Over) Target	(597)

						ł	(ern												
									Proje	ct Totals	by Fisca	l Year			Project	Totals b	y Comp	onent	
Agency	Rte	PPNO	Project	Ext	Del.	Voted	Total	Prior	20-21	21-22	22-23	23-24	24-25	R/W	Const	E&P	PS&E	R/W Sup	Con Sup
Highway Pro	iects:																		
Kern COG	100101	6L03	Planning, programming, and monitoring			Aug-18	199	199	0	0	0	0	0	0	199	0	0	0	0
Bakersfield	loc		Rt 58-Westside Parkway Connector-Ph1 (18S-07)			delete	0	0	0	0	0	0	0	0	0	0	0	0	0
Caltrans	14		Freeman Gulch widng-Sgmt 1 (RIP 40%)(RW CCA 6-19)			close	3.974	3.974	0	0	0	0	0	2,498	0	0	1,000	476	0
Bakersfield			AB 3090 Reimbursement (Westside Pkwy-Ph1)(18S-07)			Jun-19	6.321	6.321	0	0	0	0	0	0	6,321	0	0	0	0
Modesto	loc		Rt 132 Expressway, Phase 1 (in Modesto)			Jun-19	3,500	3,500	0	0	0	0	0	0	3,500	0	0	0	0
Caltrans	46		Wasco-Jumper Av, 4 lane, env (1/27/20 email)			close	2,070	2,070	0	0	0	0	0	0	0	2,070	0	0	0
Caltrans	58		Tehachapi Dennison Rd interchange (1/27/20 email)			close	1,636	1,636	0	0	0	0	0	0	0	648	988	0	0
Caltrans	14		Freeman Gulch widening-Segment 2 (RIP 40%)				1.960	1.960	0	0	0	0	0	0	0	0	1,960	0	0
Caltrans			Widen to 4 lanes, Seg 4B, Browns Material-e/o Lost Hills Rd				2,400	0	2,400	0	0	0	0	960	0	0	1,100	340	0
Caltrans	395		Olancha-Cartago 4-lane expressway (RIP 10%)				13,793	4,498	0	9,295	0	0	0	2,480	8,310	937	731	350	985
Bakersfield	cash	3705B	AB 3090 Reimbursement (Westside Pkwy-Ph1)(18S-07)				56,890	0	18,963	18,964	18,963	0	0	0	56,890	0	0	0	0
Bakersfield			Rt 58-Westside Parkway Connector Interchange-Ph2				30,000	0	,		30,000	0	0	0	30,000	0	0	0	0
Kern COG			Planning, programming, and monitoring				750	0	250	250	250	0	0	0	750	0	0	0	0
			3,1 3 3,																
			Subtotal, Highway Projects				123,493	24,158	21,613	28,509	49,213	0	0	5,938	105,970	3,655	5,779	1,166	985
			, , ,				,		,	,	,			,	,			,	
	Total	Progra	mmed or Voted since July 1, 2018				123,493												
			• •				,												
	PRO	POSED	2020 PROGRAMMING																
Highway Pro	iect Pro	nosals.																	
Bakersfield			Rt 58-Westside Parkway Connector Interchange-Ph2			delete	-30,000	0	0	0	-30,000	0	0	0	-30,000	0	0	0	0
Caltrans			Widen to 4 lanes, Seq 4B, Browns Material-e/o Lost Hills Rd			GOIOLO	-2.400	0			0	0	0	-960	0	0	-1.100	-340	0
Caltrans			Widen to 4 lanes, Pavilion-e/o Lost Hills Rd, Seq 4B				5,400	1.300	4.100		0	0	0	960	3,500	0	0	340	600
Caltrans			Widen 4 Ins, Browns Material-Farnsworth, Seg 4C (SB1)			NEW	27,000	0	700		26,300	0	0	100	20,900	0	500	100	5,400
Kern COG	10		Planning, programming, and monitoring			.,,,	-750	0			-250	0	0	0	-750	0	0	0	0, 100
Kern COG			Planning, programming, and monitoring				1,500	0			300	300	300	0	1,500	0	0	0	0
		3200	ag, p. og.ag, and monitoring				.,000		000	000	000	000	000		.,000	-			
			Subtotal, Highway Proposals				750	1,300	2,450	50	-3,650	300	300	100	-4,850	0	-600	100	6,000
			L COCC CTID D				750												
	Iotal	Propos	sed 2020 STIP Programming				750												

Notes:	
RTIP adopted on 11/21/19	
PPNO 3386D - Cannot change prior year programming, adding CON	
PPNO 3386E - Uncommitted funds, will seek SB1 Funding	
·	
Balance of STIP County Share, Kern	
Total County Share, June 30, 2019	106,546
Total Now Programmed or Voted Since July 1, 2018	123,493
Unprogrammed Share Balance	0
Share Balance Advanced or Overdrawn	16,947
Proposed New Programming	750
Minimum	0
Target	0
Maximum	21,166
Under (Over) Target	(750)

					K	ings	3											
								Projec	t Totals	by Fisca	l Year			Projec	t Totals	by Com	onent	
Agency	Rte	PPNO	Project	Ext Del.	Voted	Total	Prior			22-23		24-25	R/W	Const				Con Sur
Highway Pr	ojects:																	
KCAG		6L04	Planning, programming, and monitoring		Jun-19	298	298	0	0	0	0	0	0	298	0	0	0	(
			Subtotal, Highway Projects			298	298	0	0	0	0	0	0	298	0	0	0	C
	Total	Progra	mmed or Voted since July 1, 2018			298												
	PROF	POSED	2020 PROGRAMMING															
Highway Pr	oject Prop	osals:																
KCAG		6L04	Planning, programming, and monitoring			75	0	0	0	0	75	0	0	75	0	0	0	(
			Subtotal, Highway Proposals			75	0	0	0	0	75	0	0	75	0	0	0	
	Total	Propos	sed 2020 STIP Programming			75												

Notes:	
RTIP adopted on 12/4/19	
Proposing PPM only in 23-24	
Balance of STIP County Share, Kings	
Total County Share, June 30, 2019	(11,184)
Total Now Programmed or Voted Since July 1, 2018	298
Unprogrammed Share Balance	0
Share Balance Advanced or Overdrawn	11,482
Proposed New Programming	75
Minimum	0
Target	0
Maximum	0
Under (Over) Target	(75)

						L	.ake	!											
									Projec	t Totals	by Fisca	l Year			Projec	t Totals I	by Comp	onent	
Agency	Rte	PPNO	Project	Ext	Del.	Voted	Total	Prior				23-24	24-25	R/W			PS&E		Con Sup
Highway Proje	cts:																		
Lake CCAPC	<u> </u>	3002P	Planning, programming, and monitoring	SB 184		Aug-18	35	35	0	0	0	0	0	0	35	0	0	0	0
Caltrans	29		Widen to 4 lanes, Rt 281-Rt 175, Seg 2C (RIP)(SHOPP)			Jun-19	15,441	15.441	0	0	0	0	0	2,229	11.313	0	750	150	999
Caltrans			Widen to 4 lanes, Sgmt 2C-Mitigation (RIP)(split 6-19)			Jun-19	189	189	0	0	0	0	0	2	132	0	0	0	55
Lake CCAPC			Planning, programming, and monitoring	SB 184		Aug-19	40	40	0	0	0	0	0	0	40	0	0	0	0
Caltrans	29		Expressway-Segment 2B (RIP)				900	900	0	0	0	0	0	0	0	0	900	0	0
Caltrans	29		Expressway-Segment 2A (RIP)				900	900	0	0	0	0	0	0	0	0	900	0	0
Lakeport	loc		Lakeport Blvd and S. Main St, improve intersection	SOF			965	71	0	194	700	0	0	106	700	71	88	0	0
Clearlake	loc		Dam Rd/Dam Rd Extension, roundabout				1,344	0	211	563	570	0	0	570	0	211	563	0	0
Lake County	loc	3032R	S. Main St, Lakeport-Rt 175, widen, bike (demo)(18S-18)				4.369	0	4,369	0	0	0	0	0	4,369	0	0	0	0
Lake County			Soda Bay Rd, Rt 175-Manning Crk, widen, bike (demo)(16S-06)				662	0	662	0	0	0	0	0	662	0	0	0	0
Lake CCAPC			Planning, programming, and monitoring				139	0	46	46	47	0	0	0	139	0	0	0	0
			J. J																
			Subtotal, Highway Projects				24,984	17,576	5,288	803	1,317	0	0	2,907	17,390	282	3,201	150	1,054
																	·		
	Tota	Progra	mmed or Voted since July 1, 2018				24,984												
	DDO	DOSED	2020 PROGRAMMING																
	PRU	PUSED	2020 PROGRAMIMING																
Highway Proje	ct Pro	posals:																	
Lake County	loc	3032R	S. Main St, Lakeport-Rt 175, widen, bike (demo)(18S-18)				-4,369	0	-4,369	0	0	0	0	0	-4,369	0	0	0	0
Lake County	loc	3032R	S. Main St, Lakeport-Rt 175, widen, bike (demo)(18S-18)				4,369	0	0	4,369	0	0	0	0	4,369	0	0	0	0
Lake County	loc	3033R	Soda Bay Rd, Rt 175-Manning Crk, widen, bike (demo)(16S-06)				-662	0	-662	0	0	0	0	0	-662	0	0	0	0
Lake County	loc	3033R	Soda Bay Rd, Rt 175-Manning Crk, widen, bike (demo)(16S-06)				662	0	0	662	0	0	0	0	662	0	0	0	0
Lake CCAPC		3002P	Planning, programming, and monitoring				-139	0	-46	-46	-47	0	0	0	-139	0	0	0	0
Lake CCAPC		3002P	Planning, programming, and monitoring				247	0	46	56	47	48	50	0	247	0	0	0	0
			Subtotal, Highway Proposals				108	0	-5,031	5,041	0	48	50	0	108	0	0	0	0
							100	0	0,001	0,011	- 0	-13	- 55	- 0	100	- 0	U		
	Tota	Propos	sed 2020 STIP Programming				108												

Notes:	
RTIP adopted on 12/11/19	
, '	
Balance of STIP County Share, Lake	
Total County Share, June 30, 2019	23,731
Total Now Programmed or Voted Since July 1, 2018	24,984
Unprogrammed Share Balance	0
Share Balance Advanced or Overdrawn	1,253
Proposed New Programming	108
Minimum	0
Target	189
Maximum	2,118
Under (Over) Target	81

					Lá	asse	n											
								Projec	t Totals	by Fisca	l Year			Projec	t Totals	by Comp	onent	
Agency	Rte	PPNO	Project	Ext D	el. Voted	Total	Prior	20-21	21-22	22-23	23-24	24-25	R/W	Const	E&P	PS&E	R/W Sup	Con Su
Highway Projec	ts:																	
Lassen LTC		2124	Planning, programming, and monitoring		Aug-18	110	110	0	0	0	0	0	0	110	0	0	0	
Lassen County	loc 2		Skyline Rd Extension, Rt 139-Rt 36 east, Phase 2		Aug-18	6,800	6,800	0	0	0	0	0	0	6,800	0	0	0	(
Lassen County	loc :	2121A	Skyline Rd Extn, Rt 139-Rt 36 east, Ph2 (supplemental)		Dec-18	1,550	1,550	0	0	0	0	0	0	1,550	0	0	0	- 1
Susanville	loc	2515	City street rehab (SC4)		Mar-19	955	955	0	0	0	0	0	0	955	0	0	0	1
Susanville	loc	2516	City street rehab (SC5)		Mar-19	956	956	0	0	0	0	0	0	956	0	0	0	1
Susanville	loc	2561	City street rehab (FD)		May-19	80	80	0	0	0	0	0	0	0	0	80	0	- 1
Lassen County	loc	2564	Center Rd, Rt 395-Johnstonville Rd, reconstruct			3,375	0	3,375	0	0	0	0	0	3,375	0	0	0	- 1
Susanville	loc	2480	Riverside Dr, reconstruction/Class I ped/bike lane			450	0	450	0	0	0	0	400	0	0	50	0	1
Susanville	loc		City street rehab (FD)			2,167	0	2,167	0	0	0	0	0	2,167	0	0	0	1
Susanville	loc	3492	Rt 36, Johnstonville-Riverside, Southeast Gateway ped			161	0	161	0	0	0	0	161	0	0	0	0	
Lassen County	loc	2356	County Rehab B (Pumpkin Center, Ash Valley Rds)			2,225	0	2,225	0	0	0	0	0	2,225	0	0	0	1
Lassen County	loc	2261	Janesville Main St, bike path and rehab			75	0	75	0	0	0	0	0	0	0	75	0	1
Lassen LTC		2124	Planning, programming, and monitoring			256	0	111	111	34	0	0	0	256	0	0	0	
			Subtotal, Highway Projects			19,160	10,451	8,564	111	34	0	0	561	18,394	0	205	0	
	Total	Progra	mmed or Voted since July 1, 2018			19,160												

						La	sse	n											
									Projec	t Totals	by Fisca	l Year			Projec	t Totals	by Com	onent	
Agency	Rte	PPNO	Project	Ext	Del.	Voted	Total	Prior	20-21		22-23	23-24	24-25	R/W				R/W Sup	Con Sur
	PROF	OSED	2020 PROGRAMMING																
Highway Projec	t Prop																		
Susanville	loc		Riverside Dr, reconstruction/Class I ped/bike lane				-450	0	-450	0	0	0	0	-400	0	0	-50	0	
Susanville	loc		Riverside Dr, reconstruction/Class I ped/bike lane				350	0	50	0	300	0	0	50	0	0	300	0	
Susanville	loc		City street rehab (FD)				-2,167	0	-2,167	0	0	0	0	0	-2,167	0	0		
Susanville	loc		City street rehab (FD)				2,817	0	2,817	0	0	0	0	0	2,777	0	40	0	_
Susanville	loc		Rt 36, Johnstonville-Riverside, Southeast Gateway ped				-161	0	-161	0	0	0	0	-161	0	0	0	-	
Susanville	loc		Rt 36, Johnstonville-Riverside, Southeast Gateway ped				2,438	0	161	2,277	0	0	0	161	2,277	0	0	0	
Lassen County	loc		County Rehab B (Pumpkin Center, Ash Valley Rds)				-2,225	0	-2,225	0	0	0	0	0	-2,225	0	0		
Lassen County	loc		County Rehab B (Pumpkin Center, Ash Valley Rds)				2,556	0	2,556	0	0	0	0	0	2,556	0	0	0	
Lassen County	loc		Janesville Main St, bike path and rehab				-75	0	-75	0	0	0	0	0	0	0	-75	0	
Lassen County	loc		Janesville Main St, bike path and rehab				75	0	0	75	0	0	0	0	0	0	75	0	
Lassen County	loc		Beaver Creek Bridge 7C-82 (HBP match), replace			NEW	254	0	0	0	254	0	0	0	254	0	0	0	C
Lassen County	loc		County Rehab D, on CR 301, Rt 395-Honey Girl			NEW	1,550	0	0	0	0	1,550	0	0	1,550	0	0	0	C
Lassen County	loc		County Rehab E, on CR 301, Mapes Lane-Rt 395			NEW	1,550	0	0	0	0	0	1,550	0	1,550	0	0	0	C
Lassen LTC		2124	Planning, programming, and monitoring			delete	-256	0	-111	-111	-34	0	0	0	-256	0	0	0	0
			Subtotal, Highway Proposals				6,256	0	395	2,241	520	1,550	1,550	-350	6,316	0	290	0	С
	Total	Propos	sed 2020 STIP Programming				6,256												

Notes:	
RTIP adopted on 12/9/19	
PPNO 2561 - Cannot program funds to a component already allocated	
PPNO 2124 - Deleting all PPM	
Balance of STIP County Share, Lassen	
Total County Share, June 30, 2019	23,151
Total Now Programmed or Voted Since July 1, 2018	19,160
Unprogrammed Share Balance	3,991
Share Balance Advanced or Overdrawn	0
Proposed New Programming	6,256
Minimum	4,907
Target	6,356
Maximum	9,180
Under (Over) Target	100

					Los	Ang	gele	S										
								Pro	ect Totals	by Fiscal	Year			Project	Totals b	y Comp	onent	
Agency	Rte PPNC	Project	Ext	Del.	Voted	Total	Prior	20-21	21-22	22-23	23-24	24-25	R/W				R/W Sup	Con Sup
Highway Proje	ects:																	
LACMTA	9001	Planning, programming, and monitoring			Mar-19	2,309	2,309	0	0	0	0	0	0	2,309	0	0	0	0
LACMTA	loc 5388	Rt 91 WB, Shoemaker Ave-Rt 605 IC (APDE)(TCEP)			Mar-19	9,000	9,000	0	0	0	0	0	0	0	0	9,000	0	0
Caltrans	5 2808A	Carmenita Rd interchange (RIP)(TCRP)(SLPP)(RW CCA 6-19)			close	35,294	35,294	0	0	0	0	0	25,214	0	0	0	10,080	0
Caltrans	710 219N	South Pasadena, Rt 10-Rt 210, freeway				3,803	3,803	0	0	0	0	0	3,803	0	0	0	0	0
Caltrans	138 4356	Widen 4-lanes, Segment 6, 87th St E-96th St E (18S-01)				4,500	4,500	0	0	0	0	0	4,500	0	0	0	0	0
Long Beach	loc 4071	Rt 710 S.Early Action-replace Shoemaker Br (APDE)(ext 6-19)	Jun-20			14,000	14,000	0	0	0	0	0	0	0	0	14,000	0	0
Caltrans	71 2741N	Convert to 8-lane fwy, Rt 10-Mission Rd, HOV+mixed-flow (TCEP)				20,000	0	0	20,000	0	0	0	0	5,000	0	0	0	15,000
Caltrans	138 4353	Widen 4-lanes, Segment 4, 72nd St E-77th St E				39,950	20,950	0	19,000	0	0	0	9,000	15,000	0	5,250	6,700	4,000
Caltrans	138 4357	Widen 4-lanes, Segment 13, 190th St E-Rt 18				80,500	9,500	4,000	0	67,000	0	0	9,500	55,000	0	4,000	0	12,000
LACMTA	loc 4451	Rt 405/Crenshaw Blvd, ramp improvement				12,000	0	0	0	12,000	0	0	0	0	0	0	0	12,000
LACMTA	loc 4624	Rt 605/5 Interchange improvements (APDE)				18,170	0	18,170	0	0	0	0	0	0	0	18,170	0	C
LACMTA	loc 4356A	AB 3090 Replacement Project (18S-01)				19,750	0	19,750	0	0	0	0	0	19,750	0	0	0	C
LACMTA	9001	Planning, programming, and monitoring				14,314	2,308	4,002	4,002	4,002	0	0	0	14,314	0	0	0	0
		Subtotal, Highway Projects				273,590	101,664	45,922	43,002	83,002	0	0	52,017	111,373	0	50,420	16,780	43,000
Rail and Trans	sit Projects:																	
LACMTA	cash 4027A	AB 3090 reimbursement (12S-015)			Aug-18	17,200	17,200	0	0	0	0	0	0	17,200	0	0	0	0
LACMTA	rail 4025	Light rail vehicles (78 plus 39 w/option)			Mar-19	26,200	26,200	0	0	0	0	0	0	26,200	0	0	0	0
LACMTA	cash 4027A	AB 3090 reimbursement (12S-015)			Aug-19	10,320	10,320	0	0	0	0	0	0	10,320	0	0	0	0
LACMTA	rail 4025	Light rail vehicles (78 plus 39 w/option)			-	54,500	26,700	27,800	0	0	0	0	0	54,500	0	0	0	0
LACMTA	rail 4296	East San Fernando Valley North-South Transit (D/B)(TIRCP)				202,139	0	34,630	0	167,509	0	0	34,630	167,509	0	0	0	0
LACMTA	rail 5430	Bus Acquisition #1, 305 standard buses (18S-17)				30,246	0	30,246	0	0	0	0	0	30,246	0	0	0	0
LACMTA	rail 5431	Bus Acquisition #2, 305 standard buses				17,096	0	0	0	17,096	0	0	0	17,096	0	0	0	0
		Subtotal, Rail & Transit Projects				357,701	80,420	92,676	0	184,605	0	0	34,630	323,071	0	0	0	0
	Total Dus					624 204	,			,			,					
	iotal Progr	ammed or Voted since July 1, 2018				631,291												

						Los	Ang	gele	S										
									Proj	ect Totals	by Fiscal	Year			Project	Totals b	y Compo	onent	
Agency	Rte	PPNO	Project	Ext	Del.	Voted	Total	Prior	20-21	21-22		23-24	24-25	R/W		E&P		R/W Sup	Con Sur
	PROP	OSED	2020 PROGRAMMING																
	FIXOF	OSLD	2020 FROGRAMMING																
Highway Pro	iect Prop	osals:																	
Caltrans	138		Widen 4-lanes, Segment 4, 72nd St E-77th St E				-39.950	-20,950	0	-19.000	0	0	0	-9.000	-15.000	0	-5,250	-6.700	-4.000
Caltrans	138		Widen 4-lanes, Segment 4, 72nd St E-77th St E				58,350	20,950	17,400	20,000	0	0	0	26,400	16,000	0			4,000
Caltrans	138	4357					-80,500	-9,500	-4,000	0	-67,000	0	0	-9,500	-55,000	0			-12,000
Caltrans	138	4357	Widen 4-lanes, Segment 13, 190th St E-213 St E				62,100	9,500	12,300	0	40,300	0	0	17,800	33,500	0	4,000	0	6,800
LACMTA	loc	4451	Rt 405/Crenshaw Blvd, ramp improvement				-12,000	0	0	0	-12,000	0	0	0	0	0	0	0	-12,000
LACMTA	loc	4451	Rt 405/Crenshaw Blvd, ramp improvement				12,000	0	12,000	0	0	0	0	0	0	0	0	0	12,000
LACMTA	loc	4624	Rt 605/5 Interchange improvements (APDE)				-18,170	0	-18,170	0	0	0	0	0	0	0	-18,170	0	(
LACMTA	loc	4624	Rt 605/5 Interchange improvements				18,170	0	0	18,170	0	0	0	0	0	0	18,170	0	(
LACMTA		9001	Planning, programming, and monitoring				-12,006	0	-4,002	-4,002	-4,002	0	0	0	-12,006	0	0	0	C
LACMTA		9001	Planning, programming, and monitoring				17,101	0	4,002	4,002	2,836	2,836	3,425	0	17,101	0	0	0	С
			Subtotal, Highway Proposals				5,095	0	19,530	19,170	-39,866	2,836	3,425	25,700	-15,405	0	0	0	-5,200
Rail and Trai	sit Proje	ct Pron	osals:															\vdash	
LACMTA			AB 3090 Replacement Project (18S-01)			to 5737	-19,750	0	-19,750	0	0	0	0	0	-19,750	0	0	0	(
LACMTA	loc		Buses and Infrastructure, 100 ZEBs, Project# 1	Replcmt		NEW	19,132	0	0	19,132	0	0	0	0	,	0	0	0	(
LACMTA	rail		Bus Acquisition #1, 305 standard buses (18S-17)				-30,246	0	-30,246	0	0	0	0	0	,	0	0	0	(
LACMTA	rail		Bus Acquisition #1, 40 ZEBs				30,864	0	30,864	0	0	0	0	0	30,864	0	0	0	(
LACMTA	rail	5431	Bus Acquisition #2, 305 standard buses				-17,096	0	0	0	-17,096	0	0	0	-17,096	0	0	0	(
LACMTA	rail	5431	Bus Acquisition #2, 80 ZEBs				17,096	0	0	0	17,096	0	0	0	17,096	0	0	0	(
LACMTA	loc	5738	Buses and Infrastructure, 100 ZEBs, Proj#2 (Tier II)			NEW	41,249	0	0	0	0	41,249	0	0	41,249	0	0	0	С
			Subtotal, Rail and Transit Proposals				41,249	0	-19,132	19,132	0	41,249	0	0	41,249	0	0	0	C
	Total	Propos	sed 2020 STIP Programming				46,344												
	Notoo																		

Notes:					
RTIP adopte	ed on 10/24/19				
	 Project identified for AB 3090 Replacement (4356) 	A) for red	uced cos	st	
Proposal is	to the Maximum Target				
Balance of	STIP County Share, Los Angeles				
	Total County Share, June 30, 2019				444,337
	Total Now Programmed or Voted Since July 1, 2018				631,291
	Unprogrammed Share Balance				0
	Share Balance Advanced or Overdrawn				186,954
Proposed No	ew Programming				46,344
	Minimum				0
	Target				0
	Maximum				46,344
Under (Over) Target				(46,344)

					Ma	ader	a											
								Projec	t Totals	by Fisca	l Year			Projec	t Totals I	by Com	ponent	
Agency	Rte PPNO	Project	Ext	Del.	Voted	Total	Prior	20-21		22-23		24-25	R/W		E&P			Con Su
Highway Proje	ects:																	
Caltrans	99 5335	Madera, Av 12-Av 17, widen 6 lns (Rt99) (incr 10-18 vote)			close	1,858	1,858	0	0	0	0	0	0	0	0	1,858	0	(
Madera CTC	6L05	Planning, programming, and monitoring			May-19	120	120	0	0	0	0	0	0	120	0	0	0	(
Madera CTC	6L05	Planning, programming, and monitoring				276	0	93	92	91	0	0	0	276	0	0	0	(
		Subtotal, Highway Projects				2,254	1,978	93	92	91	0	0	0	396	0	1,858	0	(
	Total Progra	ammed or Voted since July 1, 2018				2,254												
	PROPOSED	2020 PROGRAMMING																
Highway Proje	ct Proposals:																	
Madera CTC	6L05	Planning, programming, and monitoring				-276	0	-93	-92	-91	0	0	0		0	0	0	(
Madera CTC	6L05	Planning, programming, and monitoring				392	0	79	78	78	78	79	0	392	0	0	0	(
		Subtotal, Highway Proposals				116	0	-14	-14	-13	78	79	0	116	0	0	0	(
	Total Propo	sed 2020 STIP Programming				116												
		2020 PROGRAMMING - By Region in ITIP																
Regional Prope																		
Caltrans	99 6297	South Madera 6 Lane				6,400	0	0	6,400	0	0	0	0	0	0	6,400	0	(
		Subtotal, Regional Proposals for ITIP Funding				6,400	0	0	6,400	0	0	0	0	0	0	6,400	0	(

Notes: RTIP adopted on 11/20/19 PPNO 6297 - Project proposed for ITIP funding, project is included in the ITIF	,
Balance of STIP County Share, Madera	
Total County Share, June 30, 2019	(6,476)
Total Now Programmed or Voted Since July 1, 2018	2,254
Unprogrammed Share Balance	0
Share Balance Advanced or Overdrawn	8,730
Proposed New Programming	116
Minimum	0
Target	0
Maximum	0
Under (Over) Target	(116)

						M	arin)											
									Projec	t Totals	by Fisca	l Year			Projec	t Totals	by Comp	onent	
Agency	Rte	PPNO	Project	Ext	Del.	Voted	Total	Prior	20-21		22-23		24-25	R/W	Const	E&P	PS&E	R/W Sup	Con Sup
Highway Pro	jects:																		
MTC		2127	Planning, programming, and monitoring	SB 184		Aug-18	26	26	0	0	0	0	0	0	26	0	0	0	0
TA Marin		2127C	Planning, programming, and monitoring				287	0	287	0	0	0	0	0	287	0	0	0	0
MTC		2127	Planning, programming, and monitoring				87	0	28	29	30	0	0	0	87	0	0	0	0
			Subtotal, Highway Projects				400	26	315	29	30	0	0	0	400	0	0	0	0
	Total	Progra	mmed or Voted since July 1, 2018				400												
	PRO	POSED	2020 PROGRAMMING																
Highway Pro	ioct Pro	oneale:																	
TA Marin	Ject F 10		Planning, programming, and monitoring				-287	0	-287	0	0	0	0	0	-287	0	0	0	0
TA Marin			Planning, programming, and monitoring				379	0	305	0	0	0	74	0	379	0	0	-	
MTC		2127	Planning, programming, and monitoring				-87	0	-28	-29	-30	0	0	0	-87	0	0	-	
MTC		2127	Planning, programming, and monitoring				150	0	28	29	30	31	32	0	150	0	0		
			Subtotal, Highway Proposals				155	0	18	0	0	31	106	0	155	0	0	0	0
	Total	Propos	sed 2020 STIP Programming				155												

Notes:		
RTIP adopted on 12/18/19		
Delegation of OTID County Objects Marks		
Balance of STIP County Share, Marin		
Total County Share, June 30, 2019		(24,937)
Total Now Programmed or Voted Since July 1, 2018		400
Unprogrammed Share Balance		0
Share Balance Advanced or Overdrawn		25,337
Proposed New Programming		155
Minimum		0
Target		0
Maximum		0
Under (Over) Target		(155)

Project Ben Hur Rd, PM 15.00-18.50, reconstruction Planning, programming, and monitoring Triangle Rd, PM 11.8-14.11, rehab	Ext	Del.	Voted	Total	Nariposa Project Totals by Fiscal Year Project Totals by Fiscal Year Project Totals by Component Agency Rte PPNO Project														
Ben Hur Rd, PM 15.00-18.50, reconstruction Planning, programming, and monitoring	Ext	Del.	Voted	Total								Projec	เาบเสเริเ	Jy Comp	onent				
Planning, programming, and monitoring					Prior	20-21	21-22	22-23	23-24	24-25	R/W					Con Sup			
Planning, programming, and monitoring																			
Planning, programming, and monitoring Triangle Rd, PM 11 8-14 11, rehab			May-19	25	25	0	0	0	0	0	0	0	0	25	0	0			
Triangle Rd PM 11 8-14 11 rehab			Jun-19	35	35	0	0	0	0	0	0	35	0	0	0	0			
mangio na, i w i i.o-i+.ii, ionab				856	25	831	0	0	0	0	0	831	0	25	0	0			
Ben Hur Rd, PM 15.00-18.50, reconstruction				1,090	1,090	0	0	0	0	0	0	1,090	0	0	0	0			
Merced Falls Rd, Phase I, PM 10.00-12.50, rehab				930	0	0	25	905	0	0	0	905	0	25	0	0			
Planning, programming, and monitoring				105	0	35	35	35	0	0	0	105	0	0	0	0			
Subtotal, Highway Projects				3,041	1,175	866	60	940	0	0	0	2,966	0	75	0	0			
mmed or Voted since July 1, 2018				3,041															
2020 PROGRAMMING																			
Subtotal, Highway Proposals				0	0	0	0	0	0	0	0	0	0	0	0	0			
osals:																			
Subtotal, Rail and Transit Proposals				0	0	0	0	0	0	0	0	0	0	0	0	0			
ed 2020 STIP Programming				0															
2	Subtotal, Highway Proposals Subtotal, Rail and Transit Proposals	Subtotal, Highway Proposals Desals: Subtotal, Rail and Transit Proposals	Subtotal, Highway Proposals Desals: Subtotal, Rail and Transit Proposals	Subtotal, Highway Proposals Desals: Subtotal, Rail and Transit Proposals	Subtotal, Highway Proposals Osals: Subtotal, Rail and Transit Proposals O	Subtotal, Highway Proposals Desals: Subtotal, Rail and Transit Proposals O O	Subtotal, Highway Proposals O 0 0 Osals: Subtotal, Rail and Transit Proposals O 0 0	Subtotal, Highway Proposals Subtotal, Rail and Transit Proposals 0 0 0 0 0 0	Subtotal, Highway Proposals O 0 0 0 0 Osals: Subtotal, Rail and Transit Proposals O 0 0 0 0	Subtotal, Highway Proposals O O O O O O Desals: Subtotal, Rail and Transit Proposals O O O O O O O	Subtotal, Highway Proposals O O O O O O O O O O O O O O O O O O O	Subtotal, Highway Proposals O O O O O O O O O O O O O O O O O O O	Subtotal, Highway Proposals Subtotal, Rail and Transit Proposals 0 0 0 0 0 0 0 0 0 0 0 0 0 0 0 0 0 0 0	Subtotal, Highway Proposals	Subtotal, Highway Proposals	Color Colo			

Notes:	
Did not submit an RTIP	
Balance of STIP County Share, Mariposa	
Total County Share, June 30, 2019	6,670
Total Now Programmed or Voted Since July 1, 2018	3,041
Unprogrammed Share Balance	3,629
Share Balance Advanced or Overdrawn	0
Proposed New Programming	0
Minimum	3,906
Target	4,499
Maximum	5,654
Under (Over) Target	4,499

						Men	doci	no											
									Projec	t Totals	by Fisca	l Year			Projec	t Totals I	oy Com	ponent	
Agency	Rte	PPNO	Project	Ext	Del.	Voted	Total	Prior	20-21	21-22	22-23	23-24	24-25	R/W	Const	E&P	PS&E	R/W Sup	Con Su
Highway Proje	cts:																		
MCOG		4002P	Planning, programming, and monitoring	SB 184		Aug-18	89	89	0	0	0	0	0	0	89	0	0	0	
Caltrans	101			05 .0.		close	-3	-3	0	0	0	0	0	-3	0	0	0		
Ukiah	loc		Ukiah Downtown Streetscape imprvmnts-Ph1 (ext 6-18)	Jun-19		Jun-19	1,155	1,155	0	0	0	0	0	0	1,155	0	0		
MCOG			Planning, programming, and monitoring	SB 184		Aug-19	90	90	0	0	0	0	0	0	90	0	0		
Ukiah	loc		Gobbi St/Waugh Ln intersection,signal (ext 6-19)	Jun-20		Aug-13	532	532	0	0	0	0	0	0	532	0	0		
Mendocino Co			East Side Potter Valley Rd, rehab, Ph1 (14S-14)	oun zo			3,150	3,150	0	0	0	0	0	0	3,150	0	0		
Ft Bragg	loc		Rt 1 (Main St), bike & ped access improvements	SOF			1,485	45	110	1,330	0	0	0	0	1,330	45	110		
Mendocino Co	loc		N. State St, Rt 101-Ford, intersection improvements, Ph1	001			468	0	132	336	0	0	0	0	0	132	336		
Ukiah	loc		Low Gap Rd/N. Bush St intersection, roundabout				115	0	5	110	0	0	0	25	0	5	85		
Ukiah	loc		Ukiah Downtown Streetscape improvements (Ph2)				1,369	0	1,369	0	0	0	0	0	1,369	0	0.0	0	
Caltrans	1		Gualala Downtown Streetscape Improvements (FIZ)				915	915	0	0	0	0	0	0	0	340	575	-	
MCOG	- 1		Planning, programming, and monitoring				298	913	99	99	100	0	0	0	298	0	0		
IVICOG		40026	Flaming, programming, and monitoring				290	U	99	99	100	U	U	U	290	U	0	0	
			Subtotal, Highway Projects				9,663	5,973	1,715	1,875	100	0	0	22	8,013	522	1,106	0	-
	Total	Progra	mmed or Voted since July 1, 2018				9.663												
	Total	riogia	Timing of Voted emice early 1, 2010				0,000												
	PROF	OSED	2020 PROGRAMMING																
Highway Proje	-4 Duan																		
Mendocino Co			N. Otata Ot. Dt. 404 Familiantona atian immunosata Dt. 4				-468	0	-132	220	0	0	0	0	0	-132	-336	0	
	loc		N. State St, Rt 101-Ford, intersection improvements, Ph1				700	0		-336 336	0	0	0	232	0		336		
Mendocino Co	loc		N. State St, Rt 101-Ford, intersection improvements, Ph1					-	132		232	0	-		0	132			
<mark>Ukiah</mark> Ukiah	loc		Low Gap Rd/N. Bush St intersection, roundabout				-115 818	0	-5	-110 90	0	700	0	-25 25	703	-5 5	-85 85		
	loc		Low Gap Rd/N. Bush St intersection, roundabout					-	-	0	25 0	703	0			0			
Ukiah	loc		Ukiah Downtown Streetscape improvements (Ph2)				-1,369	0	-1,369	-	-	0		0	-1,369	0	0		
Ukiah	loc		Ukiah Downtown Streetscape improvements (Ph2)				1,369	0	0	0	1,505	0	0	0	1,369	-	0		
Caltrans	1		Gualala Downtown Streetscape Improvs (PS&E-APDE)				-915	-915	0	0	0	0	0	0	0	-340	-575		
Caltrans	1		Gualala Downtown Streetscape Improvs				1,815	915	900	0	0	0	0	390	0	340	575		
MCOG			Planning, programming, and monitoring				-298	0	-99	-99	-100	0	0	0	-298	0	0		
MCOG		4002P	Planning, programming, and monitoring				533	0	106	106	106	107	108	0	533	0	0	0	- 1
			Subtotal, Highway Proposals				2,070	0	-467	-13	1,632	810	108	622	938	0	0	510	
	Total	Propos	sed 2020 STIP Programming				2,070												
	I Otal	. ropos	Sea 2020 Othe Flogramming				2,010												

Notes:		
RTIP adopted on 12/2/19		
Balance of STIP County Share, Mendocino		
Total County Share, June 30, 2019		9,666
Total Now Programmed or Voted Since July 1, 2018		9,663
Unprogrammed Share Balance		3
Share Balance Advanced or Overdrawn		0
Proposed New Programming		2,070
Minimum		984
Target		3,134
Maximum		7,322
Under (Over) Target		1,064

						Me	erce	d											
					Project Totals by Fiscal Year							Project Totals by Component							
Agency	Rte	PPNO	Project	Ext	Del.	Voted	Total	Prior	20-21	21-22	22-23	23-24	24-25	R/W	Const	E&P	PS&E	R/W Sup	Con Sur
Highway Project	cts:																		
Caltrans	99	161A	Livingston Widening Northbound (RIP)(TCEP)			Mar-19	5,314	0	0	5,314	0	0	0	0	1,099	0	0	0	4,215
MCAG		5960	Planning, programming, and monitoring				495	0	495	0	0	0	0	0	495	0	0	0	C
			Subtotal, Highway Projects				5,809	0	495	5,314	0	0	0	0	1,594	0	0	0	4,215
	Total	Progra	mmed or Voted since July 1, 2018				5,809												
	PROP	OSED	2020 PROGRAMMING																
Highway Project	ct Prop	osals:																	
Merced County	loc :	5264C	Atwater-Merced Expwy, Green Sands-Santa Fe, Ph1B			NEW	29,670	0	0	0	0	0	29,670	0	24,170	0	0	0	5,500
MCAG		5960	Planning, programming, and monitoring				-495	0	-495	0	0	0	0	0	-495	0	0	0	C
MCAG		5960	Planning, programming, and monitoring				699	0	139	140	140	140	140	0	699	0	0	0	C
			Subtotal, Highway Proposals				29,874	0	-356	140	140	140	29,810	0	24,374	0	0	0	5,500
	Total	Propos	sed 2020 STIP Programming				29,874												

Notes: RTIP adopted on 11/21/19			
Balance of STIP County Share, Merced			
Total County Share, June 30, 2019			32,098
Total Now Programmed or Voted Since July 1, 2018	3		5,809
Unprogrammed Share Balance			26,289
Share Balance Advanced or Overdrawn			C
Proposed New Programming			29,874
Minimum			27,568
Target			30,370
Maximum			35,831
Under (Over) Target			496

						M	obc	С															
									Projec	t Totals	by Fisca	l Year		Project Totals by Component									
Agency	Rte	PPNO	Project	Ext	Del.	Voted	Total	Prior	20-21	21-22	22-23	23-24	24-25	R/W	Const	E&P	PS&E	R/W Sup	Con Sur				
Highway Projec	cts:																						
Alturas	loc	2538	East St. Modoc St-4th St. rehab			May-19	10	10	0	0	0	0	0	0	0	10	0	0	0				
Modoc Co	loc	2581	CR 111, rehabilitation (\$180 decr at vote)			Aug-19	115	115	0	0	0	0	0	0	0	115	0	0					
Alturas	loc		East St, Modoc St-4th St, rehab			Oct-19	82	82	0	0	0	0	0	0	0	0	82	0	0				
Alturas	loc	2583	4th Street, pedestrian improvements				35	35	0	0	0	0	0	0	0	35	0	0	0				
Alturas	loc	2538	East St, Modoc St-4th St, rehab				265	265	0	0	0	0	0	265	0	0	0	0	C				
Modoc Co	loc	2438	CR 55, Rt 395-CR 247A, rehab				180	0	0	75	105	0	0	0	0	75	105	0	C				
Alturas	loc	2583	4th Street, pedestrian improvements				948	0	149	799	0	0	0	80	799	0	69	0	C				
Alturas	loc	2538	East St, Modoc St-4th St, rehab				623	0	623	0	0	0	0	0	623	0	0	0	C				
Alturas	loc	2584	West 8th Street, rehabilitation				500	0	0	20	480	0	0	5	425	20	50	0	C				
Modoc Co	loc	2581	CR 111, rehabilitation				2,654	0	197	2,457	0	0	0	0	2,457	0	197	0	C				
Modoc CTC		2051	Planning, programming, and monitoring				108	0	54	54	0	0	0	0	108	0	0	0	C				
			<u> </u>																				
			Subtotal, Highway Projects				5,520	507	1,023	3,405	585	0	0	350	4,412	255	503	0	C				
	Total	Progra	mmed or Voted since July 1, 2018				5,520																
	PROF	OSED	2020 PROGRAMMING																				
Highway Project			2020 I ROGIGAMMINO																				
Alturas	loc		4th Street, pedestrian improvements			delete	-948	0	-149	-799	0	0	0	-80	-799	0	-69	0					
Alturas	loc		East St, Modoc St-4th St, rehab			40.010	-623	0	-623	0	0	0	0	0	-623	0	0						
Alturas	loc		East St, Modoc St-4th St, rehab				957	0	957	0	0	0	0	0	957	0	0	-					
Alturas	loc		West 8th Street, rehabilitation				-500	0	0	-20	-480	0	0	-5	-425	-20	-50						
Alturas	loc		West 8th Street, rehabilitation				925	0	0	105	820	0	0	5	820	5	95						
Modoc Co	loc		CR 111, rehabilitation				-2,654	0	-197	-2,457	0	0	0	0	-2,457	0	-197						
Modoc Co	loc		CR 111, rehabilitation				3,525	0	0	44	0	3,481	0	0	3,481	0	44						
Alturas	loc	2591	Court Street, Phase 1, rehab			NEW	530	0	0	40	490	0	0	0	490	1	39	0	0				
Alturas	loc		Nagle St, 4th St-8th St, rehab			NEW	53	0	0	0	53	0	0	0	0	1	52						
Alturas	loc		West C Street, rehab			NEW	683	0	0	0	80	603	0	0	603	1	79						
Modoc CTC			Planning, programming, and monitoring				-108	0	-54	-54	0	0	0	0	-108	0	0		C				
Modoc CTC			Planning, programming, and monitoring				193	0	40	40	40	34	39	0	193	0	0	-					
			Outstand Historian Boundary				0.000		00	0.404	4.000	4.440	00	00	0.400	40							
			Subtotal, Highway Proposals				2,033	0	-26	-3,101	1,003	4,118	39	-80	2,132	-12	-7	0	C				
	Total	Propos	sed 2020 STIP Programming				2,033																
	i Otal	. iopos	ou Lozo othe Frogramming				۷,000																

Notes:		
RTIP adopted on 12/3/19		
Proposal above Target		
Balance of STIP County Share, Modoc		
Total County Share, June 30, 2019		5,433
Total Now Programmed or Voted Since July 1, 2018		5,520
Unprogrammed Share Balance		0
Share Balance Advanced or Overdrawn		87
Proposed New Programming		2,033
Minimum		146
Target		920
Maximum		2,427
Under (Over) Target		(1,113)

						M	lond)												
Project Totals by Fiscal Year												Project Totals by Component								
Agency	Rte	PPNO	Project	Ext	Del.	Voted	Total	Prior	20-21	21-22	22-23	23-24	24-25	R/W	Const	E&P	PS&E	R/W Sup	Con Sur	
Highway Projec	cts:																			
Mono LTC		2003	Planning, programming, and monitoring			Oct-18	135	135	0	0	0	0	0	0	135	0	0	0	C	
Mono County	loc	2603	Airport Road, rehab			Oct-18	31	31	0	0	0	0	0	0	0	31	0	0	C	
Mono County	loc	2605	Eastside Lane, Phase 1, rehab (\$500 incr at vote)			May-19	1,650	1,650	0	0	0	0	0	0	1,650	0	0	0	C	
Caltrans	14	8042A	Freeman Gulch wideng, Seg 1 (w/Mono)(RW CCA 6-19)			close	-387	-387	0	0	0	0	0	-325	0	0	0	-62	C	
Caltrans	14	8042B	Kern, Freeman Gulch widening, Seg 2 (RIP 30%)				260	260	0	0	0	0	0	0	0	0	260	0	C	
Caltrans	395	170	Olancha-Cartago 4-lane expressway (RIP) (10%)				15,043	4,498	0	10,545	0	0	0	2,480	9,560	937	731	350	985	
Caltrans	395	8539	Kern, Inyokern 4-lane (RIP 10%)				310	310	0	0	0	0	0	0	0	310	0	0	C	
Mono County	loc	2603	Airport Road, rehab				1,535	135	1,400	0	0	0	0	25	1,400	0	110	0	C	
Mono County	loc	2656	Long Valley Streets, rehab				2,550	300	2,250	0	0	0	0	0	2,250	100	200	0	C	
Mono LTC		2003	Planning, programming, and monitoring				270	0	135	135	0	0	0	0	270	0	0	0	C	
			Subtotal, Highway Projects				21,397	6,932	3,785	10,680	0	0	0	2,180	15,265	1,378	1,301	288	985	
	Total	Progra	mmed or Voted since July 1, 2018				21,397													
	PROF	POSED	2020 PROGRAMMING																	
Highway Projec	ot Bron	vocale:																		
Mammoth Lakes	loc		Local roads and multi-use paths, rehabilitation			NEW	2.700	0	2.700	0	0	0	0	0	2,700	0	0	0		
Mono County	loc		Eastside Lane. Phase 2. rehab			NEW	3.748	0	2,700	0	0	3,748	0	0	3,748	0	0	0		
County	.00	_510				.,_,,	5,7 10	J				5,710			3,7 10					
			Subtotal, Highway Proposals				6,448	0	2,700	0	0	3,748	0	0	6,448	0	0	0	C	
	Total	Propos	sed 2020 STIP Programming				6,448													

Notes:	
RTIP adopted on 12/9/19	
· ·	
Balance of STIP County Share, Mono	
Total County Share, June 30, 2019	24,402
Total Now Programmed or Voted Since July 1, 2018	21,397
Unprogrammed Share Balance	3,005
Share Balance Advanced or Overdrawn	0
Proposed New Programming	6,448
Minimum	4,224
Target	6,566
Maximum	11,130
Under (Over) Target	118

						Мо	nter	еу											
						Projec	ct Totals	by Fisca	l Year	Project Totals by Component									
Agency	Rte	PPNO	Project	Ext	Del.	Voted	Total	Prior	20-21	21-22	22-23	23-24	24-25	R/W	Const		PS&E		Con Su
Highway Proj	ects:																		
TAMC		1165	Planning, programming, and monitoring			Aug-18	231	231	0	0	0	0	0	0	231	0	0	0	
TAMC		1165	Planning, programming, and monitoring			Aug-19	234	234	0	0	0	0	0	0	234	0	0	0	(
Caltrans	156	57C	Rt 156 West Corridor				1,600	1,600	0	0	0	0	0	0	0	1,600	0	0	(
Marina	loc	2572	Imjin Road Widening to 4 lanes (LPP)				1,100	1,100	0	0	0	0	0	0	1,100	0	0	0	
TAMC	loc	2820	Rt 156 Safety Improvements-Blackie Rd Ext				2,000	0	0	2,000	0	0	0	0	2,000	0	0	0	(
Caltrans	156	57D	Castroville Blvd Interchange				19,800	17,825	0	1,975	0	0	0	13,200	1,975	0	3,500	1,125	(
Caltrans	101	3300	South County Freeway Conversions				21,169	0	5,000	0	16,169	0	0	0	0	5,000	16,169	0	
TAMC	loc	1790	Rt 68 Op Improvements, Josselyn Cnyn-Spreckels Blvd				5,000	0	5,000	0	0	0	0		0	0	5,000	0	
Caltrans	68	1790	Op Improvements, Josselyn Cnyn-Spreckels Blvd (tech change)				3,400	3,400	0	0	0	0	0	0	0	3,400	0	0	(
TAMC		1165	Planning, programming, and monitoring				567	0	189	189	189	0	0	0	567	0	0	0	
			Subtotal, Highway Projects				55,101	24,390	10,189	4,164	16,358	0	0	13,200	6,107	10,000	24,669	1,125	(
Rail and Tran	sit Proje	ects:																	
Monterey Co	rail	1155A	Rail Extension to Monterey Co.(TCRP14)(ext 5-18)	eb-19	SOF	Dec-18	6,283	6,283	0	0	0	0	0	0	6,283	0	0	0	
			Subtotal, Rail & Transit Projects				6,283	6,283	0	0	0	0	0	0	6,283	0	0	0	(
	Total	Progra	ammed or Voted since July 1, 2018				61,384												

					Мо	nter	ey															
	Project Totals by Fiscal Year												Project Totals by Component									
Agency	Rte PPN	Project	Ext	Del.	Voted	Total	Prior	20-21	21-22		23-24	24-25	R/W				R/W Sup	Con Sup				
	PROPOSE	D 2020 PROGRAMMING																				
Highway Proje	ect Proposals	<u>:</u>																				
TAMC	loc 282	Rt 156 Safety Improvements-Blackie Rd Ext			delete	-2,000	0	0	-2,000	0	0	0	0	-2,000	0	0	0	0				
Caltrans	156 571	Castroville Blvd Interchange				-19,800	-17,825	0	-1,975	0	0	0	-13,200	-1,975	0	-3,500	-1,125	0				
Caltrans		Castroville Blvd Interchange				27,675	25,700	0	1,975		0	0	18,100	1,975	0	6,200	1,400	0				
Caltrans	101 330	South County Freeway Conversions				-21,169	0	-5,000	0	-16,169	0	0	0	0	-5,000	-16,169	0	0				
Caltrans	101 330	So Co Freeway Conversions, Main St-Airport Blvd				8,611	0	0	8,611	0	0	0	0	0	8,611	0	0	0				
TAMC	loc 179	Rt 68 Op Improvements, Josselyn Cnyn-Spreckels Blvd				-5,000	0	-5,000	0	0	0	0	0	0	0	-5,000	0	0				
Caltrans	68 179	Op Improvements, Josselyn Cnyn-Spreckels Blvd (tech change)				-3,400	-3,400	0	0	0	0	0	0	0	-3,400	0	0	0				
Caltrans	68 179	Op Improvements, Josselyn Cnyn-San Benancio Rd				22,003	3,400	0	0	18,603	0	0	7,000	0	3,400	6,518	5,085	0				
TAMC	116	Planning, programming, and monitoring				-567	0	-189	-189	-189	0	0	0	-567	0	0	0	0				
TAMC	116	Planning, programming, and monitoring				1,006	0	201	201	201	201	202	0	1,006	0	0	0	0				
		Subtotal, Highway Proposals				7,359	7,875	-9,988	6,623	2,446	201	202	11,900	-1,561	3,611	-11,951	5,360	0				
Rail and Trans	sit Project Pr	oposals:																				
Monterey Co	rail 11551	Rail Extension to Monterey Co., Package 2 (TIRCP)	SOF			12,573	0	0	12,573	0	0	0	0	12,573	0	0	0	0				
		Subtotal, Rail and Transit Proposals				12,573	0	0	12,573	0	0	0	0	12,573	0	0	0	0				
	Total Prop	ssed 2020 STIP Programming				19,932	7,875	-9,988	19,196	2,446	201	202	11,900	11,012	3,611	-11,951	5,360	0				

Notes:	
RTIP adopted on 12/4/19	
·	
Balance of STIP County Share, Monterey	
Total County Share, June 30, 2019	62,020
Total Now Programmed or Voted Since July 1, 2018	61,384
Unprogrammed Share Balance	636
Share Balance Advanced or Overdrawn	0
Proposed New Programming	19,932
Minimum	15,900
Target	19,932
Maximum	27,792
Under (Over) Target	0

Agency Highway Projects MTC Napa TPA Calistoga		PPNO	Project																
Highway Projects MTC Napa TPA	<u>s:</u>	PPNO	Project				_		Projec	t Totals I	by Fisca	Year			Projec	t Totals	by Compo	nent	
MTC Napa TPA				Ext	Del.	Voted	Total	Prior		21-22			24-25	R/W			PS&E		Con Sup
MTC Napa TPA																			
Napa TPA		2420	Planning, programming, and monitoring	SB 184		Aug-18	16	16	0	0	0	0	0	0	10	0	0	0	
				SB 184		Aug-18	-		0	0	0	0	-	0	16 0	0	U	-	0
Jalistoda	loc		Rt 12/29/221 Soscol intersection separation				3,000	3,000					0		-		3,000	0	
			Rt 128/Petrified Forest Rd, intersection improv				475	475	0	0	0	0	0	0	475	0	0	0	0
Yountville			Hopper Creek Pedestrian Path (Oak Circle-Mission)	005			500	500	0	0	0	0	0	0	500	0	0	0	0
American Cyn			Devlin Rd & Vine Trail Extension, Class I path	SOF			4,151	0	4,151	0	0	0	0	0	4,151	0	0	0	0
Napa Co	loc		Silverado Trail, repave, Phase L (Hardman-Oak Knoll)				98	0	98	0	0	0	0	0	98	0	0	0	0
Caltrans	12		Rt 12/29/221 Soscol intersection separation				9,819	6,700	0	3,119	0	0	0	300	3,119	6,100	0	300	0
	121		Silverado Trail, 5-Way intersection improv (SHOPP)				1,153	0	0	1,153	0	0	0	1,153	0	0	0	0	0
MTC			Planning, programming, and monitoring				53	0	17	18	18	0	0	0	53	0	0	0	0
Napa TPA		1003E	Planning, programming, and monitoring				193	0	65	64	64	0	0	0	193	0	0	0	0
			Subtotal, Highway Projects				19,458	10,691	4,331	4,354	82	0	0	1,453	8,605	6,100	3,000	300	0
Т	Total	Progra	ammed or Voted since July 1, 2018				19,458												
F	PROF	POSED	2020 PROGRAMMING																
Highway Project	Prop	osals:																	
Napa Co	loc	2130R	Silverado Trail, repave, Phase L (Hardman-Oak Knoll)			delete	-98	0	-98	0	0	0	0	0	-98	0	0	0	0
Napa VTA			Napa Valley Vine Trail, St Helena-Calistoga, Class I (ATP)			NEW	98	0	98	0	0	0	0	0	98	0	0	0	0
Caltrans	12		Rt 12/29/221 Soscol intersection separation				-9,819	-6.700	0	-3.119	0	0	0	-300	-3,119	-6.100	0	-300	0
Caltrans	12		Rt 12/29/221 Soscol intersection separation (SB1)				29.819	6,400	0	23,419	0	0	0	100	23,419	6.100	0	200	0
-	121		Rt 121/Silverado Trail, 5-Way intersection improv (SHOPP)				-1,153	0, 100	0	,	0	0	0	-1,153	0	0,100	0	0	0
	121		Rt 121/Silverado Trail, 5-Way intersection improv (SHOPP)				1,153	0	0	0	0	1.153	0	1.153	0	0	0	0	0
MTC		2130	,				-53	0	-17	-18	-18	0	0	0	-53	0	0	0	0
MTC			Planning, programming, and monitoring				92	0	17	18	18	19	20	0	92	0	0	0	0
Napa TPA		1003E					-193	0	-65	-64	-64	0	0	0	-193	0	0	0	0
Napa VTA			Planning, programming, and monitoring				256	0	52	52	51	51	50	0	256	0	0	0	0
10pd V 1/1		.500L	g, p. ogramming, and monitoring				200	0	32	52	01	01	- 55	U	200	U	3	- 3	
			Subtotal, Highway Proposals				20,102	-300	-13	19,135	-13	1,223	70	-200	20,402	0	0	-100	0
-	[atel	Drans	and 2020 STIP Programming				20.102												
!	otal	ropos	sed 2020 STIP Programming				20,102												

Notes: RTIP adopted on 12/18/19 PPNO 0376 - Uncommitted funds, will be seeking SB1 funding	
Balance of STIP County Share, Napa	
Total County Share, June 30, 2019	19,836
Total Now Programmed or Voted Since July 1, 2018	19,458
Unprogrammed Share Balance	378
Share Balance Advanced or Overdrawn	0
Proposed New Programming	20,102
Minimum	1,065
Target	2,460
Maximum	5,179
Under (Over) Target	(17,642)

						Ne	vad	a											
									Projec	t Totals	by Fisca	l Year			Project	t Totals	by Comp	onent	
Agency	Rte	PPNO	Project	Ext	Del.	Voted	Total	Prior	20-21	21-22	22-23	23-24	24-25	R/W				R/W Sup	Con Sup
Highway Proje	ects:																		
Nevada CTC		0L83	Planning, programming, and monitoring	SB 184		Aug-18	79	79	0	0	0	0	0	0	79	0	0	0	0
Caltrans	49	4117	La Barr - McKnight widening				6,000	6,000	0	0	0	0	0	0	0	3,000	3,000	0	0
			Subtotal, Highway Projects				6,079	6,079	0	0	0	0	0	0	79	3,000	3,000	0	0
	Total	Progra	nmmed or Voted since July 1, 2018				6,079												
	PROF	POSED	2020 PROGRAMMING																
Highway Proje	ect Pror	osals:																	
Caltrans	49		La Barr - McKnight widening				-6,000	-6,000	0	0	0	0	0	0	0	-3,000	-3,000	0	0
Caltrans	49						6,900	6,900	0	0	0	0	0	0	0	3,900			
Nevada CTC		0L83	Planning, programming, and monitoring				299	0	60	60	60	59	60	0	299	0	0	0	0
			Subtotal, Highway Proposals				1,199	900	60	60	60	59	60	0	299	900	0	0	0
	Total	Propos	sed 2020 STIP Programming				1,199												

Notes:	
RTIP adopted on 12/18/19.	
(November Board meeting cancelled due to power shutoff)	
Balance of STIP County Share, Nevada	
Total County Share, June 30, 2019	7,571
Total Now Programmed or Voted Since July 1, 2018	6,079
Unprogrammed Share Balance	1,492
Share Balance Advanced or Overdrawn	0
Proposed New Programming	1,199
Minimum	2,040
Target	3,239
Maximum	5,577
Under (Over) Target	2,040

					C	rang	je											
								Proje	ct Totals	by Fiscal	Year			Project	Totals b	y Comp	onent	
Agency	Rte PPNO	Project	Ext	Del.	Voted	Total	Prior	20-21			23-24	24-25	R/W				R/W Sup	Con Su
Highway Pro	piects:																	
OCTA	2132	Planning, programming, and monitoring	SB 184		Aug-18	1,481	1,481	0	0	0	0	0	0	1,481	0	0	0	(
Caltrans	57 3834	Truck Climbing Lane Ph1, Lambert Rd IC imprvments(TCEP)			Oct-18	9,000	9,000	0	0	0	0	0	0	9,000	0	0	0	(
Caltrans		Widening, Rt 73-Oso Parkway, Segment 1			Jun-19	73,735	73,735	0	0	0	0	0	0	65,171	0	0	0	8,564
Caltrans	5 2655B	Widening, Alicia Pkwy-El Toro Rd, Segment 3				69,911	0	0	0	69,911	0	0	0	59,911	0	0	0	10,000
Caltrans		Truck Climbing Lane Ph2, Lambert Rd-Co. Line (APDE)				4,050	0	4,050	0	0	0	0	0	0	4,050	0	0	(
Caltrans	55 3470	Central Corridor Imprvmnts, Rt 405-Rt 5 (SHOPP)				80,000	0	0	80,000	0	0	0	0	53,758	0	0	0	26,242
Caltrans	5 2655D	Widening, Rt 73-Oso Parkway, Seg1 landscaping				6,000	0	0	0	6,000	0	0	0	6,000	0	0	0	(
OCTA	5 2743	Widening, Rt 405-Rt 55 (APDE)				12,628	0	0	0	12,628	0	0	0	0	0	12,628	0	(
OCTA	2132	Planning, programming, and monitoring				3,696	0	0	1,848	1,848	0	0	0	3,696	0	0	0	(
		Subtotal, Highway Projects				260,501	84,216	4,050	81,848	90,387	0	0	0	199,017	4,050	12,628	0	44806
	Total Progra	mmed or Voted since July 1, 2018				260,501												
	PROPOSED	2020 PROGRAMMING																
Highway Pro	ject Proposals:																	
Caltrans	5 2655B	Widening, Alicia Pkwy-El Toro Rd, Segment 3			delete	-69,911	0	0	0	-69,911	0	0	0	-59,911	0	0	0	-10,000
Caltrans	57 3847A	Truck Climbing Lane Ph2, Lambert Rd-Co. Line (APDE)			delete	-4,050	0	-4,050	0	0	0	0	0	0	-4,050	0	0	(
Caltrans	55 3470	Central Corridor Imprvmnts, Rt 405-Rt 5 (SHOPP)				-80,000	0	0	-80,000	0	0	0	0	-53,758	0	0	0	-26,242
Caltrans	55 3470	Corridor Imprvmnts, Rt 405-Rt 5 (SHOPP)(SB1)				80,000	0	80,000	0	0	0	0	0	63,758	0	0	0	16,242
Caltrans	5 2655D	Widening, Rt 73-Oso Parkway, Seg1 landscaping				-6,000	0	0	0	-6,000	0	0	0	-6,000	0	0	0	(
Caltrans	5 2655D	Widening, Rt 73-Oso Parkway, Seg1 landscaping				6,000	0	0	0	0	0	6,000	0	5,050	0	0	0	950
OCTA	5 2743	Widening, Rt 405-Rt 55 (APDE)				-12,628	0	0	0	-12,628	0	0	0	0	0	-12,628	0	(
Caltrans	5 2743	Widening, Rt 405-Yale Ave, Segment 1 (LPP)			NEW	95,338	0	0	0	0	0	95,338	0	80,718	0	0	0	14,620
Caltrans	74 4110	Ortega Hwy, Calle Entradero-City/Co line, widen (RIP)			NEW	8,540	0	0	0	0	0	8,540	0	0	0	8,540	0	(
OCTA					NEW	5,500	0	0	0	0	5,500	0	0	0	5,500	0	0	(
OCTA		Los Alamitos, Rt 605/Katella Av interchange			NEW	3,000	0	3,000	0	0	0	0	0	0	0	3,000	0	(
OCTA		Planning, programming, and monitoring				-3,696	0	0	-1,848	-1,848	0	0	0	-3,696	0	0	0	(
OCTA	2132	Planning, programming, and monitoring				5,267	0	0	1,848	1,848	515	1,056	0	5,267	0	0	0	(
		Subtotal, Highway Proposals				27,360	0	78,950	-80,000	-88,539	6,015	110,934	0	31,428	1,450	-1,088	0	-4,430
	Total Propos	sed 2020 STIP Programming				27,360												
		, ,				,												

Notes:			
RTIP adopted	d on 9/23/19		
PPNO 3470 -	Uncommitted funds, will be seeking SB1 funding		
Proposal abo	ove target		
Balance of S	TIP County Share, Orange		
	Total County Share, June 30, 2019		236,707
	Total Now Programmed or Voted Since July 1, 2018		260,501
	Unprogrammed Share Balance		0
	Share Balance Advanced or Overdrawn		23,794
Proposed Nev	w Programming		27,360
	Minimum		0
	Target		6,960
	Maximum		48,111
Under (Over)	Target		(20,400)

				Plac	er T	РΑ											
							Projec	t Totals	by Fisca	l Year			Projec	t Totals	by Comp	onent	-
Agency	Rte PPN	Project	Ext Del.	Voted	Total	Prior	20-21	21-22	22-23	23-24	24-25	R/W					Con Sup
Highway Proje	ects:																
Placer TPA	0L1	Planning, programming, and monitoring		Jun-19	165	165	0	0	0	0	0	0	165	0	0	0	0
Placer TPA	0L1	Planning, programming, and monitoring			510	0	170	170	170	0	0	0	510	0	0	0	0
		Subtotal, Highway Projects			675	165	170	170	170	0	0	0	675	0	0	0	0
	Total Progr	ammed or Voted since July 1, 2018			675												
	PROPOSEI	D 2020 PROGRAMMING															
Highway Proje	ect Proposals	:															
Placer TPA	0L1	Planning, programming, and monitoring			-510	0	-170	-170	-170	0	0	0	-510	0	0	0	0
Placer TPA	0L1	Planning, programming, and monitoring			723	0	145	144	144	144	146	0	723	0	0	0	0
		Subtotal, Highway Proposals			213	0	-25	-26	-26	144	146	0	213	0	0	0	0
	Total Propo	osed 2020 STIP Programming			213												

Notes:	
RTIP adopted on 10/23/19	
Balance of STIP County Share, Placer TPA	
Total County Share, June 30, 2019	(24,853)
Total Now Programmed or Voted Since July 1, 2018	675
Unprogrammed Share Balance	0
Share Balance Advanced or Overdrawn	25,528
Proposed New Programming	213
Minimum	0
Target	0
Maximum	0
Under (Over) Target	(213)

						Plu	uma	S											
									Proiec	t Totals	by Fiscal	l Year			Project	t Totals b	v Comi	onent	
Agency	Rte	PPNO	Project	Ext	Del.	Voted	Total	Prior			22-23		24-25	R/W				R/W Sup	Con Sup
Highway Proje	ects:																		
Plumas CTC		2057	Planning, programming, and monitoring			Aug-18	29	29	0	0	0	0	0	0	29	0	0	0	0
Portola	loc	2547	North Loop (Phase 1) (\$40 increase at vote)	SOF		Oct-18	180	180	0	0	0	0	0	0	0	180	0	0	0
Plumas CTC	loc	2548	Graeagle-Johnsonville Road, reconstruction			Mar-19	250	250	0	0	0	0	0	0	0	250	0	0	0
Portola	loc	2547	North Loop (Phase 1) (\$26 incr at vote)	SOF		Aug-19	232	232	0	0	0	0	0	0	0	0	232	0	0
Plumas CTC		2057	Planning, programming, and monitoring			Oct-19	29	29	0	0	0	0	0	0	29	0	0	0	0
Caltrans	70	3703	Feather River Inn, intersection improvements				330	50	60	220	0	0	0	10	170	50	40	10	50
Plumas CTC	loc	2548	Graeagle-Johnsonville Road, reconstruction				250	250	0	0	0	0	0	0	0	0	250	0	0
Plumas CTC	loc	2548	Graeagle-Johnsonville Road, reconstruction				4,700	0	50	0	4,650	0	0	50	4,650	0	0	0	0
Portola	loc	2547	North Loop (Phase 1)	SOF			2,235	0	0	2,235	0	0	0	0	2,235	0	0	0	0
Plumas CTC		2057	Planning, programming, and monitoring				153	0	51	51	51	0	0	0	153	0	0	0	0
			Subtotal, Highway Projects				8,388	1,020	161	2,506	4,701	0	0	60	7,266	480	522	10	50
	Total	Progra	mmed or Voted since July 1, 2018				8,388												
	PROP	OSED	2020 PROGRAMMING																
Highway Proje	ect Prop	osals:																	
Plumas CTC	loc		Graeagle-Johnsonville Road, reconstruction				-4,700	0	-50	0	-4,650	0	0	-50	-4,650	0	0	0	0
Plumas CTC	loc		Graeagle-Johnsonville Road, reconstruction				4,936	0	50	0		0	0	50	4,886	0	0		0
Portola	loc		North Loop (Phase 1)	SOF			-2,235	0	0	-2,235	0	0	0	0	-2,235	0	0	0	0
Portola	loc		North Loop (Phase 1)	SOF			3,355	0	0	3,355	0	0	0	0	3,355	0	0	0	0
Caltrans	89	3561	Rt 89/Arlington Rd intersection, left-turn lanes			NEW	1,675	0	170	0	385	0	1,120	15	850	170	270		270
Plumas CTC			Planning, programming, and monitoring				-153	0	-51	-51	-51	0	0	0	-153	0	0		0
Plumas CTC			Planning, programming, and monitoring				215	0	51	51	51	19	43	0	215	0	0	0	0
			Subtotal, Highway Proposals				3,093	0	170	1,120	621	19	1,163	15	2,268	170	270	100	270
	Total	Propos	sed 2020 STIP Programming				3,093												

Notes:	
RTIP adopted on 11/18/19	
Balance of STIP County Share, Plumas	
Total County Share, June 30, 2019	10,197
Total Now Programmed or Voted Since July 1, 2018	8,388
Unprogrammed Share Balance	1,809
Share Balance Advanced or Overdrawn	0
Proposed New Programming	3,093
Minimum	2,229
Target	3,094
Maximum	4,778
Under (Over) Target	1

RCTC							Riv	/ersi	de											
Agency Re PNO Project Ext Del. Voted Total Prior 20-21 21-32 22-23 23-24 24-25 R/W Const E.& P PS&E RWS										Proje	ct Totals	by Fiscal	Year			Projec	t Totals b	y Compo	onent	
RCTC Dec	Agency	Rte	PPNO	Project	Ext	Del.	Voted	Total	Prior					24-25	R/W					Con Su
RCTC loc 3009X Rt 15 Express Lanes - Southern Extension (18S-15)	Highway Proj	jects:																		
RCTC 9803 Planning, programming, and monitoring Numberside Co loc 1189 ACE:Ave 66 (UP RR Grade Sep Bypass (ext 6-19) Oct-19 Aug-19 6,130 0 0 0 0 0 0 0 0 0	RCTC	loc	46J	Rt 60Truck Climb/Descend Ln w/shoulders (SHOPP)(16S-14)			Aug-18	31,555	31,555	0	0	0	0	0	0	31,555	0	0	0	C
Riverside Co Ioc 1189 ACE-Aive 66 /UP RR Grade Sep Bypass (ext 6-19) Oct-19 Aug-19 6,130 6,130 0 0 0 0 0 0 0 0 0	RCTC	loc	3009X	Rt 15 Express Lanes - Southern Extension (18S-15)			Delete	0	0	0	0	0	0	0	0	0	0	0	0	C
RCTC loc 3004U R1 5/Railroad Caryon Rd interchange (LPP) Dec-19 2.920 2.920 0 0 0 0 0 0 0 0 2.920 0 0 0 CAYG 100 1019 CV Link, Palm Springs-Coachella, multiuse path (Ph1)(ATP) 18.655 18.655 18.655 0 0 0 0 0 0 0 0 18.655 0 0 0 0 0 0 0 18.655 0 0 0 0 0 0 0 0 18.655 0 0 0 0 0 0 0 0 0 0 0 0 0 0 0 0 0 0	RCTC		9803	Planning, programming, and monitoring			Mar-19	668	668	0	0	0	0	0	0	668	0	0	0	C
RCTC loc 3004U R1 5/Railroad Caryon Rd interchange (LPP) Dec-19 2.920 2.920 0 0 0 0 0 0 0 0 2.920 0 0 0 CAYG 100 1019 CV Link, Palm Springs-Coachella, multiuse path (Ph1)(ATP) 18.655 18.655 18.655 0 0 0 0 0 0 0 0 18.655 0 0 0 0 0 0 0 18.655 0 0 0 0 0 0 0 0 18.655 0 0 0 0 0 0 0 0 0 0 0 0 0 0 0 0 0 0	Riverside Co	loc	1189	ACE:Ave 66 /UP RR Grade Sep Bypass (ext 6-19)	Oct-19		Aug-19	6,130	6,130	0	0	0	0	0	0	6,130	0	0	0	C
Caltrans 91 71E B Canyon Wildlife Crossing Corridor (14S-04)	RCTC	loc						2,920	2,920	0	0	0	0	0	0	2,920	0	0	0	C
Caltrans 15 21K French Valley Parkway interchange (INFRA) SOF 47,600 0 47,600 0 0 0 0 0 0 0 0 0 0 0 0 0 0 0 0 0 0	CVAG	loc	1019	CV Link, Palm Springs-Coachella, multiuse path (Ph1)(ATP)				18,655	18,655	0	0	0	0	0	0	18,655	0	0	0	C
RCTC loc 3009Y AB 3090 Replacement Project (18S-15)	Caltrans	91	71E	B Canyon Wildlife Crossing Corridor (14S-04)				1,480	1,480	0	0	0	0	0	80	0	500	800	100	C
RCTC 9803 Planning, programming, and monitoring 2,771 0 1,800 971 0 0 0 0 0 2,771 0 0 0 0 0	Caltrans	15	21K	French Valley Parkway interchange (INFRA)	SOF			47,600	0	47,600	0	0	0	0	0	41,600	0	0	0	6,000
Subtotal, Highway Projects 161,779 61,408 49,400 971 50,000 0 0 80 104,299 50,500 800 10	RCTC	loc	3009Y	AB 3090 Replacement Project (18S-15)				50,000	0	0	0	50,000	0	0	0	0	50,000	0	0	(
Total Programmed or Voted since July 1, 2018 161,779	RCTC		9803	Planning, programming, and monitoring				2,771	0	1,800	971	0	0	0	0	2,771	0	0	0	C
Highway Project Proposals: RCTC loc 3009Y AB 3090 Replacement Project (18S-15) to 0077G -50,000 0 0 0 -50,000 0 0 0 0 0 0 0 0				Subtotal, Highway Projects				161,779	61,408	49,400	971	50,000	0	0	80	104,299	50,500	800	100	6000
Highway Project Proposals: RCTC loc 3009Y AB 3090 Replacement Project (18S-15) Replant RCTC loc 3009Y Rt 10/Avenue 50 Interchange, construct NEW 2,000 0 0 0 0 0 0 0 0 0		Total	Progra	mmed or Voted since July 1, 2018				161,779												
RCTC loc 3009Y RCTC AB 3090 Replacement Project (18S-15) to 0077G -50,000 0 0 -50,000 0 0 0 0 -50,000 0 0 -50,000 0 0 -50,000 0 0 0 0 0 -50,000 0		PRO	POSED	2020 PROGRAMMING																
RCTC loc 3009Y RCTC AB 3090 Replacement Project (18S-15) to 0077G -50,000 0 0 -50,000 0 0 0 0 -50,000 0 0 -50,000 0 0 -50,000 0 0 0 0 0 -50,000 0	Highway Proi	iect Pro	posals:																	
RCTC loc 0077G Rt 91/71 interchange and connectors (SB1) Replcmt 66,377 0 0 66,377 0 0 0 66,377 0 0 0 66,377 0 0 0 66,377 0 <td></td> <td></td> <td></td> <td>AB 3090 Replacement Project (18S-15)</td> <td></td> <td></td> <td>to 0077G</td> <td>-50.000</td> <td>0</td> <td>0</td> <td>0</td> <td>-50.000</td> <td>0</td> <td>0</td> <td>0</td> <td>0</td> <td>-50.000</td> <td>0</td> <td>0</td> <td>C</td>				AB 3090 Replacement Project (18S-15)			to 0077G	-50.000	0	0	0	-50.000	0	0	0	0	-50.000	0	0	C
Coachella Ioc 3016S CVAG Rt 10/Avenue 50 Interchange, construct NEW 2,000 0 0 0 0 2,000 0 0 0 2,000 0 0 0 2,000 0 0 0					Replcmt				0		66,377	,		-	0		,	0	0	C
CVAG Ioc 1270 CVAG Regional Signal Sync Phase II NEW 2,472 0 0 2,472 0 0 0 2,472 0 0 RCTC 9803 Planning, programming, and monitoring -2,771 0 -1,800 -971 0 0 0 -2,771 0 0 RCTC 9803 Planning, programming, and monitoring 3,196 0 1,000 900 900 396 0 0 3,196 0 Subtotal, Highway Proposals 21,274 0 -800 68,778 -49,100 2,396 0 0 71,274 -50,000 0	Coachella						NEW		0	0	0	0	2,000	0	0		0	0	0	C
RCTC 9803 Planning, programming, and monitoring -2,771 0 -1,800 -971 0 0 0 0 0 0 0 0 0 0 0 0 0 0 0 0 0 0 0									0	0	2,472		,	-	0		0	0	0	C
RCTC 9803 Planning, programming, and monitoring 3,196 0 1,000 900 900 396 0 0 3,196 0 0 Subtotal, Highway Proposals 21,274 0 -800 68,778 -49,100 2,396 0 0 71,274 -50,000 0	RCTC		9803					-2,771	0	-1,800	-971	0	0	0	0	-2,771	0	0	0	C
	RCTC		9803					3,196	0	1,000	900	900	396	0	0		0	0	0	C
Total Proposed 2020 STIP Programming 21,274				Subtotal, Highway Proposals				21,274	0	-800	68,778	-49,100	2,396	0	0	71,274	-50,000	0	0	C
Total Toposed 2020 of In Trogramming 21,274		Total	Propo	sed 2020 STIP Programming				21 274												
		lotai	Поро	Togramming				21,214												

Notes:	
RTIP adopted on 10/17/19	
PPNO 0077G - Project identified for the AB3090 replacement (3009Y)	
PPNO 0077G - Uncommitted funds, will seek SB1 funding	
Balance of STIP County Share, Riverside	
Total County Share, June 30, 2019	156,207
Total Now Programmed or Voted Since July 1, 2018	161,779
Unprogrammed Share Balance	C
Share Balance Advanced or Overdrawn	5,572
Proposed New Programming	21,274
Minimum	2,842
Target	21,274
Maximum	57,196
Under (Over) Target	0

						Sacr	ame	nto											
									Projec	t Totals I	by Fiscal	Year			Projec	t Totals	by Com	ponent	
Agency	Rte	PPNO	Project	Ext	Del.	Voted	Total	Prior	20-21	21-22	22-23	23-24	24-25	R/W	Const	E&P	PS&E	R/W Sup C	Con Sup
Highway Proje	ects:																		
SACOG		0L30	Planning, programming, and monitoring			Aug-18	412	412	0	0	0	0	0	0	412	0	0	0	0
Folsom	loc	1668	Green Valley Rd, E. Natoma-Sophia, 4-lane widen, bike (LPP)			Aug-18	3,000	3,000	0	0	0	0	0	0	3,000	0	0	0	0
Sac County	loc	1781	Florin, Martin Luther, Micron, complete streets/rehab			Dec-18	2,595	2,595	0	0	0	0	0	0	2,595	0	0	0	0
Sac County	loc	1673	Old Town Florin streetscape improvements, Phase 2			Jan-19	3,328	3,328	0	0	0	0	0	0	3,328	0	0	0	0
SACOG		0L30	Planning, programming, and monitoring			Jun-19	411	411	0	0	0	0	0	0	411	0	0	0	0
Sacramento	loc	1783	Franklin Blvd Class IV Protected Bikeways			Jun-19	500	500	0	0	0	0	0	0	500	0	0	0	0
Sacramento	loc	1782	Downtown Controller & Communications Upgrade			Jun-19	3,324	3,324	0	0	0	0	0	0	3,324	0	0	0	0
Sac County	loc	1799	Power Inn Rd Improvements (ext 5-19)(18S-19)	Mar-20		Dec-19	460	460	0	0	0	0	0	460	0	0	0	0	0
SECJPA	loc	1785	Capital SouthEast Connector-Sgmt D3 Ph1 (ext 5-19)	Jun-20			7,500	7,500	0	0	0	0	0	0	7,500	0	0	0	0
SECJPA	loc	1784	Capital SouthEast Connector-Sgmnt B2 (ext 5-19)	Sep-20			3,800	3,800	0	0	0	0	0	0	3,800	0	0	0	0
Sac County	loc	1672	Hazel Av, Sunset-Madison, widen, signals	, i			7,000	7,000	0	0	0	0	0	0	7,000	0	0	0	0
Elk Grove	cash	1667A	AB 3090 Reimbursement (ITS Master Plan-Ph4 Impl)(16S-02)				2,312	2,312	0	0	0	0	0	0	2,312	0	0	0	0
Sac County	loc	1799	Power Inn Rd Improvements (18S-19)				3,150	0	0	3,150	0	0	0	0	3,150	0	0	0	0
Caltrans	51	6409	Corridor Improvements, J St-Arden Way (APDE)				8,400	8,400	0	0	0	0	0	0	0	8,400	0	0	0
Sacramento	loc	1671	14th Avenue extension, Power Inn-Florin Perkins				4,008	0	0	0	4,008	0	0	0	4,008	0	0	0	0
SACOG		0L30	Planning, programming, and monitoring				1,879	0	627	626	626	0	0	0	1,879	0	0	0	0
			Subtotal, Highway Projects				52,079	43,042	627	3,776	4,634	0	0	460	43,219	8,400	0	0	0
Rail and Trans	sit Proje	cts:																	
SACOG	loc	1774	Transit Vehicle Purchase				18,148	0	0	0	18,148	0	0	0	18,148	0	0	0	0
			Subtotal, Rail & Transit Projects				18,148	0	0	0	18,148	0	0	0	18,148	0	0	0	0
	Total I	Progra	mmed or Voted since July 1, 2018				70,227												

					- -	aille	nto											
								Projec	t Totals	by Fisca	l Year			Projec	t Totals I	by Comp	onent	
Rte	PPNO	Project	Ext	Del.	Voted	Total	Prior	20-21	21-22	22-23	23-24	24-25	R/W	Const	E&P	PS&E	R/W Sup	Con Sup
ROP	OSED	2020 PROGRAMMING																
rop	osals:																	
loc	1671	14th Avenue extension, Power Inn-Florin Perkins				-4,008	0	0	0	-4,008	0	0	0	-4,008	0	0	0	0
loc	1671	14th Avenue extension, Power Inn-Florin Perkins				4,008	0	0	0	0	0	4,008	0	4,008	0	0	0	0
loc 3	3L38A	Elverta Rd, widen bridge/road, Dutch Haven-Watt			NEW	5,000	0	0	0	5,000	0	0	0	5,000	0	0	0	0
loc	1807	South Watt improvements, Phase 1			NEW	9,000	0	0	0	9,000	0	0	0	9,000	0	0	0	0
loc	1808	San Juan Av, Madison-Spicer, complete streets/rehab			NEW	1,644	0	0	0	0	1,644	0	0	1,644	0	0	0	0
loc	1809	I Street Bridge replacement			NEW	11,000	0	0	0	0	0	11,000	0	11,000	0	0	0	0
loc	5844	Kammerer Rd Extension (Connector Segment A)				4,918	0	0	0	0	4,918	0	0	4,918	0	0	0	0
	0L30	Planning, programming, and monitoring				-1,879	0	-627	-626	-626	0	0	0	-1,879	0	0	0	0
	0L30	Planning, programming, and monitoring				2,676	0	535	535	535	535	536	0	2,676	0	0	0	0
		Subtotal, Highway Proposals				32,359	0	-92	-91	9,901	7,097	15,544	0	32,359	0	0	0	0
tal l	Propos	sed 2020 STIP Programming				32,359												
lo lo lo	rop oc oc oc oc oc oc	roposals: oc 1671 oc 1671 oc 3L38A oc 1807 oc 1808 oc 1809 oc 5844 OL30 OL30	oc 1671 14th Avenue extension, Power Inn-Florin Perkins 14th Avenue extension, Power Inn-Florin Perkins 0c 3L38A 0c 1807 0c 1807 0c 1807 0c 1808 0c 1809 0c 18	roposals: oc. 1671 oc. 1671 14th Avenue extension, Power Inn-Florin Perkins oc. 1671 14th Avenue extension, Power Inn-Florin Perkins oc. 1807 oc. 1807 oc. 1808 oc. 1809 oc.	roposals: oc 1671 oc 1671 14th Avenue extension, Power Inn-Florin Perkins oc 1671 14th Avenue extension, Power Inn-Florin Perkins oc 3L38A oc 1807 oc 1808 oc 1809 oc	roposals: oc 1671 oc 1671 14th Avenue extension, Power Inn-Florin Perkins oc 3L38A oc 1807 oc 1808 oc 1808 oc 1809 oc		Interest Interest	Proposals:	Interest Interest	Proposals:							

Notes:	
RTIP adopted on 12/5/19	
· ·	
Balance of STIP County Share, Sacramento	
Total County Share, June 30, 2019	81,503
Total Now Programmed or Voted Since July 1, 2018	70,227
Unprogrammed Share Balance	11,276
Share Balance Advanced or Overdrawn	0
Proposed New Programming	32,359
Minimum	25,387
Target	36,107
Maximum	56,997
Under (Over) Target	3,748

					San	Bei	nito											
								Projec	t Totals	by Fiscal	l Year			Projec	t Totals	by Com	ponent	
Agency	Rte	PPNO	Project	Ext Del.	Voted	Total	Prior	20-21	21-22	22-23	23-24	24-25	R/W	Const	E&P	PS&E	R/W Sup	Con Sup
Highway Projec	ts:																	
San Benito COG		2043	Planning, programming, and monitoring		May-19	55	55	0	0	0	0	0	0	55	0	0	0	(
Caltrans	156	297	4-lane expressway, San Juan Bautista (RIP)			14,700	14,700	0	0	0	0	0	0	14,700	0	0	0	(
San Benito COG		2043	Planning, programming, and monitoring			131	0	45	43	43	0	0	0	131	0	0	0	C
			Subtotal, Highway Projects			14,886	14,755	45	43	43	0	0	0	14,886	0	0	0	С
	Total	Progra	mmed or Voted since July 1, 2018			14,886												
	PROP	OSED	2020 PROGRAMMING															
Highway Projec	t Prop	osals:																
San Benito COG			Planning, programming, and monitoring			-131	0	-45	-43	-43	0	0	0	-131	0	0	0	(
San Benito COG		2043	Planning, programming, and monitoring			185	0	37	37	37	37	37	0	185	0	0	0	С
			Subtotal, Highway Proposals			54	0	-8	-6	-6	37	37	0	54	0	0	0	С
	Total	Propos	sed 2020 STIP Programming			54												

Notes:	
RTIP adopted on 11/21/19	
'	
Balance of STIP County Share, San Benito	
Total County Share, June 30, 2019	7,483
Total Now Programmed or Voted Since July 1, 2018	14,886
Unprogrammed Share Balance	0
Share Balance Advanced or Overdrawn	7,403
Proposed New Programming	54
Minimum	0
Target	0
Maximum	0
Under (Over) Target	(54)

																. =			
											by Fiscal						by Comp		
Agency		PPNO	Project	Ext	Del.	Voted	Total	Prior	20-21	21-22	22-23	23-24	24-25	R/W	Const	E&P	PS&E	R/W Sup	Con Su
lighway Proje																			
SBCTA	loc		Rt 395 Widening, Rt 18-Chamberlaine Way (TCEP)			Aug-18	9,333	9,333	0	-	0	0	0	0	9,333	0	_	0	
Caltrans	15		Route 15 Widening Phase 2 (Supplemental-RIP)			Dec-18	4,672	4,672	0	-	0	0	0	0	, -	0	_	0	
BBCTA	loc		Rt 210 Lane addition, Highland Av-Rt 10 (ext 6-18)(SHOPP)	Jun-19		May-19	25,000	25,000	0	_	0	0	0	0	,	0	_	0	(
SBCTA			Planning, programming, and monitoring			Jun-19	635	635	0	-	0	0	0	0	635	0		0	(
SBCTA			Rt 10 Eastbound Truck Climbing Lane (APDE)(ext 5-19)	Jun-20			2,890	2,890	0	-	0	0	0	0	0	0	_,	0	(
SBCTA	loc		Rt 10 Express Lanes, Rt 15-Ford St, Contract 2 (D/B)				112,019	0	,		0	0	0	39,745	,	0	0	0	(
SBCTA		9811	Planning, programming, and monitoring				3,750	0	1,250	1,250	1,250	0	0	0	3,750	0	0	0	(
			Subtotal, Highway Projects				158,299	42,530	40,995	73,524	1,250	0	0	39,745	115,664	0	2,890	0	(
Rail and Trans																			
BCTA			Redlands Passenger Rail (SCCP)(LPP)(18S-05)			delete	0	0	0	-	0	0	0	0	0	0	•	0	(
SBCTA	cash	1230A	AB 3090 Reimbursement (Redlands Rail)(18S-05)				12,826	0	6,000	6,826	0	0	0	0	12,826	0	0	0	(
							40.000			0.000					40.000				
			Subtotal, Rail & Transit Projects				12,826	0	6,000	6,826	0	0	0	0	12,826	0	0	0	(
							474 405												
	lotai	Progra	mmed or Voted since July 1, 2018				171,125												
	DDOF	0050	2000 PROOPANINO																
limburar Dual			2020 PROGRAMMING																
Highway Proje			Rt 10 Eastbound Truck Climbing Lane (APDE)(ext 5-19)	l 20			-2.890	-2.890	0	0	0		0	0	0	0	-2,890	0	
BBCTA			Rt 10 Eastbound Truck Climbing Lane (APDE)(ext 5-19) Rt 10 Eastbound Truck Climbing Lane (APDE)(ext 5-19)	Jun-20 Jun-20			2,890	-2,890	2,890		0	0	0	0	Ū	0	2,890	0	
BCTA			Rt 10 Eastbound Truck Climbing Lane (APDE)(ext 5-19) Rt 10 Express Lanes, Rt 15-Ford St, Contract 2 (D/B)	Jun-20		delete	-112.019			-72.274	0	0	0		-	0	2,090	0	
BBCTA			Rt 10 Express Lanes, Rt 15-Pord St, Contract 2 (D/B) Rt 10 Express Lanes, Rt 15-Sierra Av, Contract 2A (D/B)			NEW	22.065	0	-39,745	,	0	0	22,065		-12,214	0	-	0	
BCTA			Rt 15 Express Lanes, Rt 15-Sieria AV, Contract 2A (D/B) Rt 15 Express Lanes, Cantu Galeano-Foothill, Contract 1 (SB1)			NEW	72,274	0	0	-	-	0	22,003	22,003		0	-	0	,
BCTA	100		Planning, programming, and monitoring			INEVV	-3,750	0	-1,250		-1,250	0	0	0		0		0	
BCTA			Planning, programming, and monitoring				5,344	0	1,068		1,068	1,068	1,072	0	,	0	_	0	
BOIA		9011	Flaming, programming, and monitoring				5,544	U	1,000	1,000	1,000	1,000	1,072	U	5,544	U	U	U	,
			Subtotal, Highway Proposals				-16.086	2 900	27 027	-72,456	72,092	1 060	22 127	-17,680	1.594	0	0	0	-
			Subtotal, Highway Proposals				-10,000	-2,090	-31,031	-12,430	12,092	1,000	23,137	-17,000	1,594	U	U	U	,
Rail and Trans	sit Proje	ct Pron	neale:																
BBCTA	bus		West Valley Bus Rapid Transit, Ph 1 (SB1/TIRCP)			NEW	39.745	0	^	39,745	0	0	0	0	39,745	0	0	0	
BOTA	bus	1232	West valley bus Rapid Transit, Fit 1 (361/TIROF)			INEVV	39,145	U	U	39,143	U	U	U	0	39,143	- 0	U	U	,
			Subtotal, Rail and Transit Proposals				39,745	0	0	39,745	0	0	0	0	39,745	0	0	0	(
			ed 2020 STIP Programming				23.659			-32,711			23.137						

Notes: RTIP adopted on 12/4/19		
PPNO 3009Q - Cannot change prior year programming		
PPNO 0167M - Uncommitted funding, will seek SB1 funding		
PPNO 1232 - Uncommitted funds, will seek SB1/TIRCP funding, outcomes not c	onsistent with scope of wo	rk.
Balance of STIP County Share, San Bernardino		
Total County Share, June 30, 2019	163,563	
Total Now Programmed or Voted Since July 1, 2018	171,125	
Unprogrammed Share Balance	0	
Share Balance Advanced or Overdrawn	7,562	
Proposed New Programming	23,659	
Minimum	2,223	
Target	23,659	
Maximum	65,435	
Under (Over) Target	0	

Does Not Include ITIP Interregional Share Proposal (See Separate Listing) (\$1,000's)

						Sa	n Die	go											
									Projec	t Totals	by Fiscal	Year			Project	t Totals I	y Comp	onent	
Agency	Rte	PPNO	Project	Ext	Del.	Voted	Total	Prior	20-21	21-22		23-24	24-25	R/W	Const			R/W Sup	Con Su
Highway Proj	iects:																		
SANDAG		7402	Planning, programming, and monitoring	SB 184		Aug-18	1,605	1,605	0	0	0	0	0	0	1,605	0	0	0	
Caltrans	5		HOV extension, Phase 1, Encinitas Seg (CMGC)(SCCP)			Aug-18	71,078	71,078	0	0	0	0	0	0	64,078	0	0	0	7,00
SANDAG		7402	Planning, programming, and monitoring	SB 184		Aug-19	1,105	1,105	0	0	0	0	0	0	1,105	0	0	0	
Caltrans	5		Del Mar-Camp Pendleton, widen, env				9,730	9,730	0	0	0	0	0	0	0	9,730	0	0	
Caltrans	15	1139	Rt 15/78 HOV Connectors (APDE)				7,000	7,000	0	0	0	0	0	0	0	7,000	0	0	
Caltrans	94	356	Rt 94/125 Connectors (APDE)				7,948	7,948	0	0	0	0	0	0	0	0	7,948	0	
Caltrans	805	1285	Aux Lanes, Rt 52-Nobel Drive (APDE)				4,200	4,200	0	0	0	0	0	0	0	0	4,200	0	
Caltrans	5	615G	HOV extension, Phase 1, Carlsbad Seg (CMGC)				89,063	0	0	0	89,063	0	0	0	69,869	0	0	0	19,19
SANDAG		7402	Planning, programming, and monitoring				2,815	0	1,105	1,105	605	0	0	0	2,815	0	0	0	
			Subtotal, Highway Projects				194,544	102,666	1,105	1,105	89,668	0	0	0	139,472	16,730	12,148	0	2619
	Total	Progra	mmed or Voted since July 1, 2018				194,544												
	PROF	POSED	2020 PROGRAMMING																
Highway Proj	iect Pron	veale.																	
Caltrans	5		HOV extension, Phase 1, Carlsbad Seg (CMGC)				-89.063	0	0	0	-89,063	0	0	0	-69,869	0	0	0	-19,19
Caltrans	5		HOV extension, Phase 1, Carlsbad Seg (CMGC)				89,063	0	89,063	0	00,000	0	0	0	76,869	0	0		
Caltrans	5		Rt 78-Rt 5/Rt 805-Rt 52, HOV to Express Lns Conversion			NEW	18,000	0	00,000	0	0	18,000	0	2,100	0	0	14,500	-	,10
SANDAG			Planning, programming, and monitoring				-2,815	0	-1,105	-1,105	-605	0	0	0	-2,815	0	0	-	
SANDAG			Planning, programming, and monitoring				6,047	0	1,105	1,105	1,415	1,210	1,212	0	6,047	0	0		
			Subtotal, Highway Proposals				21,232	0	89,063	0	-88,253	19,210	1,212	2,100	10,232	0	14,500	1,400	-7,00
	Total	Propos	ed 2020 STIP Programming				21.232												

RTIP adopted on 9/27/19 PPNO 0615G - Advanced to 20-21, moves funding from Con Support to Con Capital Balance of STIP County Share, San Diego Total County Share, June 30, 2019 177,646 Total Now Programmed or Voted Since July 1, 2018 194,544 Unprogrammed Share Balance Share Balance Advanced or Overdrawn 16,898 Proposed New Programming 21,232 Minimum Target 18,409 65,652 Maximum

(2,823)

Under (Over) Target

					Sa	an F	ranc	isc	0										
									Projec	t Totals	by Fiscal	Year			Projec	t Totals	by Com	ponent	
Agency	Rte	PPNO	Project	Ext	Del.	Voted	Total	Prior			22-23		24-25	R/W			PS&E		Con Su
Highway Pr	ojects:																		
MTC		2131	Planning, programming, and monitoring	SB 184		Aug-18	71	71	0	0	0	0	0	0	71	0	0	0	(
SFCTA		2007	Planning, programming, and monitoring				778	0	260	259	259	0	0	0	778	0	0	0	(
MTC		2131	Planning, programming, and monitoring				237	0	76	79	82	0	0	0	237	0	0	0	(
			Subtotal, Highway Projects				1,086	71	336	338	341	0	0	0	1,086	0	0	0	(
Rail and Tra	nsit Proje	cts:																	
SFMTA			Communications-Based Train Control- Phases 1 & 2				13,752	0	13,752	0	0	0	0	0	13,752	0	0	0	(
			Subtotal, Rail & Transit Projects				13,752	0	13,752	0	0	0	0	0	13,752	0	0	0	(
	Total	Progra	immed or Voted since July 1, 2018				14,838												
	PROP	OSED	2020 PROGRAMMING																
Highway Pr	oject Prop	osals:																	
SFCTA		2007	Planning, programming, and monitoring				-778	0	-260	-259	-259	0	0	0	-778	0	0	0	(
SFCTA			Planning, programming, and monitoring				1,023	0	260	259	259	46	199	0	1,023	0	0	0	(
MTC		2131	Planning, programming, and monitoring				-237	0	-76	-79	-82	0	0	0	-237	0	0	0	(
MTC		2131	Planning, programming, and monitoring				410	0	76	79	82	85	88	0	410	0	0	0	(
			Subtotal, Highway Proposals				418	0	0	0	0	131	287	0	418	0	0	0	(
Rail and Tra	nsit Proje	ct Pro	posals:																
SFMTA	rail 2	2014W	New Flyer Midlife Overhaul - Phase III			NEW	7,952	0	0	0	0	0	7,952	0	7,952	0	0	0	(
			Subtotal, Rail and Transit Proposals				7,952	0	0	0	0	0	7,952	0	7,952	0	0	0	(
	Total	Propos	sed 2020 STIP Programming				8,370												

Notes:	
RTIP adopted on 12/18/19	
Balance of STIP County Share, San Francisco	
Total County Share, June 30, 2019	16,386
Total Now Programmed or Voted Since July 1, 2018	14,838
Unprogrammed Share Balance	1,548
Share Balance Advanced or Overdrawn	0
Proposed New Programming	8,370
Minimum	4,171
Target	9,918
Maximum	21,118
Under (Over) Target	1,548

					San	Joac	quin											
							_	Projec	ct Totals	by Fisca	l Year			Projec	t Totals	by Comp	onent	
Agency	Rte	PPNO	Project	Ext Del.	Voted	Total	Prior	20-21	21-22	22-23	23-24 2	4-25	R/W	Const	E&P	PS&E	R/W Sup	Con Sup
Highway Pro	piects:																	
Tracy	loc	6629	MacArthur Dr., widening & reconstruction (ext 6-17)	Oct-18	Aug-18	3,194	3.194	0	0	0	0	0	0	3.194	0	0	0	0
Caltrans	99		Widening, Arch Rd-Rt 4 (RIP)(Rte 99 Bond)(SLPP),RW Rpt 8/18		close	148	148	0	0	0	0	0	0	0	0	0	148	0
Caltrans			Carpenteria Crk-Sycamore Crk, widen (RIP), in SB Co (18S-04)		close	0	0	0	0	0	0	0	0	0	0	0	0	
Manteca	loc		Rt 120/McKinley Avenue, new interchange			12,300	12,300	0	0	0	0	0	0	12,300	0	0	0	0
Caltrans	101		HOV Lns-Carpinteria (Segment 4A) SB Co (18S-04)			5,240	5,240	0	0	0	0	0	5,240	0	0	0	0	0
Caltrans			HOV Lns-Padaro (Segment 4B) SB Co (18S-04)			3,613	3,613	0	0	0	0	0	3,613	0	0	0	0	0
Caltrans	99		Rt 99/120 Connector			13,550	3,408	10.142	0	0	0	0	2,558	8.842	0	0	850	1.300
Caltrans	205	3260	Tracy HOV 8-Lane Widening, corridor envir (\$4,594 APDE)			12,359	0	12,359	0	0	0	0	-	0	12,359	0	0	0
Caltrans			Tracy HOV 8-Lane Widening, Phase 1			7.915	0	0	0	7.915	0	0		0	0	7,915	0	0
SJCOG			Planning, programming, and monitoring			1,027	0	342	342	343	0	0		1,027	0	0	0	
			<u> </u>															
			Subtotal, Highway Projects			59,346	27,903	22,843	342	8,258	0	0	11,411	25,363	12,359	7,915	998	1300
	Tota	Progra	ammed or Voted since July 1, 2018			59,346												
	PRO	POSED	2020 PROGRAMMING															
Highway Pro	ject Pro	posals:																
Caltrans	99	3162	Rt 99/120 Connector		delete	-13,550	-3,408	-10,142	0	0	0	0	-2,558	-8,842	0	0	-850	-1,300
Caltrans	99	3162A	Rt 99/120 Connector, Phase 1A			13,550	3,408	0	10.142	0	0	0	2,558	4,942	0	0	850	
Caltrans	99	3162B	Rt 99/120 Connector, Phase 1B		NEW	7,893	0	0	0	0	7,893	0	-	6,418	0	0	0	-
Caltrans	205	3260	Tracy HOV 8-Lane Widening, corridor envir (\$4,594 APDE)		delete	-12,359	0	-12,359	0	0	0	0	0		-12,359	0	0	0
Caltrans	205	3260A	Tracy HOV 8-Lane Widening, Phase 1		delete	-7,915	0	0	0	-7,915	0	0	0	0	0	-7,915	0	0
SJCOG	loc		Rt 205 Managed Lanes, Ala Co line-Rt 5			26,000	0	0	0	26,000	0	0	0	0	0	26,000	0	0
SJCOG			Planning, programming, and monitoring			-1,027	0	-342	-342	-343	0	0	0	-1,027	0	0	0	0
SJCOG			Planning, programming, and monitoring			1,451	0	290	290	290	290	291	0	1,451	0	0	0	0
			Cultitatal Himburay Brancasia			14.042	0	20 552	10.000	40.000	0.400	291	0	2.042	40.050	10.005	0	F 275
			Subtotal, Highway Proposals			14,043	0	-22,553	10,090	18,032	8,183	291	0	2,942	-12,359	18,085	U	5,375
	Tota	Propo	sed 2020 STIP Programming			14,043												
			<u> </u>			, -												

Notes: RTIP adopted on 12/5/19 Proposal above Target	
Troposar above ranger	
Balance of STIP County Share, San Joaquin	
Total County Share, June 30, 2019	54,595
Total Now Programmed or Voted Since July 1, 2018	59,346
Unprogrammed Share Balance	0
Share Balance Advanced or Overdrawn	4,751
Proposed New Programming	14,043
Minimum	0
Target	3,726
Maximum	15,070
Under (Over) Target	(10,317)

Agency Rte	te P									ct lotals	by Fiscal	Year			Projec	t Totals	oy Comp	onent	
U.d. Burdens		PNO	Project	Ext	Del.	Voted	Total	Prior	20-21	21-22	22-23	23-24	24-25	R/W	Const	E&P	PS&E	R/W Sup	Con S
lighway Projects:																			
Paso Robles lo	oc 2	2528	Rt 46/Union Road Intersection improvements (APDE)				800	800	0	0	0	0	0	0	0	0	800	0	
SLO County 10)1 2	2830	Avila Beach Drive Interchange (APDE)				700	700	0	0	0	0	0	0	0	0	700	0	
Paso Robles lo	oc 2	2559	Rt 101/46W IC improvts, roundabouts (Ph3) (APDE)				900	0	900	0	0	0	0	0	0	0	900	0	
Arroyo Grande lo	oc 48	356B	Rt 101 Brisco Rd I/C improvements/Aux Lane				6,624	0	6,624	0	0	0	0	0	6,624	0	0	0	
SLO County lo	oc 1	1843	Atascadero/Templeton connector (ATP)				2,000	0	2,000	0	0	0	0	0	2,000	0	0	0	
Morro Bay Io	oc 1	1105	Route 1/41 IC, operational improvements (SB1)				3,390	0	0	3,390	0	0	0	0	3,390	0	0	0	
Caltrans 46	6 2	226K	Route 46/41 Wye, convert to 4-lane expressway (RIP)				2,500	0	0	2,500	0	0	0	0	2,500	0	0	0	
Caltrans 10°)1 2	2831	Prado Rd O/C and NB Ramp, improvmnts (LPP)				6,000	0	0	6,000	0	0	0	0	6,000	0	0	0	1
Caltrans 10°)1 2	2653	Pismo Beach, Southbound TSM Components (SB1)				10,337	0	5,337	0	5,000	0	0	719	5,000	0	4,318	300	
SLOCOG		942	Planning, programming, and monitoring				753	0	251	251	251	0	0	0	753	0	0	0	
			Subtotal, Highway Projects				34,004	1,500	15,112	12,141	5,251	0	0	719	26,267	0	6,718	300	

									0	bisp	uis Ol	n Lu	Sa				
onent	by Comp	t Totals I	Projec			Year	by Fiscal	t Totals	Projec								
R/W Sup Con S	PS&E	E&P	Const	R/W	24-25	23-24	22-23	21-22	20-21	Prior	Total	Voted	Del.	Ext	Project	Rte	Agency
															2020 PROGRAMMING	ROPO	
																Propo	Highway Projec
0	-700	0	0	0	0	0	0	0	0	-700	-700				Avila Beach Drive Interchange (APDE)		SLO County
0	700	0	0	0	0	0	0	0	700	0	700				Avila Beach Drive Interchange (SB1)	101	SLO County
0	-800	0	0	0	0	0	0	0	0	-800	-800				Rt 46/Union Road Intersection improvements (APDE)	loc	Paso Robles
0	1,050	0	0	0	0	0	0	0	1,050	0	1,050				Rt 46/Union Road Intersection improvements	loc	Paso Robles
0	-900	0	0	0	0	0	0	0	-900	0	-900				Rt 101/46W IC improvts, roundabouts (Ph3) (APDE)	loc	Paso Robles
0	1,300	0	0	0	0	0	0	0	1,300	0	1,300				Rt 101/46W IC improvts, roundabouts (Ph3)	loc	Paso Robles
0	0	0	-3,390	0	0	0	0	-3,390	0	0	-3,390				Route 1/41 IC, operational improvements (SB1)	loc	Morro Bay
0	0	0	3,390	0	0	0	3,390	0	0	0	3,390				Route 1/41 IC, operational improvements	loc	Morro Bay
0	0	0	-6,624	0	0	0	0	0	-6,624	0	-6,624				Rt 101 Brisco Rd I/C improvements/Aux Lane	loc 4	Arroyo Grande
0	0	0	6,624	0	0	0	6,624	0	0	0	6,624					loc 4	Arroyo Grande
-300	-4,318	0	-5,000	-719	0	0	-5,000	0	-5,337	0	-10,337				Pismo Beach, Southbound TSM Components (SB1)		Caltrans
125	3,620	394	5,049	500	0	0	5,049	0	4,639	0	9,688				Pismo Beach, Southbound TSM Components (SB1)	-	Caltrans
0	0	0	-2,000	0	0	0	0	0	-2,000	0	-2,000				Atascadero/Templeton connector (ATP)		SLO County
0	0	0	2,000	0	0	0	0	2,000	0	0	2,000				Atascadero/Templeton connector (ATP)	loc	SLO County
0	0	0	-753	0	0	0	-251	-251	-251	0	-753				Planning, programming, and monitoring		SLOCOG
0	0	0	752	0	0	152	200	200	200	0	752				Planning, programming, and monitoring		SLOCOG
-175	-48	394	48	-219	0	152	10,012	-1,441	-7,223	-1,500	0				Subtotal, Highway Proposals		
											0				sed 2020 STIP Programming	otal P	
															Sed 2020 STIF Flogramming	otes:	

Notes:	
RTIP adopted on 11/6/19	
PPNO 2830 - no programming changes for APDE projects in 19-20, only deletic	on
PPNO 2528 - no programming changes for APDE projects in 19-20, only deletic	on
PPNO 2559 - Program year inconsistent with schedule	
PPNO 2653 - Uncommitted funds, will seek SB1 funding	
FFIGO 2000 - Officontinuitied runds, with seek 3D1 runding	
Balance of STIP County Share, San Luis Obispo	
Total County Share, June 30, 2019	30,849
Total Now Programmed or Voted Since July 1, 2018	34,004
Unprogrammed Share Balance	(
Share Balance Advanced or Overdrawn	3,155
Proposed New Programming	(
Minimum	(
Target	3,070
Maximum	11,399
Under (Over) Target	3.070

						San	Ma	teo											
									Projec	t Totals	by Fisca	l Year			Projec	t Totals	by Comp	onent	
Agency	Rte	PPNO	Project	Ext	Del.	Voted	Total	Prior	20-21	21-22	22-23	23-24	24-25	R/W	Const	E&P	PS&E	R/W Sup	Con Sup
Highway Projec	te.																		
MTC		2140	Planning, programming, and monitoring	SB 184		Aug-18	74	74	0	0	0	0	0	0	74	0	0	0	0
SM C/CAG			Planning, programming, and monitoring	SB 184		Aug-18	338	338	0	0	0	0	0	0	338	0	0	0	
SM C/CAG	loc		ITS Improvements in Daly City, Brisbane, & Colma	02 .0.		Oct-18	600	600	0	0	0	0	0	0	0	600	0	0	
Caltrans	101		Willow Rd interchange reconstructn, ph1 (14S-21)(14S-35)			close	12.465	12.465	0	0	0	0	0	2,217	0	1.352	8.041	855	
SM C/CAG			Countywide ITS improvements-So SF Expansion(16S-04)			Jun-19	240	240	0	0	0	0	0	2,217	0	0	240	000	
Caltrans	101		Mngd Lns,28 mi (Whipple-Rt380)(RIP,SCCP,LPP)18S-11			Oct-19	30,500	16,000	14,500	0	0	0	0	4,500	-	0	0	0	
SMCTA	cash					001-13	4,000	4.000	0	0	0	0	0	7,000	4.000	0	0	0	
Caltrans	101		Mngd Lns,28 mi (Whipple-Rt380), landscape (split 10-19)				3,000	4,000	0	3,000	0	0	0	0	2,500	0	0	0	
SM C/CAG			Countywide ITS improvements-So SF Expansion(16S-04)				4,058	4,058	0	0,000	0	0	0	0	4,058	0	0	0	
SMCTA	cash		AB 3090 reimb (Willow Rd IC reconst ph1)(14S-35)				4,000	4,030	4.000	0	0	0	0	0	4.000	0	0	0	
South SF	loc		Rt 101/Produce Ave Interchange reconstruction				5,000	0	5,000	0	0	0	0	0	4,000	0	5,000	0	
Caltrans	92		Rt 101 interchange improvements - Phase 2				5,628	2,411	3,217	0	0	0	0	0	0	2,411	3,217	0	
Redwood City	loc		Rt 101/Woodside Rd Interchange improvements				8,000	2,411	0	8.000	0	0	0	8,000	0	2,411	0,217	0	
Daly City	loc		ITS Improvements in Daly City, Brisbane, & Colma				1,000	0	0	1,000	0	0	0	0,000	0	0	1,000	0	
Daly/Bris/Colma			ITS Improvements in Daly City, Brisbane, & Colma				6,900	0	0	0,000	6,900	0	0	0	6,900	0	1,000	0	
MTC	100		Planning, programming, and monitoring				246	0	79	82	85	0	0	0	246	0	0	0	
							787	0			262	0	0	0	787	0	0	0	
SM C/CAG		2140A	Planning, programming, and monitoring				181	U	263	262	202	U	U	U	181	U	U	U	U
			Subtotal, Highway Projects				86,836	40,186	27,059	12,344	7,247	0	0	14,717	34,403	4,363	17,498	855	15000
	Total	Progra	mmed or Voted since July 1, 2018				86,836												
	PROI	POSED	2020 PROGRAMMING																
Highway Projec			2020 I ROGIGAMMINO																
Caltrans	92		Rt 101 interchange improvements - Phase 2				-3,217	0	-3,217	0	0	0	0	0	0	0	-3,217	0	0
Caltrans	92		Rt 101 interchange improvements - Phase 2				3,217	0	0	3,217	0	0	0	0	0	0	3,217	0	
SM C/CAG	101		Managed Lanes, 28 mi, north of Rt 380			NEW	7,177	0	0	0,217	0	7,177	0	0	0	0	7,177	0	
MTC	101		Planning, programming, and monitoring			11277	-246	0	-79	-82	-85	0	0	0	-246	0	0	0	
MTC			Planning, programming, and monitoring				425	0	79	82	85	88	91	0	425	0	0	0	-
SM C/CAG							-787	0	-263	-262	-262	0	0	0	-787	0	0	0	
SM C/CAG			Planning, programming, and monitoring				1,034	0	263	262	262	46	201	0	1,034	0	0	0	
5 5/5/15		_110/1	0,1 0 0,				,								ĺ				
			Subtotal, Highway Proposals				7,603	0	-3,217	3,217	0	7,311	292	0	426	0	7,177	0	0
	Total	Propos	sed 2020 STIP Programming				7,603												
			<u> </u>																

	II I		
Notes: RTIP adopte	d on 12/18/19		
Balance of S	STIP County Share, San Mateo		
	Total County Share, June 30, 2019		87,519
	Total Now Programmed or Voted Since July 1, 2018		86,836
	Unprogrammed Share Balance		683
	Share Balance Advanced or Overdrawn		0
Proposed Ne	w Programming		7,603
	Minimum		3,353
	Target		9,201
	Maximum		20,600
Under (Over)	Target		1,598

Agency Highway Projec							bara	•										
								Projec	t Totals I	oy Fiscal	Year			Projec	t Totals	by Com	onent	
Highway Projec		Project	Ext	Del.	Voted	Total	Prior	20-21		22-23		24-25	R/W				R/W Sup	Con Sup
	ts:																	
Caltrans	101 4638Y	Union Valley Parkway I/C, landscaping (RW CCA 8-18)			close	-5	-5	0	0	0	0	0	0	0	0	0	-5	0
Caltrans	101 7101A	HOV lanes, Carpinteria-Summerland, Segs 4A-4C (RIP)(SCCP)(TCEP)			close	0	0	0	0	0	0	0	0	0	0	0	0	0
SBCAG	1914	Planning, programming, and monitoring			Mar-19	117	117	0	0	0	0	0	0	117	0	0	0	0
Caltrans	246 6400	E of Lompoc, Cebada Cnyn-Hapgood, widen (RW CCA 6-19)			close	-235	-235	0	0	0	0	0	2	0	0	0	-237	0
SBCAG	1914	Planning, programming, and monitoring			Jun-19	117	117	0	0	0	0	0	0	117	0	0	0	0
Caltrans	101 482Y	Casitas Pass & Linden I/Cs, mit planting (split 1/16, incr at vote)			Jun-19	3,726	3,726	0	0	0	0	0	0	2,563	0	250	0	913
Caltrans	101 482W	Casitas Pass & Linden I/Cs, mit monitor (split 1/16 vote)				75	75	0	0	0	0	0	0	0	0	0	0	75
Caltrans	101 7101C	HOV lanes, Carpinteria Seg 4A (RIP)(TCEP)(18S-04)				13,910	13,910	0	0	0	0	0	500	0	2,550	6,320	920	3,620
Caltrans	101 7101D	HOV lanes, Padaro Seg 4B (RIP)(SCCP)(18S-04)				16,245	10,995	5,250	0	0	0	0	1,000	0	2,250	7,025	720	5,250
Caltrans	101 7101E	HOV lanes, Summerland Seg 4C (RIP)(SCCP)(18S-04)				6,390	2,990	3,400	0	0	0	0	0	0	1,950	1,040	0	3,400
Caltrans	101 7101B	HOV lanes, Montecito-SB, Segs 4D-4E (RIP)				2,507	2,507	0	0	0	0	0	0	0	0	2,507	0	0
Goleta	loc 4611	Rt 217, Fowler and Ekwill St extensions				11,372	0	11,372	0	0	0	0	0	11,372	0	0	0	0
Caltrans	101 7101B	HOV lanes, Montecito-SB, Segs 4D-4E (RIP)				2,700	2,700	0	0	0	0	0	0	0	2,700	0	0	0
SBCAG	1914	Planning, programming, and monitoring				848	0	283	283	282	0	0	0	848	0	0	0	0
		Subtotal, Highway Projects				57,767	36,897	20,305	283	282	0	0	1,502	15,017	9,450	17,142	1,398	13,258
	Total Progra	mmed or Voted since July 1, 2018				57,767												
	PROPOSED	2020 PROGRAMMING																
	I KOI GOLD	2020 I ROOK AMMINING																
Highway Projec	t Proposals:																	
Caltrans	101 7101B	HOV lanes, Montecito-SB, Segs 4D-4E (RIP)				-2,700	-2,700	0	0	0	0	0	0	0	-2,700	0	0	0
Caltrans	101 7101B	HOV lanes, Montecito-SB, Segs 4D-4E (RIP) -pa&ed			close	2,700	2,700	0	0	0	0	0	0	0	2,700	0	0	0
SBCAG	1914	Planning, programming, and monitoring				-848	0	-283	-283	-282	0	0	0	-848	0	0	0	0
SBCAG	1914	Planning, programming, and monitoring				1,099	0	239	239	239	240	142	0	1,099	0	0	0	0
		Subtotal, Highway Proposals				251	0	-44	-44	-43	240	142	0	251	0	0	0	0
	Total Propos	sed 2020 STIP Programming				251												
	Total 1 Topos	Joan Louis Crim 1 Togramming				201												

Notes: RTIP adopted on 11/21/19	
Balance of STIP County Share, Santa Barbara	
Total County Share, June 30, 2019	51,021
Total Now Programmed or Voted Since July 1, 2018	57,767
Unprogrammed Share Balance	0
Share Balance Advanced or Overdrawn	6,746
Proposed New Programming	251
Minimum	0
Target	251
Maximum	9,615
Under (Over) Target	0

						Sant	ta Cl	ara										
						Sall	la Ci	aıa	Project	ct Totale	by Fiscal	Voar			Projec	t Totals	hy Comn	onent
Agency	Rte	PPNO	Project	Ext	Del.	Voted	Total	Prior		21-22		23-24	24-25	R/W				R/W Sup Con Su
Highway Pro	niects:																	
MTC	<u> </u>	2144	Planning, programming, and monitoring			Aug-18	163	163	0	0	0	0	0	0	163	0	0	0
SCVTA			Planning, programming, and monitoring			Aug-18	783	783	0	0	0	0	0	0	783	0	0	0
SCVTA	loc		Rt 101/85 Silicon Valley Express Lns Program-Ph3 (SCCP)			Aug-18	14,268	14,268	0	0	0	0	0	368	13,900	0	0	0
SCVTA	loc	521C	Rt 680 Soundwalls, Capitol-Mueller (ext 6-18)	Jun-19		Jan-19	731	731	0	0	0	0	0	0	0	0	731	0
SCVTA	loc		Rt 85 Silicon Valley Express Lns Program-Ph4-Civil			May-19	600	600	0	0	0	0	0	600	0	0	0	0
SCVTA	loc	2015G	Rt 85 Silicon Valley Express Lns Program-Ph4-ETS			May-19	8,600	8,600	0	0	0	0	0	0	0	0	8,600	0
SCVTA			Rt101 Silicon Valley Express Lns Program-Ph5-Civil (APDE)			May-19	10,589	10,589	0	0	0	0	0	0	0	0	10,589	0
SCVTA	loc	503J	Rt 280 Soundwalls, Rt 87-Los Gatos Creek Bridge			Jun-19	833	833	0	0	0	0	0	0	0	833	0	0
SCVTA	loc	521C	Rt 680 Soundwalls, Capitol - Mueller			Oct-19	355	355	0	0	0	0	0	355	0	0	0	0
SCVTA	loc		Rt 101 Silicon Valley Express Lns Program-Ph5-ETS			Dec-19	10,188	10,188	0	0	0	0	0	0	0	0	10,188	0
SCVTA	loc	521C	Rt 680 Soundwalls, Capitol - Mueller				3,275	0	3,275	0	0	0	0	0	3,275	0	0	0
SCVTA	loc	2015F	Rt 85 Silicon Valley Express Lns Program-Ph4-Civil				2,300	2,300	0	0	0	0	0	0	2,300	0	0	0
SCVTA	loc	503J	Rt 280 Soundwalls, Rt 87-Los Gatos Creek Bridge				6,167	0	929	456	4,782	0	0	456	4,782	0	929	0
San Jose	loc	9035N	West San Carlos Urban Village Streetscape Improv				4,350	0	0	4,350	0	0	0	0	4,350	0	0	0
MTC		2144	Planning, programming, and monitoring				544	0	175		188	0	0	0	544	0	0	0
SCVTA		2255	Planning, programming, and monitoring				1,824	0	912	912	0	0	0	0	1,824	0	0	0
			Subtotal, Highway Projects				65,570	49,410	5,291	5,899	4,970	0	0	1,779	31,921	833	31,037	0
D-11 1 T		4																
Rail and Tra			DADT 5.4				00.700			00.700					00.700			0
SCVTA	raii	2147E	BART Extension, Berryessa - San Jose				29,702	0	0	29,702	0	0	0	0	29,702	0	0	0
			Subtotal, Rail & Transit Projects				29.702	0	0	29,702	0	0	0	0	29,702	0	0	0
			Subtotal, Rail & Transit Projects				29,702	U	U	29,702	U	U	U	U	29,702	U	U	U
	Total	Drogra	mmed or Voted since July 1, 2018				95.272											
	Total	riogra	inned of voted since odly 1, 2010				30,212											
	PRO	POSED	2020 PROGRAMMING															
Highway Pro	ject Pro	oosals:																
SCVTA			Rt101 Silicon Valley Express Lns Program-Ph5-Civil				7,961	0	4,754	0	3,207	0	0	4,754	3,207	0	0	0
MTC			Planning, programming, and monitoring				-544	0	-175	-181	-188	0	0	0	-544	0	0	0
MTC		2144	Planning, programming, and monitoring				939	0	175	181	188	194	201	0	939	0	0	0
SCVTA		2255	Planning, programming, and monitoring				-1,824	0	-912	-912	0	0	0	0	-1,824	0	0	0
SCVTA		2255	Planning, programming, and monitoring				2,405	0	912	912	112	0	469	0	2,405	0	0	0
			Subtotal, Highway Proposals				8,937	0	4,754	0	3,319	194	670	4,754	4,183	0	0	0
	Total	Propos	ed 2020 STIP Programming				8,937											
	Note																	

Notes:	
RTIP adopted on 12/18/19	
Balance of STIP County Share, Santa Clara	·
Total County Share, June 30, 2019	88,315
Total Now Programmed or Voted Since July 1, 2018	95,272
Unprogrammed Share Balance	0
Share Balance Advanced or Overdrawn	6,957
Proposed New Programming	8,937
Minimum	0
Target	12,569
Maximum	38,697
Under (Over) Target	3,632

2826 921 73A 73C 2732 2824 2826 2821 2823	Water Street, pavement rehabilitation (165-16)(ext 5-18) River St, Water St-Potrero St, pavement rehab Cruz511 Traveler Information Program Rt 17 to Soquel Corridor, chip seal	SB 184 SB 184 SB 184 SB 184 Dec-19 SOF	Del.	Aug-18 Aug-18 Jan-19 Aug-19	181 174 3,320 1,830	181 174 3,320	0 0 0	0 0	22-23 0 0		24-25 0 0	R/W 0 0	Projec Const	E & P	PS&E	R/W Sup	
2826 921 73A 73C 2732 2824 2826 2821 2823	Cruz511 Traveler Information Program Planning, programming, and monitoring Rt 1, 41 st-Soquel, aux lanes, bike/ped bridge (16S-16) Rt 1, State Park-Bay/Porter, aux lanes (APDE) Water Street, pavement rehabilitation (16S-16)(ext 5-18) River St, Water St-Potrero St, pavement rehab Cruz511 Traveler Information Program Rt 17 to Soquel Corridor, chip seal	SB 184 SB 184 SB 184 Dec-19 SOF SOF	Del.	Aug-18 Aug-18 Jan-19 Aug-19	181 174 3,320	181 174 3,320	0	0	0	0	0	0	181	0	0	0	
921 73A 73C 2732 2824 2826 2821 2823	Planning, programming, and monitoring Rt 1, 41 st-Soquel, aux lanes, bike/ped bridge (16S-16) Rt 1, State Park-Bay/Porter, aux lanes (APDE) Water Street, pavement rehabilitation (16S-16)(ext 5-18) River St, Water St-Potrero St, pavement rehab Cruz511 Traveler Information Program Rt 17 to Soquel Corridor, chip seal	SB 184 SB 184 Dec-19 SOF SOF		Aug-18 Jan-19 Aug-19	174 3,320	174 3,320	0	0	-	-	-	•			0	•	
921 73A 73C 2732 2824 2826 2821 2823	Planning, programming, and monitoring Rt 1, 41 st-Soquel, aux lanes, bike/ped bridge (16S-16) Rt 1, State Park-Bay/Porter, aux lanes (APDE) Water Street, pavement rehabilitation (16S-16)(ext 5-18) River St, Water St-Potrero St, pavement rehab Cruz511 Traveler Information Program Rt 17 to Soquel Corridor, chip seal	SB 184 SB 184 Dec-19 SOF SOF		Aug-18 Jan-19 Aug-19	174 3,320	174 3,320	0	0	-	-	-	•			0	•	
73A 73C 2732 2824 2826 2821 2823	Rt 1, 41 st-Soquel, aux lanes, bike/ped bridge (16S-16) Rt 1, State Park-Bay/Porter, aux lanes (APDE) Water Street, pavement rehabilitation (16S-16)(ext 5-18) River St, Water St-Potrero St, pavement rehab Cruz511 Traveler Information Program Rt 17 to Soquel Corridor, chip seal	SB 184 Dec-19 SOF SOF		Jan-19 Aug-19	3,320	3,320			0	0	0	n	17/	Λ	_		0
73C 2732 2824 2826 2821 2823	Rt 1, State Park-Bay/Porter, aux lanes (APDE) Water Street, pavement rehabilitation (16S-16)(ext 5-18) River St, Water St-Potrero St, pavement rehab Cruz511 Traveler Information Program Rt 17 to Soquel Corridor, chip seal	Dec-19 SOF SOF		Aug-19		- ,	0				0	U	1/4	U	0	0	0
2732 2824 2826 2821 2823	Water Street, pavement rehabilitation (16S-16)(ext 5-18) River St, Water St-Potrero St, pavement rehab Cruz511 Traveler Information Program Rt 17 to Soquel Corridor, chip seal	SOF SOF			1.830		U	0	0	0	0	750	0	0	2,570	0	0
2824 2826 2821 2823	River St, Water St-Potrero St, pavement rehab Cruz511 Traveler Information Program Rt 17 to Soquel Corridor, chip seal	SOF SOF		0-4-40		1,830	0	0	0	0	0	0	0	1,830	0	0	0
2826 2821 2823	Cruz511 Traveler Information Program Rt 17 to Soquel Corridor, chip seal	SOF		Oct-19	398	398	0	0	0	0	0	0	398	0	0	0	0
2821 2823	Rt 17 to Soquel Corridor, chip seal			Oct-19	775	775	0	0	0	0	0	0	775	0	0	0	0
2823					150	150	0	0	0	0	0	0	150	0	0	0	0
	Scotts Valley Area Routes, chin seal	SOF			800	800	0	0	0	0	0	0	800	0	0	0	0
2822		SOF			832	832	0	0	0	0	0	0	832	0	0	0	0
	Zayante Road Corridor, chip seal	SOF			950	950	0	0	0	0	0	0	950	0	0	0	0
4658	Rt 1/9 Intersection modifications (16S-16)(ext 6-19)	Feb-21	SOF		2,853	2,853	0	0	0	0	0	0	2,853	0	0	0	0
	Rt 1/Mar Vista bike/ped overcrossing (16S-16)	SOF			6,779	0	1,850	4,929	0	0	0	1,100	4,929	0	750	0	0
73A	Rt 1, 41 st-Soquel, aux lanes, bike/ped bridge (16S-16)				1,921	0	0	1,921	0	0	0	0	1,921	0	0	0	0
2825	Freedom Blvd, Alta Vista Av-Davis Av, reconstruct	SOF			1,550	0	0	1,550	0	0	0	0	1,550	0	0	0	0
413A	Watsonville-Harkins Slough Rd Bike/Ped OC (16S-16)				900	900	0	0	0	0	0	0	0	900	0	0	0
					409	0	137	136	136	0	0	0	409	0	0	0	0
	Subtotal, Highway Projects				23,822	13,163	1,987	8,536	136	0	0	1,850	15,922	2,730	3,320	0	0
ts:																	
	SC Metro Buses, refurbish			Oct-18	900	900	0	0	0	0	0	0	900	0	0	0	0
2828	SC Metro ITS Equipment			Oct-18	1,400	1,400	0	0	0	0	0	0	1,400	0	0	0	0
2829	SC Metro Revenue Vehicles, replacement (LPP)			Oct-18	870	870	0	0	0	0	0	0	870	0	0	0	0
	Subtotal, Rail & Transit Projects				3,170	3,170	0	0	0	0	0	0	3,170	0	0	0	0
rogra	nmed or Voted since July 1, 2018				26,992												
2 2 2	921 8: 827 828 829	921 Planning, programming, and monitoring Subtotal, Highway Projects SC Metro Buses, refurbish SC Metro ITS Equipment SC Metro Revenue Vehicles, replacement (LPP)	921 Planning, programming, and monitoring Subtotal, Highway Projects Signature Sc Metro Buses, refurbish 828 SC Metro ITS Equipment 829 SC Metro Revenue Vehicles, replacement (LPP) Subtotal, Rail & Transit Projects	921 Planning, programming, and monitoring Subtotal, Highway Projects Signature Science Scien	921 Planning, programming, and monitoring Subtotal, Highway Projects Signature Sc Metro Buses, refurbish 828 SC Metro ITS Equipment 829 SC Metro Revenue Vehicles, replacement (LPP) Subtotal, Rail & Transit Projects	921 Planning, programming, and monitoring 409 Subtotal, Highway Projects 23,822 \$\frac{\pmatrix}{2}\$ \$\frac{\pmatrix}{2}\$ 827 SC Metro Buses, refurbish Oct-18 900 828 SC Metro ITS Equipment Oct-18 1,400 829 SC Metro Revenue Vehicles, replacement (LPP) Oct-18 870 Subtotal, Rail & Transit Projects 3,170	921 Planning, programming, and monitoring 409 0 Subtotal, Highway Projects 23,822 13,163 Size 827 SC Metro Buses, refurbish Oct-18 900 900 828 SC Metro ITS Equipment Oct-18 1,400 1,400 829 SC Metro Revenue Vehicles, replacement (LPP) Oct-18 870 870 Subtotal, Rail & Transit Projects 3,170 3,170 3,170	921 Planning, programming, and monitoring 409 0 137 Subtotal, Highway Projects 23,822 13,163 1,987 Si: 827 SC Metro Buses, refurbish Oct-18 900 900 0 828 SC Metro ITS Equipment Oct-18 1,400 1,400 0 829 SC Metro Revenue Vehicles, replacement (LPP) Oct-18 870 870 0 Subtotal, Rail & Transit Projects 3,170 3,170 0	Planning, programming, and monitoring 409 0 137 136	Planning, programming, and monitoring 409 0 137 136 136	Planning, programming, and monitoring 409 0 137 136 136 0	Planning, programming, and monitoring 409 0 137 136 136 0 0	Planning, programming, and monitoring 409 0 137 136 136 0 0 0	Planning, programming, and monitoring 409 0 137 136 136 0 0 0 409	Subtotal, Highway Projects 23,822 13,163 1,987 8,536 136 0 0 0 409 0	Planning, programming, and monitoring 409 0 137 136 136 0 0 0 409 0 0	Planning, programming, and monitoring 409 0 137 136 136 0 0 0 409 0 0 0

Does Not Include ITIP Interregional Share Proposal (See Separate Listing) (\$1,000's)

				,	Sant	a C	ruz											
								Projec	t Totals	by Fisca	Year			Projec	t Totals I	by Comp	onent	
Rte	PPNO	Project	Ext	Del.	Voted	Total	Prior	20-21	21-22	22-23	23-24	24-25	R/W	Const	E&P	PS&E	R/W Sup	Con Sup
PROP	OSED	2020 PROGRAMMING																
t Prop	osals:																	
loc	4658	Rt 1/9 Intersection modifications (16S-16)(ext 6-19)	Feb-21	SOF		-2,853	-2,853	0	0	0	0	0	0	-2,853	0	0	0	0
loc	4658	Rt 1/9 Intersection modifications (16S-16)(ext 6-19)	Feb-21	SOF		2,853	0	2,853	0	0	0	0	0	2,853	0	0	0	0
loc	73A	Rt 1, 41 st-Soquel, aux lanes, bike/ped bridge (16S-16)				-1,921	0	0	-1,921	0	0	0	0	-1,921	0	0	0	C
1	73A	41 St-Soquel, aux Ins, bus on shoulder, bike/ped bridge (SB1)				6,835	0	0	6,835	0	0	0	0	6,835	0	0	0	0
loc	1968	Rt 1/Mar Vista bike/ped overcrossing (16S-16)	SOF			-6,779	0	-1,850	-4,929	0	0	0	-1,100	-4,929	0	-750	0	C
loc	1968	Rt 1/Mar Vista bike/ped overcrossing (16S-16)	SOF			6,779	0	0	1,850	4,929	0	0	1,100	4,929	0	750	0	C
	921	Planning, programming, and monitoring				-409	0	-137	-136	-136	0	0	0	-409	0	0	0	C
	921	Planning, programming, and monitoring				578	0	137	136	136	53	116	0	578	0	0	0	0
		Subtotal, Highway Proposals				5,083	-2,853	1,003	1,835	4,929	53	116	0	5,083	0	0	0	0
Total	Propos	ed 2020 STIP Programming				5,083												
	PROFICE IOC IOC IOC IOC	PROPOSED t Proposals: loc 4658 loc 4658 loc 73A 1 73A loc 1968 loc 1968 loc 921 921	loc 4658 loc 4658 Rt 1/9 Intersection modifications (16S-16)(ext 6-19) loc 73A 1 73A 1 St-Soquel, aux lanes, bike/ped bridge (16S-16) loc 1968 Rt 1/Mar Vista bike/ped overcrossing (16S-16) Rt 1/Mar Vista bike/ped overcrossing (16S-16) loc 1968 Rt 1/Mar Vista bike/ped overcrossing (16S-16) Planning, programming, and monitoring	PROPOSED 2020 PROGRAMMING t Proposals: loc 4658 loc 4658 Rt 1/9 Intersection modifications (16S-16)(ext 6-19) Feb-21 loc 73A 1 73A 1 41 st-Soquel, aux lanes, bike/ped bridge (16S-16) loc 1968 Rt 1/Mar Vista bike/ped overcrossing (16S-16) SOF Rt 1/Mar Vista bike/ped overcrossing (16S-16) Planning, programming, and monitoring Planning, programming, and monitoring Subtotal, Highway Proposals	Rte PPNO Project Ext Del. PROPOSED 2020 PROGRAMMING t Proposals: loc 4658 Rt 1/9 Intersection modifications (16S-16)(ext 6-19) Feb-21 SOF loc 73A Rt 1,41 st-Soquel, aux lanes, bike/ped bridge (16S-16) loc 1968 Rt 1/Mar Vista bike/ped overcrossing (16S-16) SOF loc 1968 Rt 1/Mar Vista bike/ped loc 1968 Rt 1/Mar Vista	Rte PPNO Project Ext Del. Voted PROPOSED 2020 PROGRAMMING t Proposals: loc 4658 Rt 1/9 Intersection modifications (16S-16)(ext 6-19) Feb-21 SOF loc 73A Rt 1, 41 st-Soquel, aux lanes, bike/ped bridge (16S-16) 1 73A 41 St-Soquel, aux lanes, bike/ped bridge (16S-16) loc 1968 Rt 1/Mar Vista bike/ped overcrossing (16S-16) SOF loc 1968 Rt 1/Mar Vista bike/ped overcrossing (16S-16) 921 Planning, programming, and monitoring Planning, programming, and monitoring Subtotal, Highway Proposals	Rte	PROPOSED 2020 PROGRAMMING	Project Ext Del. Voted Total Prior 20-21	Rte PPNO Project Ext Del. Voted Total Prior 20-21 21-22	Rte PPN0 Project Feb Project Proje	Rte PPN0 Project Ext Del. Voted Total Prior 20-21 21-22 22-23 23-24	Rte PPNO Project Fix Del. Voted Total Prior 20-21 21-22 22-23 23-24 24-25	Rte PPNO Project Fix Del. Voted Total Prior 20-21 21-22 22-23 23-24 24-25 R/W	Rte PPNO Project Feet Project Feet Project Project	Rte PPN0 Project P	Rte PNO Project Pr	Project Proj

Notes:

RTIP adopted on 12/5/19

PPNO 4658 - Cannot change prior year programming

PPNO 73A - Change implementing agency, add scope/funds, uncommitted funds, will seek SB1 funding

Balance of STIP County Share, Santa Cruz	
Total County Share, June 30, 2019	27,751
Total Now Programmed or Voted Since July 1, 2018	26,992
Unprogrammed Share Balance	759
Share Balance Advanced or Overdrawn	(
Proposed New Programming	5,083
Minimum	2,766
Target	5,083
Maximum	9,597
Under (Over) Target	0

1/30/2020

				Sł	nast	a											
							Projec	t Totals	by Fisca	l Year			Projec	t Totals I	y Comp	onent	
Agency	Rte PPNO	Project	Ext Del.	Voted	Total	Prior	20-21		22-23	23-24	24-25	R/W				R/W Sup	Con Sup
Highway Projec	cts:																
Caltrans	5 3445A	Redding-Anderson, 6-Ln(Ph1) (SHOPP)(TCEP)(supplemental)		Oct-18	5,593	5,593	0	0	0	0	0	0	5,593	0	0	0	0
Shasta RTPA	2368	Planning, programming, and monitoring		Jan-19	95	95	0	0	0	0	0	0	95	0	0	0	0
Redding		Downtown to Turtle Bay, non-motorized imprvmts		May-19	1,170	1,170	0	0	0	0	0	0	0	1,170	0	0	0
Shasta RTPA		Planning, programming, and monitoring		Oct-19	95	95	0	0	0	0	0	0	95	0	0	0	0
Redding		Sac River Trail to Downtown, strs ped improvs (ATP)(ext 5-19)	Jun-20		400	400	0	0	0	0	0	0	400	0	0	0	0
Redding	loc 2588	Downtown to Turtle Bay, non-motorized imprvmts			100	0	0	0	100	0	0	0	0	0	100	0	0
Caltrans		North Redding, 6-Lane (APDE)			1,600	1,600	0	0	0	0	0	0	0	1,600	0	0	0
Shasta RTPA		Planning, programming, and monitoring			438	0	146	146	146	0	0	0	438	0	0	0	0
		Subtotal, Highway Projects			9,491	8,953	146	146	246	0	0	0	6,621	2,770	100	0	0
	Total Progra	immed or Voted since July 1, 2018			9,491												
	PROPOSED	2020 PROGRAMMING															
Highway Projec	ct Proposals:																
Shasta County	loc 2604	Cottonwood Lasso, bicycle/pedestrian		NEW	494	0	0	0	494	0	0	0	0	494	0	0	0
Caltrans	5 3597	North Redding, 6-Lane (APDE)			-1,600	-1,600	0	0	0	0	0	0	0	-1,600	0	0	0
Caltrans	5 3597	Fix 5 Cascade Gateway			4,508	1,600	0	0	2,908	0	0	631	0	1,600	2,227	50	0
Shasta RTPA	2368	Planning, programming, and monitoring			-438	0	-146	-146	-146	0	0	0	-438	0	0	0	0
Shasta RTPA	2368	Planning, programming, and monitoring			619	0	146	146	146	57	124	0	619	0	0	0	0
		Subtotal, Highway Proposals			3,583	0	0	0	3,402	57	124	631	181	494	2,227	50	0
	Tatal Duama	and 2020 STIP Programming			2.502												
	i otal Propo	sed 2020 STIP Programming			3,583												

Notes:	
RTIP adopted on 12/10/19	
PPNO 3597 - Name change, adds funding to PSE & RW	
Balance of STIP County Share, Shasta	
Total County Share, June 30, 2019	9,468
Total Now Programmed or Voted Since July 1, 2018	9,491
Unprogrammed Share Balance	0
Share Balance Advanced or Overdrawn	23
Proposed New Programming	3,583
Minimum	1,107
Target	3,583
Maximum	8,408
Under (Over) Target	0

PPNO					a											
DDNO						Projec	t Totals	by Fisca	l Year			Projec	t Totals I	y Comp	onent	
FFINO	Project	Ext De	Voted	Total	Prior	20-21		22-23	23-24	24-25	R/W	Const	E&P	PS&E	R/W Sup	Con Sup
0L04	Planning, programming, and monitoring			72	0	36	36	0	0	0	0	72	0	0	0	0
	Subtotal, Highway Projects			72	0	36	36	0	0	0	0	72	0	0	0	0
l Progra	nmmed or Voted since July 1, 2018			72												
POSED	2020 PROGRAMMING															
posals:																
0L04	Planning, programming, and monitoring			-72	0	-36	-36	0	0	0	0	-72	0	0	0	0
0L04	Planning, programming, and monitoring			82	0	20	20	21	21	0	0	82	0	0	0	0
	Subtotal, Highway Proposals			10	0	-16	-16	21	21	0	0	10	0	0	0	0
l Propo	sed 2020 STIP Programming			10												
	PPOSED PPOSED PPOSAIS: 0L04	Subtotal, Highway Projects Il Programmed or Voted since July 1, 2018 POSED 2020 PROGRAMMING Planning, programming, and monitoring 0L04 Planning, programming, and monitoring Planning, programming, and monitoring	Subtotal, Highway Projects Il Programmed or Voted since July 1, 2018 IPOSED 2020 PROGRAMMING Doposals: OLO4 Planning, programming, and monitoring OLO4 Planning, programming, and monitoring Subtotal, Highway Proposals	Subtotal, Highway Projects If Programmed or Voted since July 1, 2018 IPOSED 2020 PROGRAMMING Doposals: OLO4 Planning, programming, and monitoring OLO4 Planning, programming, and monitoring Subtotal, Highway Proposals	Subtotal, Highway Projects 72 Il Programmed or Voted since July 1, 2018 72 IPOSED 2020 PROGRAMMING Doposals: OLO4 Planning, programming, and monitoring 7-72 OLO4 Planning, programming, and monitoring 82 Subtotal, Highway Proposals 10	Subtotal, Highway Projects 72 0 Il Programmed or Voted since July 1, 2018 72 IPOSED 2020 PROGRAMMING Doposals: OLO4 Planning, programming, and monitoring 72 0 OLO4 Planning, programming, and monitoring 82 0 Subtotal, Highway Proposals 10 0	Subtotal, Highway Projects 72 0 36 Il Programmed or Voted since July 1, 2018 POSED 2020 PROGRAMMING Doposals: 0L04 Planning, programming, and monitoring 0L04 Planning, programming, and monitoring 0L04 Planning, programming, and monitoring 10 0 -36 10 0 -16	Subtotal, Highway Projects 72 0 36 36 Il Programmed or Voted since July 1, 2018 POSED 2020 PROGRAMMING Doposals: 0L04 Planning, programming, and monitoring 0L04 Planning, programming, and monitoring 0L04 Planning, programming, and monitoring 0L04 Subtotal, Highway Proposals 10 0 -16 -16	Subtotal, Highway Projects 72 0 36 36 0 Programmed or Voted since July 1, 2018 72 Prosed 2020 PROGRAMMING	Subtotal, Highway Projects 72 0 36 36 0 0 Programmed or Voted since July 1, 2018 72 Prosed 2020 PROGRAMMING Planning, programming, and monitoring -72 0 -36 -36 0 0 OL04 Planning, programming, and monitoring 82 0 20 21 21 Subtotal, Highway Proposals 10 0 -16 -16 21 21	Subtotal, Highway Projects 72 0 36 36 0 0 0 0 Programmed or Voted since July 1, 2018 72 Prosed 2020 PROGRAMMING Planning, programming, and monitoring 72 0 -36 -36 0 0 0 0 OL04 Planning, programming, and monitoring 82 0 20 20 21 21 0 Subtotal, Highway Proposals 10 0 -16 -16 21 21 0	Subtotal, Highway Projects 72 0 36 36 0 0 0 Programmed or Voted since July 1, 2018 72	Subtotal, Highway Projects 72 0 36 36 0 0 0 0 72	Subtotal, Highway Projects 72 0 36 36 0 0 0 0 72 0	Subtotal, Highway Projects 72 0 36 36 0 0 0 72 0 0	Subtotal, Highway Projects 72 0 36 36 0 0 0 0 72 0 0 0 Programmed or Voted since July 1, 2018 72

Notes:	
RTIP adopted on 11/20/19	
Balance of STIP County Share, Sierra	
Total County Share, June 30, 2019	3,600
Total Now Programmed or Voted Since July 1, 2018	72
Unprogrammed Share Balance	3,528
Share Balance Advanced or Overdrawn	0
Proposed New Programming	10
Minimum	3,815
Target	4,226
Maximum	5,026
Under (Over) Target	4,216

Highway Projects: Montague loc 2522 6th & Ridgeview, rehab SOF Oct-18 40 40 0																			
									Projec	t Totals I	by Fiscal	Year			Project	t Totals	by Com	onent	
Agency	Rte	PPNO	Project	Ext	Del.	Voted	Total	Prior					24-25	R/W					Con Su
Highway Proje	cts:																		
Montague	loc	2522	6th & Ridgeview, rehab	SOF		Oct-18	40	40	0	0	0	0	0	0	0	0	40	0	(
Dorris	loc	2555	California Street Rehab	SOF		Oct-18	117	117	0	0	0	0	0	0	117	0	0	0	(
Etna	loc	2556	Howell Ave, rehab	SOF		Oct-18	30	30	0	0	0	0	0	0	0	0	30	0	(
Yreka	loc	2500	S. Oregon St and 4H Way, rehab	SOF		Dec-18	3	3	0	0	0	0	0	0	0	3	0	0	(
Siskiyou Co.	loc	2568	Ager Rd, rehab			Mar-19	1,867	1,867	0	0	0	0	0	0	1,867	0	0	0	(
Fort Jones	loc	2557	Matthews St & Carlock St, ped improvements (ext 6-19)	Aug-19	SOF	Aug-19	45	45	0	0	0	0	0	0	0	0	45	0	(
Yreka	loc	2500	S. Oregon St and 4H Way, rehab	SB 184		Aug-19	70	70	0	0	0	0	0	0	0	0	70	0	(
Siskiyou Co	loc	2553	Big Springs Rd, rehab, Phase 1			Aug-19	25	25	0	0	0	0	0	0	0	25	0	0	(
Montague	loc	2522	6th & Ridgeview, rehab	SOF		Dec-19	500	500	0	0	0	0	0	0	500	0	0	0	(
Etna	loc	2556	Howell Ave, rehab	SOF		Dec-19	375	375	0	0	0	0	0	0	375	0	0	0	
Weed	loc	2541	Vista Drive, rehab (ext 6-19)	Jun-20	SOF		544	544	0	0	0	0	0	0	544	0	0	0	(
Fort Jones	loc	2557	Matthews St & Carlock St, ped improvements	SOF			425	425	0	0	0	0	0	0	425	0	0	0	
Yreka	loc	2500	S. Oregon St and 4H Way, rehab	SOF			926	0	926	0	0	0	0	0	926	0	0	0	(
Montague	loc	2545	South 9th St, rehab	SOF			373	0	31	342	0	0	0	0	342	0	31	0	(
Siskiyou Co	loc	2553	Big Springs Rd, rehab, Phase 1				3,159	0	75	3,084	0	0	0	0	3,084	0	75	0	(
Tulelake	loc	2546	Various streets, overlay and rehab				835	33	60	742	0	0	0	0	742	33	60	0	(
Weed	loc	2521	Lincoln Rd, Union Ave, Angel Valley Rd, rehab	SOF			835	0	100	735	0	0	0	0	735	40	60	0	(
Mount Shasta	loc	2558	Mt. Shasta Blvd, rehab	SOF			294	0	0	294	0	0	0	0	271	4	19	0	(
Dunsmuir	loc	2554	Dunsmuir Road, rehab	SOF			239	0	0	22	217	0	0	0	217	0	22	0	(
			Subtotal, Highway Projects				10,702	4,074	1,192	5,219	217	0	0	0	10,145	105	452	0	
	Total	Progra	mmed or Voted since July 1, 2018				10,702												

	Siskiyou Project Totals by Fiscal Year Project Totals by Component																	
									Projec	t Totals	by Fiscal	Year			Projec	t Totals	by Comp	onent
Agency	Rte	PPNO	Project	Ext	Del.	Voted	Total	Prior	20-21	21-22		23-24	24-25	R/W				R/W Sup Con S
	PROF	POSED	2020 PROGRAMMING															
Highway Proje	ct Pror	osals:																
Siskiyou Co	loc	2553	Big Springs Rd, rehab, Phase 1				-3,159	0	-75	-3,084	0	0	0	0	-3,084	0	-75	0
Siskiyou Co	loc	2553	Big Springs Rd, rehab, Phase 1				3,609	0	75	3,534	0	0	0	0	3,534	0	75	0
Tulelake	loc	2546	Various streets, overlay and rehab				-802	0	-60	-742	0	0	0	0	-742	0	-60	0
Tulelake	loc	2546	Various streets, overlay and rehab				834	0	60	774	0	0	0	0	774	0	60	0
Weed	loc	2521	Lincoln Rd, Union Ave, Angel Valley Rd, rehab	SOF			-835	0	-100	-735	0	0	0	0	-735	-40	-60	0
Weed	loc	2521	Lincoln Rd, Union Ave, Angel Valley Rd, rehab	SOF			865	0	105	760	0	0	0	0	760	45	60	0
Mount Shasta	loc	2558	Mt. Shasta Blvd, rehab	SOF			-294	0	0	-294	0	0	0	0	-271	-4	-19	0
Mount Shasta	loc	2558	Mt. Shasta Blvd, rehab	SOF			294	0	0	23	271	0	0	0	271	4	19	0
Mount Shasta	loc	2594	Lake St, Mt. Shasta Blvd-Rockfellow, reconstruct			NEW	2,105	0	0	5	100	2,000	0	0	2,000	5	100	0
Siskiyou Co	loc	2603	Jackson Ranch Rd, rehab, 5-miles			NEW	2,011	0	0	25	75	1,911	0	0	1,911	25	75	0
Fort Jones	loc	2597	Dale Street and Mittan Way, rehab			NEW	166	0	0	0	0	17	149	0	149	0	17	0
Dorris	loc	2598				NEW	270	0	0	0	0	18	252	0	252	5		0
Etna	loc	2595	Main Street, Callahan-Church, rehab	SOF		NEW	585	0	0	0	0	57	528	0	528	0		0
Montague	loc	2596	South 12th and 14th Streets, rehab	SOF		NEW	348	0	0	0	0	23	325	0	325	0	23	0
Weed	loc	2602	Hillside Drive, rehab			NEW	565	0	0	0	0	55	510	0	510	0	55	0
Weed	loc	2498	Main Street, rehab			NEW	550	0	0	0	0	55	495	0	495	0	55	0
			Subtotal, Highway Proposals				7,112	0	5	266	446	4,136	2,259	0	6,677	40	395	0
	Total	Propos	sed 2020 STIP Programming				7,112											

Notes:	
RTIP adopted on 12/10/19	
Balance of STIP County Share, Siskiyou	
Total County Share, June 30, 2019	15,335
Total Now Programmed or Voted Since July 1, 2018	10,702
Unprogrammed Share Balance	4,633
Share Balance Advanced or Overdrawn	0
Proposed New Programming	7,112
Minimum	5,410
Target	7,112
Maximum	10,429
Under (Over) Target	0

						So	lano)											
									Proied	ct Totals	by Fiscal	Year			Proiec	Totals I	ov Comr	onent	
Agency	Rte	PPNO	Project	Ext	Del.	Voted	Total	Prior			22-23	23-24	24-25	R/W				R/W Sup	Con Su
Highway Proj	ects:																		
MTC		2152	Planning, programming, and monitoring			Aug-18	43	43	0	0	0	0	0	0	43	0	0	0	
STA		2263	Planning, programming, and monitoring			Aug-18	204	204	0	0	0	0	0	0	204	0	0	0	
Caltrans	80	5301L	Rt 80/680/12 Interchange (2nd Supplemental)			Dec-18	798	798	0	0	0	0	0	0	798	0	0	0	(
Caltrans	80	5301X	Rt 80/680/12 Interchange - Package 2A (18S-03)				9,000	9,000	0	0	0	0	0	0	0	0	9,000	0	
Vacaville	loc	5301V	Jepson Pkwy, 4-lane widen, Elmira Rd-New Ulatis Crk				9,296	0	9,296	0	0	0	0	0	9,296	0	0	0	(
Napa Co	loc	2130R	Silverado Trail repave, Phase L (Hardman-Oak Knoll)				98	0	98	0	0	0	0	0	98	0	0	0	(
Caltrans	12	2251A	Rt 12/Church Rd, intersection improvements				1,939	0	1,939	0	0	0	0	0	1,377	0	0	0	56
MTC		2152	Planning, programming, and monitoring				143	0	46	48	49	0	0	0	143	0	0	0	
STA		2263	Planning, programming, and monitoring				477	0	159	159	159	0	0	0	477	0	0	0	
			Subtotal, Highway Projects				21,998	10,045	11,538	207	208	0	0	0	12,436	0	9,000	0	562
							04.000												
	Iotal	Progra	mmed or Voted since July 1, 2018				21,998												
	PROF	POSED	2020 PROGRAMMING																
Highway Proj	ect Pron	oeale.																	
Napa Co			Silverado Trail, repave, Phase L (Hardman-Oak Knoll)			delete	-98	0	-98	0	0	0	0	0	-98	0	0	0	
Napa VTA			Napa Valley Vine Trail, St Helena-Calistoga, Class I (ATP)			NEW	98	0	98	0	0	0	0	0		0	0	0	
Caltrans			Rt 37/Fairgrounds Dr Interchange improvements			NEW	5.000	0	0	5,000	0	0	0	0	5.000	0	0	0	
Caltrans	80		Solano 80 Managed Lanes (SB1)			NEW	34.000	0	0		0	0	0	650		0	0	60	
Caltrans	12		Rt 12/Church Rd, intersection improvements				-1.939	0	-1,939	0	0	0	0	0	-1,377	0	0	0	-56
Caltrans			Rt 12/Church Rd, intersection improvements				1,939	0	0	1.939	0	0	0	0	0	0	0	0	1.93
MTC			Planning, programming, and monitoring				-143	0	-46	-48	-49	0	0	0	-143	0	0	0	
MTC			Planning, programming, and monitoring				247	0	46	48	49	51	53	0		0	0		
STA		2263					-477	0	-159	-159	-159	0	0	0	-477	0	0	0	
STA			Planning, programming, and monitoring				629	0	159	159	159	29	123	0		0	0	0	(
			Subtotal, Highway Proposals				39,256	0	-1,939	40,939	0	80	176	650	37,169	0	0	60	1,37
	Total	Propos	sed 2020 STIP Programming				39,256												
	· Otal						33,200												

Notes:	
RTIP adopted on 12/18/19	
PPNO 0658L - Uncommitted funds, will seek SB1 funding	
Balance of STIP County Share, Solano	
Total County Share, June 30, 2019	27,145
Total Now Programmed or Voted Since July 1, 2018	21,998
Unprogrammed Share Balance	5,147
Share Balance Advanced or Overdrawn	0
Proposed New Programming	39,256
Minimum	6,750
Target	10,261
Maximum	17,105
Under (Over) Target	(28,995)

						Sor	nom	a											
									Projec	ct Totals	by Fiscal	Year			Projec	t Totals	by Comp	onent	
Agency	Rte	PPNO	Project	Ext	Del.	Voted	Total	Prior	20-21		22-23	23-24	24-25	R/W				R/W Sup	Con Sup
Highway Pr	ojects:																		
MTC		2156	Planning, programming, and monitoring	SB 184		Aug-18	52	52	0	0	0	0	0	0	52	0	0	0	0
Caltrans	101	360H	Marin-Sonoma Narrows Petaluma BI IC(RW CCA 8-18)			close	3,339	3,339	0	0	0	0	0	3,339	0	0	0	0	0
SCTA		770E	Planning, programming, and monitoring				591	0	197	197	197	0	0	0	591	0	0	0	0
MTC		2156	Planning, programming, and monitoring				171	0	55	57	59	0	0	0	171	0	0	0	0
			Subtotal, Highway Projects				4,153	3,391	252	254	256	0	0	3,339	814	0	0	0	0
	Total	Progra	mmed or Voted since July 1, 2018				4,153												
	PROF	POSED	2020 PROGRAMMING																
Highway Pr	oiect Prop	osals:																	
SCTA			Planning, programming, and monitoring				-591	0	-197	-197	-197	0	0	0	-591	0	0	0	0
SCTA			Planning, programming, and monitoring				781	0	350	0	278	0	153	0	781	0	0	0	0
MTC		2156					-171	0	-55	-57	-59	0	0	0	-171	0	0	0	0
MTC		2156					295	0	55	57	59	61	63	0	295	0	0	0	0
			Subtotal, Highway Proposals				314	0	153	-197	81	61	216	0	314	0	0	0	0
	Total	Propos	sed 2020 STIP Programming				314												

Notes:		
RTIP adopted on 12/18/19		
Balance of STIP County Share, Sonoma		
Total County Share, June 30, 2019		(1,586)
Total Now Programmed or Voted Since July 1, 2018		4,153
Unprogrammed Share Balance		C
Share Balance Advanced or Overdrawn		5,739
Proposed New Programming		314
Minimum		0
Target		545
Maximum		8,955
Under (Over) Target		231

						Star	nisla	us											
									Projec	t Totals	by Fisca	l Year			Projec	t Totals	by Com	onent	
Agency	Rte	PPNO	Project	Ext	Del.	Voted	Total	Prior	20-21	21-22			24-25	R/W				R/W Sup	Con Su
Highway Project	cts:																		
StanCOG		9953	Planning, programming, and monitoring			Mar-19	165	165	0	0	0	0	0	0	165	0	0	0	
Modesto	loc	944M	Rt 132 2-lane exprsswy, N. Dakota Av-Rt 99 (Ph1)(TCEP)			Jun-19	40,419	40,419	0	0	0	0	0	0	40,419	0	0	0	
Caltrans	132	944M	2-lane expressway, N.Dakota Av-Rt 99 (Ph 1)(incr at 6-19 vote)			close	1,509	1,509	0	0	0	0	0	0	0	0	1,054	455	
StanCOG		9953	Planning, programming, and monitoring			Dec-19	165	165	0	0	0	0	0	0	165	0	0	0	
Stanislaus Co	loc	3047	McHenry Av, Rt 108 (Ladd/Patterson)-McHenry Bridge, widen				4,100	0	4,100	0	0	0	0	0	4,100	0	0	0	
StanCOG		9953	Planning, programming, and monitoring				760	0	253	253	254	0	0	0	760	0	0	0	
			Subtotal, Highway Projects				47,118	42,258	4,353	253	254	0	0	0	45,609	0	1,054	455	
	Total	Progra	mmed or Voted since July 1, 2018				47,118												
	PROF	POSED	2020 PROGRAMMING																
	<u> </u>																		
Highway Project			W. I. A. D. 100 (I. 11/D (I				4 400	0	-4.100	0	0	0	0	0	4 400	0	0	0	
Stanislaus Co Stanislaus Co	loc		McHenry Av, Rt 108 (Ladd/Patterson)-McHenry Bridge, widen				-4,100 4.860	0	,	0	0	0	0	0	-4,100 4,860	0	0	0	
Modesto	loc	3047 944A	McHenry Av, Rt 108 (Ladd/Patterson)-McHenry Bridge, widen			NEW	,	0	4,860	0	-	0	482		4,860	0	3.841	0	
StanCOG	IOC	944A 9953	Rt 132 4-lane exprsswy, Dakota Av-Needham St, Ph2			INEVV	4,323 -760	0	-253	-253	3,841 -254	0	482	482 0	Ū	0	3,841	0	
StanCOG			Planning, programming, and monitoring						214	214		215	215	0		0	0		
StaticOG		9953	Planning, programming, and monitoring				1,073	0	214	214	215	215	215	U	1,073	U	U	0	
			Subtotal, Highway Proposals				5,396	0	721	-39	3,802	215	697	482	1,073	0	3,841	0	
	Total	Propos	sed 2020 STIP Programming				5,396												

Notes:	
RTIP adopted on 11/20/19	
Balance of STIP County Share, Stanislaus	
Total County Share, June 30, 2019	46,248
Total Now Programmed or Voted Since July 1, 2018	47,118
Unprogrammed Share Balance	0
Share Balance Advanced or Overdrawn	870
Proposed New Programming	5,396
Minimum	1,094
Target	5,396
Maximum	13,780
Under (Over) Target	0

					Sı	utter	•											
								Projec	t Totals	by Fisca	l Year			Projec	t Totals I	by Com	ponent	
Agency	Rte PPNO	Project	Ext	Del.	Voted	Total	Prior	20-21	21-22	22-23	23-24	24-25	R/W				R/W Sup	Con Sup
Highway Pro	ojects:																	
SACOG	1L53	Planning, programming, and monitoring			Aug-18	38	38	0	0	0	0	0	0	38	0	0	0	0
SACOG	1L53	Planning, programming, and monitoring			Jun-19	38	38	0	0	0	0	0	0	38	0	0	0	0
SACOG	1L53	Planning, programming, and monitoring				173	0	58	58	57	0	0	0	173	0	0	0	0
		Subtotal, Highway Projects				249	76	58	58	57	0	0	0	249	0	0	0	0
	Total Progra	mmed or Voted since July 1, 2018				249												
	PROPOSED	2020 PROGRAMMING																
Highway Pro	oject Proposals:																	
SACOG	1L53	Planning, programming, and monitoring				-173	0	-58	-58	-57	0	0	0	-173	0	0	0	0
SACOG	1L53	Planning, programming, and monitoring				246	0	50	49	49	49	49	0	246	0	0	0	0
		Subtotal, Highway Proposals				73	0	-8	-9	-8	49	49	0	73	0	0	0	0
	Total Propos	sed 2020 STIP Programming				73												

Notes: RTIP adopted on 12/5/19	
Balance of STIP County Share, Sutter	
Total County Share, June 30, 2019	8,030
Total Now Programmed or Voted Since July 1, 2018	249
Unprogrammed Share Balance	7,781
Share Balance Advanced or Overdrawn	0
Proposed New Programming	73
Minimum	8,233
Target	9,222
Maximum	11,149
Under (Over) Target	9,149

						Taho	oe R	PA											
	Project Totals by Fiscal Year Project Totals by Component																		
Agency	Rte	PPNO	Project	Ext	Del.	Voted	Total	Prior	20-21	21-22	22-23	23-24	24-25	R/W	Const	E&P	PS&E	R/W Sup	Con Sup
Highway Proje	cts:																		
Placer County	cash	1520A	AB 3090 reimb(Rt 28, Kings Beach Ph2)(14S-032)			Jun-19	3,800	3,800	0	0	0	0	0	0	3,800	0	0	0	0
Placer County	cash	1520A	AB 3090 reimb(Rt 28, Kings Beach Ph2)(14S-032)			Oct-19	3,800	3,800	0	0	0	0	0	0	3,800	0	0	0	0
			Subtotal, Highway Projects				7,600	7,600	0	0	0	0	0	0	7,600	0	0	0	0
								·							·				
	Total	Progra	mmed or Voted since July 1, 2018				7,600												
	PROI	POSED	2020 PROGRAMMING																
Highway Proje	ct Pro	oosals:																	
			Subtotal, Highway Proposals				0	0	0	0	0	0	0	0	0	0	0	0	0
Rail and Trans	it Proje	ect Pro	posals:																
			Subtotal, Rail and Transit Proposals				0	0	0	0	0	0	0	0	0	0	0	0	0
	Total	Propos	sed 2020 STIP Programming				0												

Notes:	
Did not submit an RTIP	
Letter received on 12/12/19	
Balance of STIP County Share, Tahoe RPA	
Total County Share, June 30, 2019	5,295
Total Now Programmed or Voted Since July 1, 2018	7,600
Unprogrammed Share Balance	0
Share Balance Advanced or Overdrawn	2,305
Proposed New Programming	0
Minimum	0
Target	0
Maximum	0
Under (Over) Target	0

					Tel	ham	a											
								Proiec	t Totals	by Fisca	l Year			Proiec	t Totals b	v Comi	onent	
Agency	Rte	PPNO	Project	Ext Del.	Voted	Total	Prior			22-23		24-25	R/W		E&P			Con Sur
Highway Project																		
Tehama County	loc	2567	99W Gap Closure, Glenn Co Line-South Ave, rehab		Oct-18	200	200	0	0	0	0	0	0	0	200	0	0	0
Tehama County	loc		Evergreen Rd/Cottonwood Crk bridge, rplc (LBSRA)(16S-10)		OCI-10	2,795	2,795	0	0	0	0	0	0	-	0	0		_
Tehama County	loc		99W Gap Closure, Glenn Co Line-South Ave, rehab			150	150	0	0	0	0	0	0	_,	0	150	_	
							185	-				-		-			_	
Tehama County	loc		99W Corridor/Rt 5 opr & access imprvments (16S-9)			185		0	0	0	0	0	0	0	0	185		
Tehama County	loc		McCoy Rd low-water crossing & approaches (HBP)			683	0		0	0	0	0	-		0	0	-	_
Tehama County	loc		99W Gap Closure, Glenn Co Line-South Ave, rehab			8,350	0		0	0	0	0	0	8,350	0	0		
Tehama County	loc		99W Corridor/Rt 5 opr & access imprvments (16S-9)			5,688	0		0	0	0	0	0	5,688	0	0		
Tehama County	loc		Kirkwood Rd Bridge, Jewett Crk, HBP			265	0		0	0	0	0	0	265	0	0		
Red Bluff	loc		Baker Rd at Brickyard Creek Bridge (HBP)(16S-05)			136	0	-	0	130	0	0	0	130	0	6	_	
Tehama LTC		2063	Planning, programming, and monitoring			223	0	74	74	75	0	0	0	223	0	0	0	0
													_					<u></u>
			Subtotal, Highway Projects			18,675	3,330	15,066	74	205	0	0	0	18,134	200	341	0	0
	Total	Progra	mmed or Voted since July 1, 2018			18,675												
	PROF	POSED	2020 PROGRAMMING															
	1 101	COLD	2020 I ROOKAMMING															
Highway Project	t Prop	osals:																
Tehama County	loc	2567	99W Gap Closure, Glenn Co Line-South Ave, rehab			-8,350	0	-8,350	0	0	0	0	0	-8,350	0	0	0	0
Tehama County	loc	2567	99W Gap Closure, Glenn Co Line-South Ave, rehab			8,350	0	0	8,350	0	0	0	0	8,350	0	0	0	0
Tehama County	loc	2569	99W Corridor/Rt 5 opr & access impryments (16S-9)			-5,688	0	-5,688	0	0	0	0	0	-5,688	0	0	0	0
Tehama County	loc		99W Corridor/Rt 5 opr & access impryments (16S-9)			5,688	0	,	5,688	0	0	0	0	,	0	0	0	
Tehama County	loc		Kirkwood Rd Bridge, Jewett Crk, HBP			-265	0	-265	0	0	0	0	0	-265	0	0	0	
Tehama County	loc		Kirkwood Rd Bridge, Jewett Crk, HBP			265	0		265	0	0	0	0	265	0	0		
Red Bluff	loc		Baker Rd at Brickyard Creek Bridge (HBP)(16S-05)			-136	0	-6	0	-130	0	0	0	-130	0	-6	0	
Red Bluff	loc		Baker Rd at Brickyard Creek Bridge (HBP)(16S-05)			136	0	-	6	130	0	0	0	0	6	130		
City of Tehama	loc		B St. reconstruction		NEW	1,070	0	-	0	15	105	950	0	950	15	105	_	
Tehama LTC	.00		Planning, programming, and monitoring			-223	0	-	-74	-75	0	0	0	-223	0	0		
Tehama LTC			Planning, programming, and monitoring			314	0		74	75	28	63	0	314	0	0	-	
			g, F g										_					
			Subtotal, Highway Proposals			1,161	0	-14,309	14,309	15	133	1,013	0	911	21	229	0	0
	Total	Dronss	and 2020 STIP Programming			1 164												
	ı otal	ropos	sed 2020 STIP Programming			1,161												

Notes: RTIP adopted on 11/25/19		
Balance of STIP County Share, Tehama		
Total County Share, June 30, 2019		18,675
Total Now Programmed or Voted Since July 1, 2018		18,675
Unprogrammed Share Balance		0
Share Balance Advanced or Overdrawn		0
Proposed New Programming		 1,161
Minimum		651
Target		1,912
Maximum		4,370
Under (Over) Target		751

						Tr	inity	y											
									Projec	t Totals	by Fiscal	Year			Project	t Totals I	y Comp	onent	
Agency	Rte	PPNO	Project	Ext	Del.	Voted	Total	Prior	20-21	21-22	22-23	23-24	24-25	R/W		E&P			Con Sur
Highway Project	cts:																		
Trinity County	loc	2487	Lowden Park-Senior Center bike/ped lane			Aug-18	100	100	0	0	0	0	0	0	0	0	100	0	C
Trinity CTC		2066	Planning, programming, and monitoring			Aug-18	20	20	0	0	0	0	0	0	20	0	0	0	C
Trinity CTC		2066	Planning, programming, and monitoring			Jun-19	90	90	0	0	0	0	0	0	90	0	0	0	С
Caltrans	3	3716	Weaverville, Tom Bell Rd, left turn lanes (SHOPP)				700	700	0	0	0	0	0	0	700	0	0	0	C
Trinity County	loc	2421	Wildwood Rd, reconstruction, Segment 1				1,050	900	0	150	0	0	0	150	0	0	900	0	C
Trinity County	loc	2487	Lowden Park-Senior Center bike/ped lane				2,700	0	2,700	0	0	0	0	0	2,700	0	0	0	C
Trinity CTC		2066	Planning, programming, and monitoring				158	0	78	80	0	0	0	0	158	0	0	0	C
			Subtotal, Highway Projects				4,818	1,810	2,778	230	0	0	0	150	3,668	0	1,000	0	C
	Total	Progra	mmed or Voted since July 1, 2018				4,818												
	PROP	OSED	2020 PROGRAMMING																
Highway Project	ct Prop	osals:																	
Trinity County	loc	2487	Lowden Park-Senior Center bike/ped lane				-2,700	0	-2,700	0	0	0	0	0	-2,700	0	0	0	C
Trinity County	loc	2487	Lowden Park-Senior Center bike/ped lane				2,700	0	0	0	2,700	0	0	0	2,700	0	0	0	C
Caltrans	299	3771	Del Loma, 21.6-22.6, down river turnouts (SHOPP)			NEW	750	0	15	0	178	557	0	45	450	15	88	45	107
Trinity CTC		2066	Planning, programming, and monitoring				-158	0	-78	-80	0	0	0	0	-158	0	0	0	C
Trinity CTC		2066	Planning, programming, and monitoring				223	0	178	0	0	0	45	0	223	0	0	0	C
			Subtotal, Highway Proposals				815	0	-2,585	-80	2,878	557	45	45	515	15	88	45	107
	Total	Propos	ed 2020 STIP Programming				815												

Notes:	
RTIP adopted on 11/19/19	
Balance of STIP County Share, Trinity	
Total County Share, June 30, 2019	4,900
Total Now Programmed or Voted Since July 1, 2018	4,818
Unprogrammed Share Balance	82
Share Balance Advanced or Overdrawn	0
Proposed New Programming	815
Minimum	490
Target	1,385
Maximum	3,129
Under (Over) Target	570

Does Not Include ITIP Interregional Share Proposal (See Separate Listing) (\$1,000's)

					T	ular	е											
								Projec	t Totals	by Fisca	l Year			Projec	t Totals I	y Comp	onent	
Agency	Rte PPNO	Project	Ext	Del.	Voted	Total	Prior	20-21	21-22	22-23	23-24	24-25	R/W	Const	E&P	PS&E	R/W Sup	Con Sup
Highway Pro	oiects:																	
Caltrans		Tulare-Goshen, Middle Segment-Caldwell (RIP), 6-lane (RW CCA 8-18)			close	-650	-650	0	0	0	0	0	-600	0	0	0	-50	0
Caltrans	65 8650A	Terra Bella Expressway - Segment 1 (R/W CCA 6/19)			close	3,370	3,370	0	0	0	0	0	1,810	0	0	0	1,560	0
Caltrans		Tagus 6-Lane N/S widening, Prosperity Av-Av 280 (RIP)				14,888	6,888	8,000	0	0	0	0	5,850	8,000	0	425	613	0
Caltrans		Tulare 6-Lane N/S widening, Av 200-Prosperity Av (RIP)				2,150	0	2,150	0	0	0	0	0	0	2,150	0	0	0
Caltrans	99 6940	South Tulare Interchange, construct				9,500	4,000	0	5,500	0	0	0	4,000	0	0	4,000	1,500	0
Caltrans	99 6421	Caldwell Interchange, reconstruct				15,500	4,000	0	5,000	6,500	0	0	4,000	0	0	4,000	1,000	6,500
Caltrans	65 104	Realignment & Operational Improvements, PA&ED				5,650	5,650	0	0	0	0	0	0	0	5,650	0	0	0
		Subtotal, Highway Projects				50,408	23,258	10,150	10,500	6,500	0	0	15,060	8,000	7,800	8,425	4,623	6500
	Total Progra	mmed or Voted since July 1, 2018				50,408												
	PROPOSED	2020 PROGRAMMING																
																		-
	oject Proposals:	T 01 N/O 11 1 D " A A 000 (DID)				44.000	0.000	0.000	0	0	0	n	F 0F0	0.000	0	405	040	0
Caltrans		Tagus 6-Lane N/S widening, Prosperity Av-Av 280 (RIP)				-14,888	-6,888 3,797	-8,000 7,164	0	0	0	0	-5,850 2,759	-8,000 7,164	0	-425 425	-613 613	
Caltrans Caltrans		Tagus 6-Lane N/S widening, Prosperity Av-Av 280 (RIP) South Tulare Interchange, construct				10,961 -9,500	-4.000	7,104	-5,500	0	0	0	-4,000	7,164	0	-4,000	-1,500	_
Caltrans		Commercial Avenue Interchange, construct				18,900	6.000	5,500	7,400	0	0	0	3,100	0	0	6,000	2,400	
Caltrans	99 6421	Caldwell Interchange, reconstruct				-15,500	-4.000	0,500	-5,000	-6,500	0	0	-4.000	0	0	-4.000	-1,000	
Caltrans	99 6421	Caldwell Interchange, reconstruct				16.600	5.000	0	-5,000	4,600	7,000	0	3,000	0	0	5,000	1,600	
Caltrans		Realign & Op imprvmts (Oak St Roundabout), Phase 1			NEW	1.500	0,000	0	0	4,000	1,500	0	0,000	0	0	1,500	0	-
044110	23 10 17 (realign a op imprime (oak of realidaboat), i naoo i				.,000					.,500					.,000		
		Subtotal, Highway Proposals				8,073	-91	4,664	-3,100	-1,900	8,500	0	-4,991	-836	0	4,500	1,500	7,900
	Total Propos	sed 2020 STIP Programming				8,073												
	· ·	· •				,												

Notes: RTIP adopted on 10/21/19 PPNO 6940 - Name change, adds construction Proposal above Target Balance of STIP County Share, Tulare Total County Share, June 30, 2019 42,594 Total Now Programmed or Voted Since July 1, 2018 50,408 Unprogrammed Share Balance Share Balance Advanced or Overdrawn 7,814 Proposed New Programming 8,073 Minimum Target 10,340 Maximum Under (Over) Target (8,073)

				Tuc	lum	ne											
							Projec	t Totals	by Fisca	l Year			Projec	t Totals I	by Comp	onent	
Rte	PPNO	Project	Ext Del.	Voted	Total	Prior	20-21			23-24	24-25	R/W					Con Sup
ts:																	
	452	Planning, programming, and monitoring		Oct-18	32	32	0	0	0	0	0	0	32	0	0	0	0
108	3048	Peaceful Oaks Rd Interchange ramps			11,467	11,467	0	0	0	0	0	220	7,872	226	1,315	165	1,669
	452	Planning, programming, and monitoring			33	33	0	0	0	0	0	0	33	0	0	0	0
loc					336	336	0	0	0	0	0	0	336	0	0	0	0
loc					3,284	0	0	0	3,284	0	0	0	3,284	0	0	0	0
	452	Planning, programming, and monitoring			174	0	58	58	58	0	0	0	174	0	0	0	0
		Subtotal, Highway Projects			15,326	11,868	58	58	3,342	0	0	220	11,731	226	1,315	165	1669
Total	Progra	mmed or Voted since July 1, 2018			15,326												
PROP	OSED	2020 PROGRAMMING															
t Prop	osals:																
						0				0	0	0		0	0		
	452	Planning, programming, and monitoring			246	0	50	49	49	49	49	0	246	0	0	0	0
		Subtotal, Highway Proposals			72	0	-8	-9	-9	49	49	0	72	0	0	0	0
Total	Propos	sed 2020 STIP Programming			72												
	108 loc loc Total	ts: 452 108 3048 452 loc 3400 loc 235 452 Total Progra PROPOSED t Proposals: 452 452	ts: 452 Planning, programming, and monitoring Peaceful Oaks Rd Interchange ramps 452 Planning, programming, and monitoring loc 3400 Rt 49 (Washington-Stockton Corridor) Transit Improv (ATP) loc 235 Mono Way op improvements (Rt 108 relinq) 452 Planning, programming, and monitoring Subtotal, Highway Projects Total Programmed or Voted since July 1, 2018 PROPOSED 2020 PROGRAMMING t Proposals: 452 Planning, programming, and monitoring 452 Planning, programming, and monitoring	ts: 452 Planning, programming, and monitoring Peaceful Oaks Rd Interchange ramps 452 Planning, programming, and monitoring Rt 49 (Washington-Stockton Corridor) Transit Improv (ATP) loc 235 Mono Way op improvements (Rt 108 relinq) 452 Planning, programming, and monitoring Subtotal, Highway Projects Total Programmed or Voted since July 1, 2018 PROPOSED 2020 PROGRAMMING t Proposals: 452 Planning, programming, and monitoring Planning, programming, and monitoring Subtotal, Highway Proposals Subtotal, Highway Proposals	Rte PPNO Project Ext Del. Voted ts: 452 Planning, programming, and monitoring Oct-18 108 3048 Peaceful Oaks Rd Interchange ramps 452 Planning, programming, and monitoring loc 3400 Rt 49 (Washington-Stockton Corridor) Transit Improv (ATP) loc 235 Mono Way op improvements (Rt 108 relinq) 452 Planning, programming, and monitoring Subtotal, Highway Projects Total Programmed or Voted since July 1, 2018 PROPOSED 2020 PROGRAMMING t Proposals: 452 Planning, programming, and monitoring 452 Planning, programming, and monitoring Subtotal, Highway Proposals Subtotal, Highway Proposals	Rte PPNO Project Ext Del. Voted Total ts: 452 Planning, programming, and monitoring Oct-18 32 108 3048 Peaceful Oaks Rd Interchange ramps 11,467 452 Planning, programming, and monitoring 33 loc 3400 Rt 49 (Washington-Stockton Corridor) Transit Improv (ATP) 336 loc 235 Mono Way op improvements (Rt 108 relinq) 3,284 452 Planning, programming, and monitoring 174 Subtotal, Highway Projects 15,326 Total Programmed or Voted since July 1, 2018 15,326 PROPOSED 2020 PROGRAMMING t Proposals: 452 452 Planning, programming, and monitoring -174 452 Planning, programming, and monitoring -174 452 Planning, programming, and monitoring -246 Subtotal, Highway Proposals 72	ts: 452 Planning, programming, and monitoring Oct-18 32 32 108 3048 Peaceful Oaks Rd Interchange ramps 11,467 11,467 11,467 452 Planning, programming, and monitoring 33 33 loc 3400 Rt 49 (Washington-Stockton Corridor) Transit Improv (ATP) 336 336 loc 235 Mono Way op improvements (Rt 108 relinq) 3,284 0 452 Planning, programming, and monitoring 174 0 Subtotal, Highway Projects 15,326 11,868 Total Programmed or Voted since July 1, 2018 15,326 PROPOSED 2020 PROGRAMMING * Planning, programming, and monitoring -174 0 452 Planning, programming, and monitoring -174 0 452 Planning, programming, and monitoring 246 0 Subtotal, Highway Proposals 72 0	Project Ext Del. Voted Total Prior 20-21	Project Totals	Rte PPNO Project Ext Del. Voted Total Prior 20-21 21-22 22-23	Rte PPNO Project Ext Del. Voted Total Prior 20-21 21-22 22-23 23-24	Rte PPNO Project Ext Del. Voted Total Prior 20-21 21-22 22-23 23-24 24-25	Rte PPNO Project Ext Del. Voted Total Prior 20-21 21-22 22-23 23-24 24-25 R/W	Project Rte PPNO Project Ext Del. Voted Total Prior 20-21 21-22 22-23 23-24 24-25 R/W Const	Rte PPNO Project Ext Del. Voted Total Prior 20-21 21-22 22-23 23-24 24-25 R/W Const E.8 Project E.	Rte PNO Project Fix Del. Voted Total Prior 20-21 21-22 22-23 23-24 24-25 RW Const E& P PS&E	Rte PNO Project

Notes:		
RTIP adopted on 12/11/19		
Balance of STIP County Share, Tuolumne		
Total County Share, June 30, 2019		14,582
Total Now Programmed or Voted Since July 1, 2018		15,326
Unprogrammed Share Balance		0
Share Balance Advanced or Overdrawn		744
Proposed New Programming		72
Minimum		0
Target		886
Maximum		2,810
Under (Over) Target		814

						Ve	ntur	a											
									Project	t Totals	by Fisca	l Year			Projec	t Totals	by Com	ponent	-
Agency	Rte	PPNO	Project	Ext	Del.	Voted	Total	Prior	20-21	21-22	22-23	23-24	24-25	R/W					Con Sup
Highway Pr	ojects:																		
VCTC		9002	Planning, programming, and monitoring			Jun-19	412	412	0	0	0	0	0	0	412	0	0	0	0
VCTC		9002	Planning, programming, and monitoring				1,256	0	419	419	418	0	0	0	1,256	0	0	0	0
			Subtotal, Highway Projects				1,668	412	419	419	418	0	0	0	1,668	0	0	0	0
	Total	Progra	mmed or Voted since July 1, 2018				1,668												
	PROP	OSED	2020 PROGRAMMING																
Highway Pr	oject Prop	osals:																	
VCTC		9002	Planning, programming, and monitoring				-1,256	0	-419	-419	-418	0	0	0	-1,256	0	0	0	0
VCTC		9002	Planning, programming, and monitoring				1,774	0	401	401	308	308	356	0	1,774	0	0	0	0
			Subtotal, Highway Proposals				518	0	-18	-18	-110	308	356	0	518	0	0	0	0
	Total	Propos	sed 2020 STIP Programming				518												

Notes: RTIP adopted on 9/6/19	
Balance of STIP County Share, Ventura	
Total County Share, June 30, 2019	59,614
Total Now Programmed or Voted Since July 1, 2018	1,668
Unprogrammed Share Balance	57,946
Share Balance Advanced or Overdrawn	0
Proposed New Programming	518
Minimum	61,193
Target	68,307
Maximum	82,172
Under (Over) Target	67,789

						Y	olo												
									Projec	t Totals I	y Fiscal	Year			Projec	t Totals b	y Comp	onent	
Agency	Rte	PPNO	Project	Ext	Del.	Voted	Total	Prior	20-21	21-22	22-23	23-24	24-25	R/W	Const	E&P	PS&E	R/W Sup	Con Sup
Highway Project	cts:																		
SACOG	T	0L37	Planning, programming, and monitoring			Aug-18	80	80	0	0	0	0	0	0	80	0	0	0	0
SACOG		0L37				Jun-19	79	79	0	0	0	0	0	0	79	0	0	0	0
W Sacramento	loc	1925		Dec-20			3,281	3,281	0	0	0	0	0	0	3,281	0	0	0	0
Woodland	loc	8727	East Main St improvements, East St-Pioneer Ave				2,456	2,456	0	0	0	0	0	0	2,456	0	0	0	0
SACOG		0L37	Planning, programming, and monitoring				363	0	121	121	121	0	0	0	363	0	0	0	0
			Subtotal, Highway Projects				6,259	5,896	121	121	121	0	0	0	6,259	0	0	0	0
	Total	Progra	mmed or Voted since July 1, 2018				6,259												
	PROF	POSED	2020 PROGRAMMING																
Highway Project	ct Pror	oeale.																	
Davis	loc	1810	Rt 80/Richards Blvd interchange improvements			NEW	7,700	0	7,700	0	0	0	0	0	7,700	0	0	0	0
Woodland	loc	1811	Gibson Road, rehab and bike/ped imrpovements			NEW	3,933	0	0	3,933	0	0	0	0	3,933	0	0	0	0
SACOG		0L37	Planning, programming, and monitoring				-363	0	-121	-121	-121	0	0	0	-363	0	0	0	0
SACOG		0L37					517	0	104	103	103	103	104	0	517	0	0	0	0
			Subtotal, Highway Proposals				11,787	0	7,683	3,915	-18	103	104	0	11,787	0	0	0	0
	Total	Propos	sed 2020 STIP Programming				11,787												
	IN A																		

Notes: RTIP adopted on 12/5/19	
Balance of STIP County Share, Yolo	
Total County Share, June 30, 2019	19,572
Total Now Programmed or Voted Since July 1, 2018	6,259
Unprogrammed Share Balance	13,313
Share Balance Advanced or Overdrawn	0
Proposed New Programming	11,787
Minimum	14,259
Target	16,332
Maximum	20,371
Under (Over) Target	1 515

						Υ	uba												
									Projec	t Totals	by Fiscal	Year			Projec	t Totals	by Com	onent	-
Agency	Rte	PPNO	Project	Ext	Del.	Voted	Total	Prior	20-21	21-22	22-23	23-24	24-25	R/W	Const	E&P	PS&E	R/W Sup	Con Sur
Highway Proje	ects:																		
SACOG		0L41	Planning, programming, and monitoring			Aug-18	29	29	0	0	0	0	0	0	29	0	0	0	
SACOG		0L41	Planning, programming, and monitoring			Jun-19	29	29	0	0	0	0	0	0	29	0	0	0	0
Yuba County	loc	2019	North Beale Rd, complete streets, Phase 2				1,200	0	1,200	0	0	0	0	0	1,200	0	0	0	0
SACOG		0L41	Planning, programming, and monitoring				133	0	45	44	44	0	0	0	133	0	0	0	0
			Subtotal, Highway Projects				1,391	58	1,245	44	44	0	0	0	1,391	0	0	0	0
	Total	Progra	mmed or Voted since July 1, 2018				1,391												
	PROF	OSED	2020 PROGRAMMING																
Highway Proje	ect Prop	osals:																	
Yuba County	loc		North Beale Rd, complete streets, Phase 2				-1,200	0	-1,200	0	0	0	0	0	-1,200	0	0	0	0
Yuba County	loc		North Beale Rd, complete streets, Phase 2				4,529	0	4,529	0	0	0	0	0		0	0	0	
SACOG		0L41	Planning, programming, and monitoring				-133	0	-45	-44	-44	0	0	0	-133	0	0	0	0
SACOG		0L41	Planning, programming, and monitoring				189	0	38	38	38	37	38	0	189	0	0	0	0
			Subtotal, Highway Proposals				3,385	0	3,322	-6	-6	37	38	0	3,385	0	0	0	0
	Total	Propos	sed 2020 STIP Programming				3,385												

Notes:	
RTIP adopted on 12/5/19	
Balance of STIP County Share, Yuba	
Total County Share, June 30, 2019	13,872
Total Now Programmed or Voted Since July 1, 2018	1,391
Unprogrammed Share Balance	12,481
Share Balance Advanced or Overdrawn	0
Proposed New Programming	3,385
Minimum	13,545
Target	14,304
Maximum	15,783
Under (Over) Target	10,919

2020 SUMMARY OF ITIP SHARE PROPOSAL

Does Not Include County Share Proposals (See Separate Listings) (\$1,000's)

					Inte	rre	gion	al Pr	ogra	am										
										Proje	ct Totals	by Fiscal Y	'ear			Projec	t Totals b	y Compo	nent	
County	Agency	Rte	PPNO	Project	Ext	Del.	Voted	Total	Prior	20-21	21-22	22-23	23-24	24-25	R/W	Const	E&P	PS&E	R/W Sup	Con Su
	Highway	Projects																		
San Bernardino	Caltrans			4-lane expressway, Kramer Junction Phase 1 (CMGC)			Aug-17	244,936	244.936	0	0	0	0	0	24.697	172.630	8.934	12.580	6,095	20.000
Sacramento	Caltrans	te		Sacramento 99 Corridor native planting (CCA 8-18)			close	-2	-2	0	_	0	0	0	0	0	0,004	0	-2	20,000
Tulare	Caltrans	99		Tulare-Goshen, Middle Segment-Caldwell (IIP), 6-lanes (CCA 8-18)			close	-650	-650	0	-	0	0	0	-600	0	0	0	-50	
Ventura/Sta Barb		101		HOV lanes. Mussel Shoals-Casitas Pass Rd (CCA 8-18)			close	-130	-130	0	-	0	0	0	-130	0	0	0	00	
Santa Barbara	Caltrans			HOV lanes, Carpinteria-Summerland, Segs 4A-4C (IIP) (18S-04)			close	0	0	0	-	0	0	0	0	0	0	0	0	
Marin	Caltrans	101		San Antonio Road curve correction (IIP)(supplemental)			Oct-18	9.336	9.336	0	_	0	0	0	0	9.336	0	0	0	
San Bernardino	Caltrans	15		Route 15 Widening Phase 2 (Supplemental-IIP)			Dec-18	13.056	13.056	0		0	0	0	0	9.076	0	0	0	3.980
Butte	Caltrans	70		Passing Lanes, Palermo-Ophir, Seg 1 (IIP)(SHOPP)			Mar-19	4.070	4.070	0	-	0	0	0	0	3,000	0	145	225	700
Merced	Caltrans			Livingston 6-lane widening, northbound (IIP)(TCEP)			Mar-19	2.860	2.860	0		0	0	0	-	0,000	800	2.050	10	700
Glenn	Caltrans	5		Native Tree Planting (RW CCA 6-19)			close	-1	-1	0	-	0	0	0	0	0	000	2,030	-1	
San Luis Obispo		46		Landscape Mitigation (IIP)(split fr 226C)(RW CCA 6-19)			close	-8	-8	0	_	0	0	0	0	0	0	0	-8	,
Kern	Caltrans			Freeman Gulch widening - Sgmt 1 (IIP 40%)(RW CCA 6-19)			close	3.974	3.974	0	-	0	0	0	2.498	0	0	1.000	476	(
Los Angeles	Caltrans		2808A				close	151	151	0	-	0	0	0	151	0	0	0,000	0	(
San Bernardino	Caltrans	138		Widening, LA Co-Rt 15, Segment 1 (IIP) (RW CCA 6-19)			close	4,833	4,833	0	-	0	0	0		0	0	0	630	
San Diego	Caltrans	te	1008				close	-20	-20	0	-	0	0	0	4,203	0	0	0	-20	
Lake	Caltrans	29		Widen to 4 lanes, Segment 2C (IIP)(\$3,075 incr at vote)			Jun-19	17,755	17,755	0	-	0	0	0	1,309	14,296	0	750	150	1,250
Lake	Caltrans			Widen to 4 lanes, Segment 2C (IIF) (\$5,075 line at vote)			Jun-19	17,733	17,733	0		0	0	0	1,309	14,290	0	7.50	130	1,250
San Mateo	Caltrans	101		Mngd Lns,28 mi (Whipple-Rt380)(IIP)(SCCP,LPP)18S-11 (APDE)			Oct-19	18.000	18,000	0		0	0	0	0	0	0	18,000	0	- 3
Humboldt	Caltrans	101		Eureka-Arcata corridor-Mitigation (split from 72)(IIP)			OCI-19	11,160	11,160	0	-	0	0	0		6,551	646	956	251	1.020
San Benito	Caltrans	156		4-lane expressway, San Juan Bautista (IIP)				81,554	81.554	0	-	0	0	0	7	33,000	3,936	8.410	2,720	11.000
Butte	Caltrans			Passing Lanes, Cox-Palermo, Seg 2 (IIP)(SHOPP)				6,600	1,800	4,800	-	0	0	0	900	4,200	3,930	400	500	600
Butte	Caltrans	70						10.900	-	4,600		0	0	0	650	7.500	300	600		1.100
Fresno	Caltrans	41		Passing Lanes, East Gridley-Co Line, Seg 3 (IIP)(SHOPP)				8.000	2,300 8.000	0	-,	0	0	0		7,500	0	3.000	750 1,500	1,100
Humboldt		101		Excelsior Expressway (IIP)				26,482	2,141	24.341	-	0	0	0	3,500	22.682	0	1,983	1,500	1.659
	Caltrans			Eureka-Arcata corridor improvement (IIP)				- 7 -	,	, -	-		-		9,920	7		,		,
Inyo	Caltrans	395		Olancha-Cartago 4-lane expressway (IIP 40%)				67,607	17,992	0	,	0	0	0	- 1	44,435	3,748	2,924	1,400	5,180
Kern	Caltrans			Freeman Gulch widening - Segment 2 (IIP 40%)				1,481	1,481			0	0	0	0	0	0	1,481	0	- (
Kern	Caltrans			Widen to 4 lanes, Seg. 4A, Lost Hill Rd to E of I-5 (IIP)				400	400	0	-	0	0	0	0	0	0	400	0	(
Lake	Caltrans	29	3122					5,100	5,100	0	-	0	0	0	0	0	0	5,100	0	
Lake	Caltrans	29	3121					5,100	5,100	0	-	0	0	0			0	5,100	0	
Madera	Caltrans	99		South of Madera, Ave 7-Ave 12, 6-Lane widen (APDE)				12,000	3,000	0	-,	0	0	0	0	0 450	3,000	9,000	0	
Merced	Caltrans	99		Livingston 6-lane widening, southbound				38,950	5,000	0	,	0	0	0		29,450	1,700	3,000	100	4,500
Monterey	Caltrans	156		4-lane expressway, Castroville-Prunedale, env				7,700	7,700	70.404	-	0	0	0		0	7,700	0	0 700	14.00
San Luis Obispo		46		Cholame, convert to 4-lane expressway				103,021	30,600	72,421	0	0	0	0	14,000	61,200	0	13,900	2,700	11,221
San Luis Obispo				Route 46/41 Wye, convert to 4-lane expressway (IIP)				133,700	25,000		108,700	0	0	0	9,400	95,300	0	13,200	2,400	13,400
San Luis Obispo				Route 46 Antelope Grade, convert to 4-lane expressway				15,494	0	0	,	0	0	0	3,024	0	0	10,300	2,170	
Santa Barbara	Caltrans			HOV lanes, Montecito-SB, Segs 4D-4E (IIP)				600	600	0	-	0	0	0	0	0	600	0	0	
Santa Barbara	Caltrans			HOV Lns-Carpinteria (Segment 4A) SB Co (18S-04)				2,495	2,495	0		0	0	0	0	0	495	2,000	0	
Santa Barbara	Caltrans			HOV Lns-Padaro (Segment 4B) SB Co (18S-04)				3,475	3,475	0		0	0	0		0	475	3,000	0	
Santa Barbara	Caltrans			HOV Lns-Summerland (Segment 4C) SB Co (18S-04)				430	430	0	-	0	0	0		0	430	0	0	
Tulare	Caltrans		6400G	3, 1 ,				82,325	11,325	71,000	-	0	0	0	4,750	59,000	0	5,525	1,050	12,000
Tulare	Caltrans	99	6369	Tulare 6-Lane N/S widen, Av 200-Prosperity Av (IIP)(APDE)				8,000	0	2,000	0	6,000	0	0	0	0	2,000	6,000	0	
								050.05-	= 4 = 0.5 -		005 05-	0.000			100.05=		0.1.75	100.00:		
				Subtotal, Interregional Highway Projects				950,930	545,009	174,562	225,359	6,000	0	0	102,697	571,796	34,764	130,804	23,204	87,665

2020 SUMMARY OF ITIP SHARE PROPOSAL

Does Not Include County Share Proposals (See Separate Listings) (\$1,000's)

					Inte	erre	gior	nal Pr	ogra	am										
										Proje	ct Totals I	by Fiscal	Year			Projec	t Totals I	y Compo	onent	
County	Agency	Rte	PPNO	Project	Ext	Del.	Voted	Total	Prior	20-21	21-22	22-23	23-24	24-25	R/W	Const	E&P	PS&E	R/W Sup	Con Sur
	Intercity Ra	il (Pub	lic Tran	sportation) Projects																
Orange	SCRRA	rail	2107	Passing Siding, Laguna Niguel-San Juan Capistrano			Aug-18	3,000	3,000	0	0	0	0	0	0	3,000	0	0	0	C
San Diego	SANDAG	rail	2190	San Onofre to Pulgas Double Track Phase 2			Aug-18	1,177	1,177	0	0	0	0	0	0	0	0	1,177	0	C
San Luis Obispo	LOSSAN	rail	2195	Central Coast Layover Facility Expansion			Oct-18	3,500	3,500	0	0	0	0	0	0	0	3,500	0	0	(
San Diego	SANDAG	rail	2108	Del Mar Bluffs Stabilization 4 (ext 6-18)	Apr-19		Mar-19	2,000	2,000	0	0	0	0	0	0	2,000	0	0	0	C
Various	SJJPA	rail	2065R	Raised Platform Improvements				18,000	0	0	0	18,000	0	0	0	17,500	0	500	0	C
Los Angeles	LACMTA	rail	2002A	Rosecrans/Marquardt Grade Separation (TCEP)				7,000	7,000	0	0	0	0	0	0	7,000	0	0	0	C
Various	Caltrans	rail	2194A	Coast Subdivision PTC Implementation (TIRCP) (18S-13)				4,637	4,637	0	0	0	0	0	0	4,637	0	0	0	C
San Luis Obispo	LOSSAN	rail	2195	Central Coast Layover Facility Expansion				8,000	0	8,000	0	0	0	0	0	8,000	0	0	0	(
Los Angeles	Caltrans	rail	2098	Raymer to Bernson Double Track				60,820	0	60,820	0	0	0	0	0	60,820	0	0	0	C
San Diego	SANDAG	rail	2190	San Onofre to Pulgas Double Track Phase 2				28,863	0	0	28,863	0	0	0	0	28,863	0	0	0	C
Alameda	Caltrans	rail	2194	Coast Subdivision Rail Corridor Improvements (18S-13)				15,363	0	0	15,363	0	0	0	0	15,363	0	0	0	C
Fresno	Caltrans	rail	2191	San Joaquin Corridor 2nd Platforms				36,000	0	0	2,000	34,000	0	0	0	34,000	100	1,900	0	C
				Subtotal, PTA Projects, Intercity Rail				188,360	21,314	68,820	46,226	52,000	0	0	0	181,183	3,600	3,577	0	С
		Total	Progran	nmed or Voted since July 1, 2018				1,139,290	566,323	243,382	271,585	58,000	0	0	102,697	752,979	38,364	134,381	23,204	87,665

2020 SUMMARY OF ITIP SHARE PROPOSAL

Does Not Include County Share Proposals (See Separate Listings) (\$1,000's)

					Inte	rre	gion	al Pr	ogra	am										
										Proie	ect Totals	by Fiscal	Year			Project	Totals b	y Compo	nent	
County	Agency	Rte	PPNO	Project	Ext	Del.	Voted	Total	Prior	20-21			23-24	24-25	R/W			PS&E		Con Sup
				2020 PROGRAMMING																
	Highway F																			
	Caltrans			Widen to 4 lanes, Seg. 4A, Lost Hill Rd to E of I-5 (IIP)				-400	-400	0		-	0	0	_	0	0	-400	0	0
	Caltrans	46	3386C	Widen to 4 lanes, Seg. 4A, Lost Hill Rd to E of I-5 (IIP)			close	400	400	0	_		0	0		0	0	400	0	0
	Caltrans			HOV lanes, Montecito-SB, Segs 4D-4E (IIP)				-600	-600	0	_		0	0	0	0	-600	0	0	0
Santa Barbara	Caltrans	101		HOV lanes, Montecito-SB, Segs 4D-4E (IIP)			close	600	600	0	0	0	0	0	0	0	600	0	0	0
Humboldt	Caltrans	101	72	Eureka-Arcata corridor improvement (IIP)				-26,482	-2,141	-24,341	0	0	0	0	0	-22,682	0	-1,983	-158	-1,659
Humboldt	Caltrans	101	72	Eureka-Arcata corridor improvement (IIP)				47,198	2,141	45,057	0	0	0	0	0	38,198	0	1,983	158	6,859
San Luis Obispo	Caltrans			Cholame, convert to 4-lane expressway				-103,021	-30,600	-72,421	0	0	0	0	-14,000	-61,200	0	-13,900	-2,700	-11,221
San Luis Obispo	Caltrans	46	0226J	Cholame, convert to 4-lane expressway				124,555	30,600	93,955	0	0	0	0	14,000	82,734	0	13,900	2,700	11,221
San Luis Obispo	Caltrans	46	0226K	Route 46/41 Wye, convert to 4-lane expressway (IIP)				-133,700	-25,000	0	-108,700	0	0	0	-9,400	-95,300	0	-13,200	-2,400	-13,400
San Luis Obispo	Caltrans	46	0226K	Route 46/41 Wye, convert to 4-lane expressway (IIP)				143,700	35,000	0	108,700	0	0	0	19,400	95,300	0	13,200	2,400	13,400
San Luis Obispo	Caltrans	46	0226L	Route 46 Antelope Grade, convert to 4-lane expressway				-15,494	0	0	-15,494	0	0	0	-3,024	0	0	-10,300	-2,170	0
San Luis Obispo	Caltrans	46	0226L	Route 46 Antelope Grade, convert to 4-lane expressway				10,300	0	0	10,300	0	0	0	0	0	0	10,300	0	0
Madera	Caltrans	99	6297	South of Madera, Ave 7-Ave 12, 6-Lane widen (APDE)				-12,000	-3,000	0	-9,000	0	0	0	0	0	-3,000	-9,000	0	0
Madera	Caltrans	99	6297	South of Madera, Ave 7-Ave 12, 6-Lane widen				9,400	3,000	0	6,400	0	0	0	0	0	3,000	6,400	0	0
Tulare	Caltrans	99	6369	Tulare 6-Lane N/S widen, Av 200-Prosperity Av (IIP)(APDE)				-8,000	0	-2,000	0	-6,000	0	0	0	0	-2,000	-6,000	0	0
Tulare	Caltrans	99	6369	Tulare 6-Lane N/S widen, Av 200-Prosperity Av (IIP)				6,300	0	2,000	4,300	0	0	0	0	0	2,000	4,300	0	0
Tulare	Caltrans	99	6400G	Tagus 6-Lane N/S widening, Prosperity Av-Av 280 (IIP)				-82,325	-11,325	-71,000	0	0	0	0	-4,750	-59,000	0	-5,525	-1,050	-12,000
Tulare	Caltrans	99	6400G	Tagus 6-Lane N/S widening, Prosperity Av-Av 280 (IIP)				73,652	8,816	64,836	0	0	0	0	2,241	52,836	0	5,525	1,050	12,000
				Subtotal, Interregional Highway Projects				34,083	7,491	36,086	-3,494	-6,000	0	0	4,467	30,886	0	-4,300	-2,170	5,200
	Intercity R	ail (Pub	lic Tran	sportation) Proposals																
	Caltrans	rail		Raymer to Bernson Double Track			delete	-60,820	0	-60.820	0	0	0	0	0	-60,820	0	0	0	0
Los Angeles	Caltrans	rail	9882	Link Union Station			NEW	60,820	0	0	0	0	60,820	0	0	60,820	0	0	0	0
	SJRRC	rail	9883	Stockton Diamond Grade Separation			NEW	20.800	0	20.800	0	0	0	0	7.300	0	0	13.500	0	0
	SJRRC	rail	9884				NEW	15,000	0	.,			0	0	,	15,000	0	0	0	0
	Caltrans	rail	2191	, ,				-36,000	0	0		-34,000	0	0	0	-34,000	-100	-1,900	0	0
	Caltrans	rail	2191	· · · · · · · · · · · · · · · · · · ·				20.000	0	600	,	- /	0	0	1.000	16,400	600	2.000	0	0
	SJJPA	rail		Raised Platform Improvements				-18.000	0	0	-,	-,	0	0	0	-17.500	0	-500	0	0
	SJJPA	rail		Raised Platform Improvements				5.000	0	5.000		-,	0	0	0	4.500	0	500	0	0
	Caltrans	rail		Coast Subdivision Rail Corridor Improvements (18S-13)				-15,363	0	-,	-15.363	0	0	0	0	-15,363	0	0	0	0
	Caltrans	rail		Coast Subdivision Rail Corridor Improvements (18S-13)				26.863	0	0	,	_	26.863	0		26.863	0	0	0	0
	LOSSAN	rail		Central Coast Layover Facility Expansion				-8,000	0	-8.000	0	0	0	0	_	-8,000	0	0	0	0
San Luis Obispo		rail		Central Coast Layover Facility Expansion				8.000	0	0,000		0	0	0	-	8.000	0	0	0	0
Ca Edio Obiopo	2007111	raii	2100	Some State Edyovor I dollity Expansion				0,000	0		5,500	- 0		- 0	- 0	0,000		U	0	
				Subtotal, PTA Projects, Intercity Rail				18,300	0	-27,420	-6,363	-35,600	87,683	0	8,300	-4,100	500	13,600	0	0
		Total	Drance	ad 2020 STIP Drogramming				E0 202	7 404	0 600	0.057	41 600	07 602							
		rotai	rropos	ed 2020 STIP Programming				52,383	7,491	8,666	-9,857	-41,600	87,683	0						
		Notes																		

Notes:					
ITIP submitted 12/16/19					
PPNO 9882 - Scope not clearly defined, CON funding over multiple	years, m	issing co	st benefi	t analysis	
PPNO 9884 -Missing cost benefit analysis					
PPNO 2194 - Cost increase not explained, proposed improvements	may ber	nefit the S	State Inte	rcity Rail lin	ein the future
Balance of STIP Interregional Share					
Total County Share, June 30, 2019				1,031,872	
Total Now Programmed or Voted Since July 1, 2018				1,139,290	
Unprogrammed Share Balance				0	
Share Balance Advanced or Overdrawn				107,418	
Proposed New Programming				52,383	
Minimum				0	
Target				52,414	
Maximum				264,942	
Under (Over) Target				31	