

California Transportation Commission Meeting

March 15-16, 2016

Chris Schmidt, Chief

Division of Transportation Planning

Background

- Develop the First Active Transportation Modal Plan
- Identified in the <u>2012 Caltrans Program Review</u> and the <u>Complete Streets Action Plan</u>
- Strategic Management Plan Goal Triple Bicycle, Double Pedestrian, and Double Transit
- Support active transportation





Plan Objective

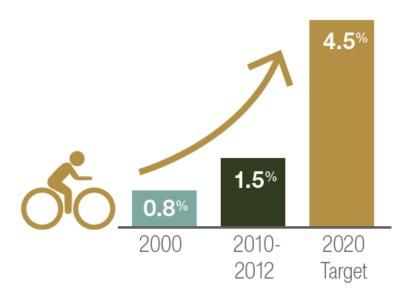
Develop a visionary and comprehensive **policy plan** to support active modes of transportation and create a framework to increase safe bicycling and walking

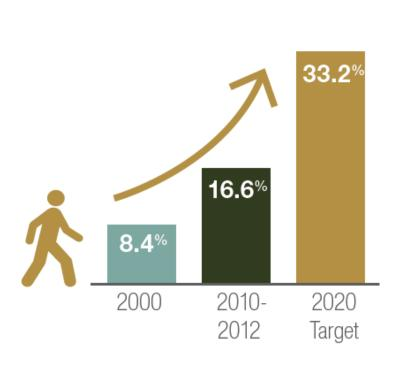




CALL FOR AUDIO 888-323-2715; Code: 5226057

Active Transportation Targets for 2020









Active Transportation Benefits

888-323-2715;

Code: 5226057

IF CALIFORNIA MEETS ITS 2020 TARGETS FOR WALKING AND BICYCLING



more California residents could meet the CDC's recommended hours of physical activity



saved in healthcare costs per year



pounds less CO2 emissions per year and \$830 million savings in congestion, collision, and vehicle maintenance and operations costs*





Focus of the Plan

- Caltrans and Local Agencies plan to improve:
 - non-motorized transportation facilities on the State system
 - connectivity with transit, passenger and high speed rail, and local and regional networks
- Will not replace existing policies and plans at the local and regional levels, but will complement these efforts.
- A policy plan, not a list of projects.





Guidance and Outreach

- Policy Advisory Committee (6)
- Technical Advisory Committee (6)
- Focus Groups (11)
- Regional Forums (10)
- Informational Meetings and Webinars (2)
- Online Surveys and Questionnaires (2)
- Public Review of Draft Plan
- Project Website





Code: 5226057

Steering Committees

ONGOING





POLICY ADVISORY COMMITTEE

Composed of Caltrans executive leadership and the California State Transportation Agency

Meet throughout the planning process

Provided oversight and strategic guidance on policy language as well as general direction of the plan





TECHNICAL ADVISORY COMMITTEE

Members represent most Caltrans headquarters divisions; all 12 districts; bicycling and walking advocacy groups; cities, counties, transit agencies, metropolitan planning organizations, and rural transportation planning agencies; and partners including the California Highway Patrol, Department of Motor Vehicles, California Transportation Commission, Office of Traffic Safety, and the Department of Public Health

Met six times during the planning process

Reviewed public input, develop recommendations, and provided feedback on Plan drafts





Code: 5226057

Public Outreach

PHASE 1: Gathered information on challenges, opportunities, and priorities to help identify objectives and strategies



10 FORUMS

REGIONAL FORUMS ONLINE

Spring 2016 forums included approximately 300 participants at the following locations: Redding, Oakland, Fresno, Riverside, San Diego, San Luis Obispo, Los Angeles, Folsom, Bishop, and Eureka

Forums were divided into morning and afternoon sessions – morning Agency Roundtables and afternoon Public Open Houses



Agency Roundtables engaged city, county, or Caltrans District staff in a discussion of opportunities and challenges for implementing active transportation projects



Public Open Houses engaged members of the public to identify draft strategies and action items



MORE THAN 3,200 RESPONDENTS

ONLINE SURVEY

Survey open from October 2015 - July 2016

Offered in Spanish and English

Gathered information on current transportation habits, improvement priorities, and needs and preferences related to bicycling and walking facilities



FOCUS GROUPS

STAKEHOLDER FOCUS GROUPS

Convened focus groups with over 120 participants throughout the state in Eureka, Redding, Yuba City, Oakland, Salinas, Modesto, Bakersfield, Coachella, Paramount, Santa Ana, and Logan Heights (a neighborhood of San Diego)

Conducted in both English and Spanish

Targeted outreach to gather feedback from disadvantaged and hard-to-reach communities that rely on active transportation

PHASE 2: Sought input and feedback on draft objectives and strategies



WORKSHOPS



3 SESSIONS



PUBLIC WORKSHOPS

Held two workshops with more than 200 participants, one in the Bay Area and one in Southern California

Participants were also able to participate in either session online via webinar

Held in October 2016

Gathered feedback on draft objectives and strategies

TRIBAL LISTENING SESSIONS

Three sessions held: Palm Springs, Woodland, and Trinidad

Sessions held in October and November 2016

Gathered input from California Native American Tribes about critical bicycle and pedestrian issues, concerns, and priorities in tribal communities

QUESTIONNAIRE

Questionnaire open from October 2016 through November 2016

Gathered feedback on draft strategies





Vision

By 2040, people in California of all ages, abilities, and incomes can safely, conveniently, and comfortably walk and bicycle for their transportation needs.





Plan Objectives



Safety. Reduce the number, rate, and severity of bicycle and pedestrian involved collisions



Mobility. Increase walking and bicycling in California



Preservation. Maintain a high quality active transportation system



Social Equity. Invest resources in communities that are most dependent on active transportation and transit





Safety Strategies

- **Education**: Provide consistent, accessible, and universal education about the rights and responsibilities of all roadway users
- Safer Streets & Crossings: Prioritize safety of vulnerable users in roadway design and operations
- Safety Data: Invest in the quality, completeness, timeliness, and availability of data on bicycle and pedestrian collisions
- Enforcement: Focus state and local enforcement of safety laws on highest risk behaviors by all road users





Mobility Strategies

- Connected & Comfortable Networks: Develop local and regional networks of high-quality bicycle and pedestrian facilities for all ages and abilities
- Multimodal Access: Integrate bicycle and pedestrian needs in planning and design of multimodal transportation systems and services
- **Efficient Land Use & Development:** Support regional and state efforts to integrate land use and transportation planning to maximize the effectiveness of active transportation investments
- **Network & Travel Data:** Develop consistent, high-quality data on bicycle and pedestrian travel and facilities
- Statewide Trails: Support low-stress or physically separated bicycle and trail routes of statewide significance for tourism, recreation, and utilitarian transportation
- Encouragement: Promote bicycling and walking for everyday transportation, recreation, improved health, and active living







Preservation Strategies

CALL FOR AUDIO 888-323-2715; Code: 5226057

- Quality of Condition: Establish and meet an expected quality of condition for bicycle and pedestrian infrastructure.
- Program Integration: Pursue internal and external partnerships to address bicycle and pedestrian needs in maintenance and preservation activities.





Social Equity Strategies

- Community Support: Strengthen engagement with disadvantaged communities by proactively seeking input on needs and providing technical guidance.
- **Equity Lens**: Address social equity when implementing all strategies from this plan.
- Access to Funding: Ensure that disadvantaged communities have the opportunity to participate in active transportation funding programs.





CALL FOR AUDIO 888-323-2715; Code: 5226057

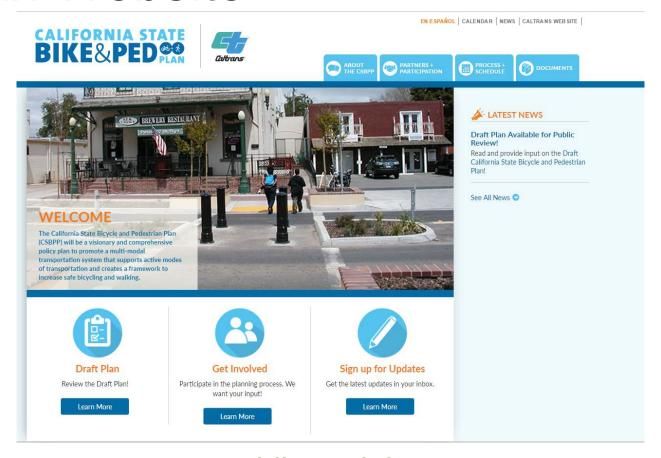
Implementation

- Infrastructure
- Education and Training
- Planning
- Data
- Staff





Plan Website



cabikepedplan.org





Next Steps

- The Final Plan
 Completed in April
 2017
- Develop Implementation Plan





