# SHOPP COMPLETE STREETS RESERVATION

An update presented by **Susan Lindsay** Complete Streets Program Manager Caltrans HQ

# AGENDA

# Overview of Complete Streets Reservation

Reservation Summary

Project Spotlights

Programming Status

Next Steps

# **OVERVIEW** OF COMPLETE STREETS RESERVATION



**\$100M** fund reservation in the SHOPP



34 projects identified across all 12 Caltrans
Districts



One-time stop-gap measure prior to development of Complete Streets targets in 2021 SHSMP

# OVERVIEW OF REVIEW PROCESS

#### **TEAM**

Sustainability, Design, Project Delivery, Landscape Architecture, Planning

#### **SCORING**

- Potential for increased connectivity
- Local alignment
- Public engagement
- DAC
- Safety

#### **PROCESS**

- Criteria developed in coordination with external partners (CWBTAC) and approved by Caltrans Executive Board in July 2020
- Review team scored projects based on approved criteria
- Projects that met multiple criteria elevated in priority
- Projects additionally screened for deliverability

## CS RESERVATION PROJECT SUMMARY



#### 12 projects

include separated, allages bicycle facilities.



#### 16 projects

have new sidewalks that close critical gaps in pedestrian access.



#### 26 projects

are in main street locations.




#### 2 projects

include "road diet" elements for community traffic calming.



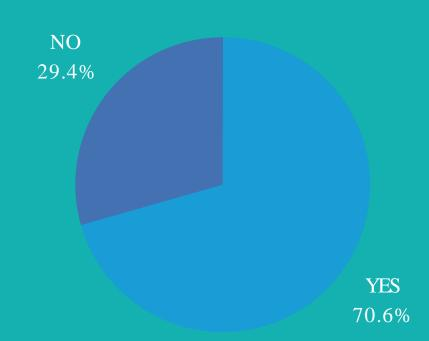






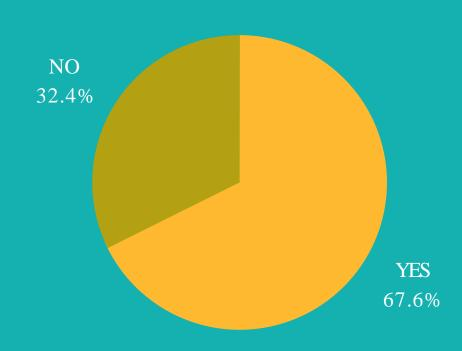
### CS RESERVATION PROJECT SUMMARY

# DISADVANTAGED COMMUNITIES



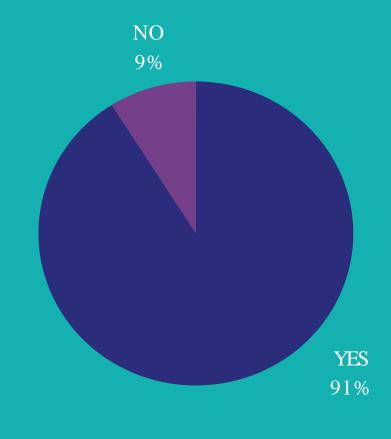
24 out of 34 projects are located partially or fully in a DAC

#### **SAFETY**



23 out of 34 projects have a history of collisions/include a safety component

#### LOCAL ALIGNMENT



31 out of 34 of projects were identified in local or regional plans



# CS RESERVATION – PROJECT SPOTLIGHTS

COVELO

**EUREKA** 

WATSONVILLE

Mendocino County


SR 162

Humboldt County

**HWY 101** 

Santa Cruz County

SR 129



SR 162

COVELO (D1)

#### PROJECT SUMMARY

Highest priority project for District 1 will build a Class I multi-use path adjacent to SR 162 providing key connectivity to low-income tribal community where 25% of students rely on walking/biking and no facilities exist

#### **PROJECT HIGHLIGHTS**

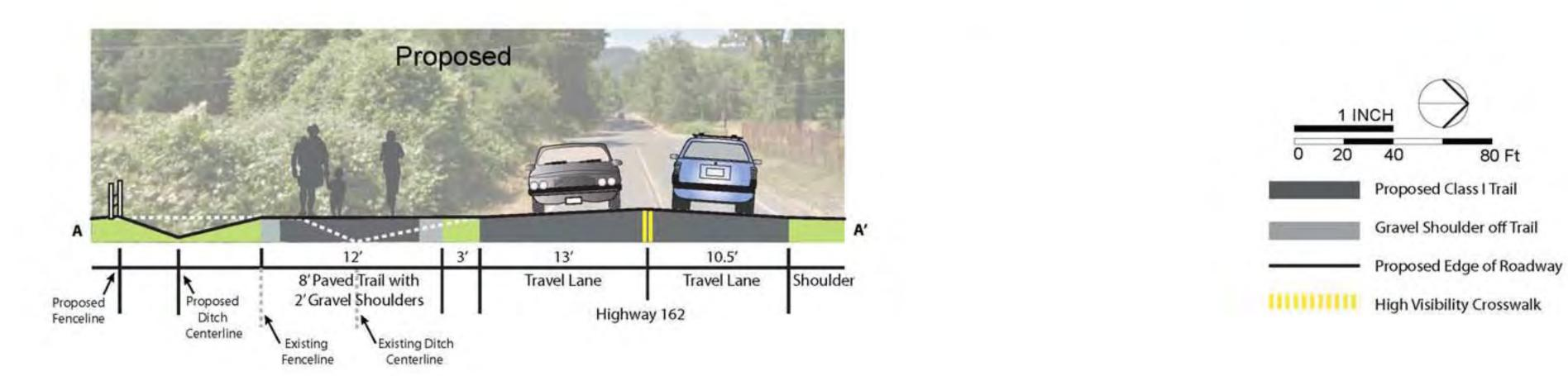
<u>DAC:</u> Fully; MHI \$38,114 (ACS 2018 5-year); 96.5% of students on FRPM

<u>Safety:</u> Bicyclist/pedestrians use vehicle lane where speeds are 40-55mph; multiple bike/ped collisions; will provide separated facility

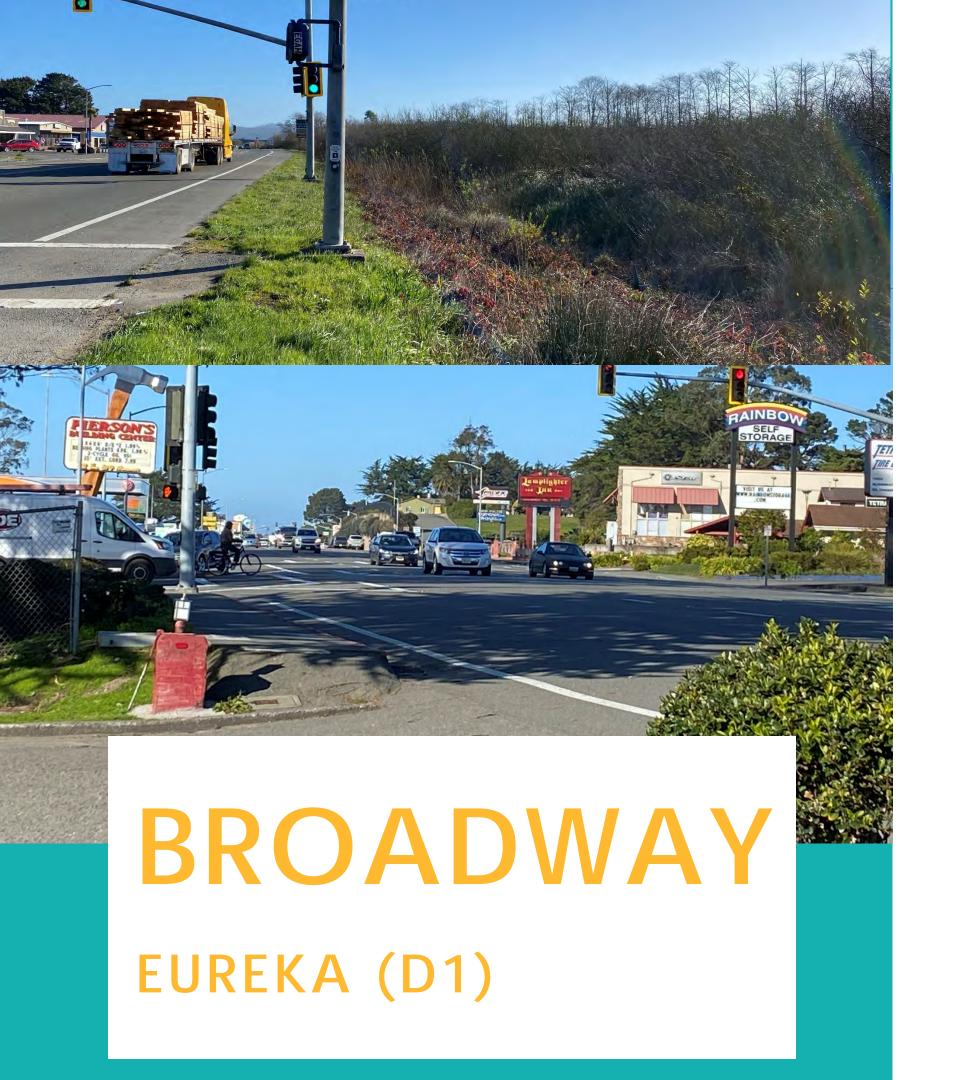
Local Alignment: Top priority in Mendocino regional non-motorized report and the local multimodal plan







80 Ft



#### PROJECT SUMMARY

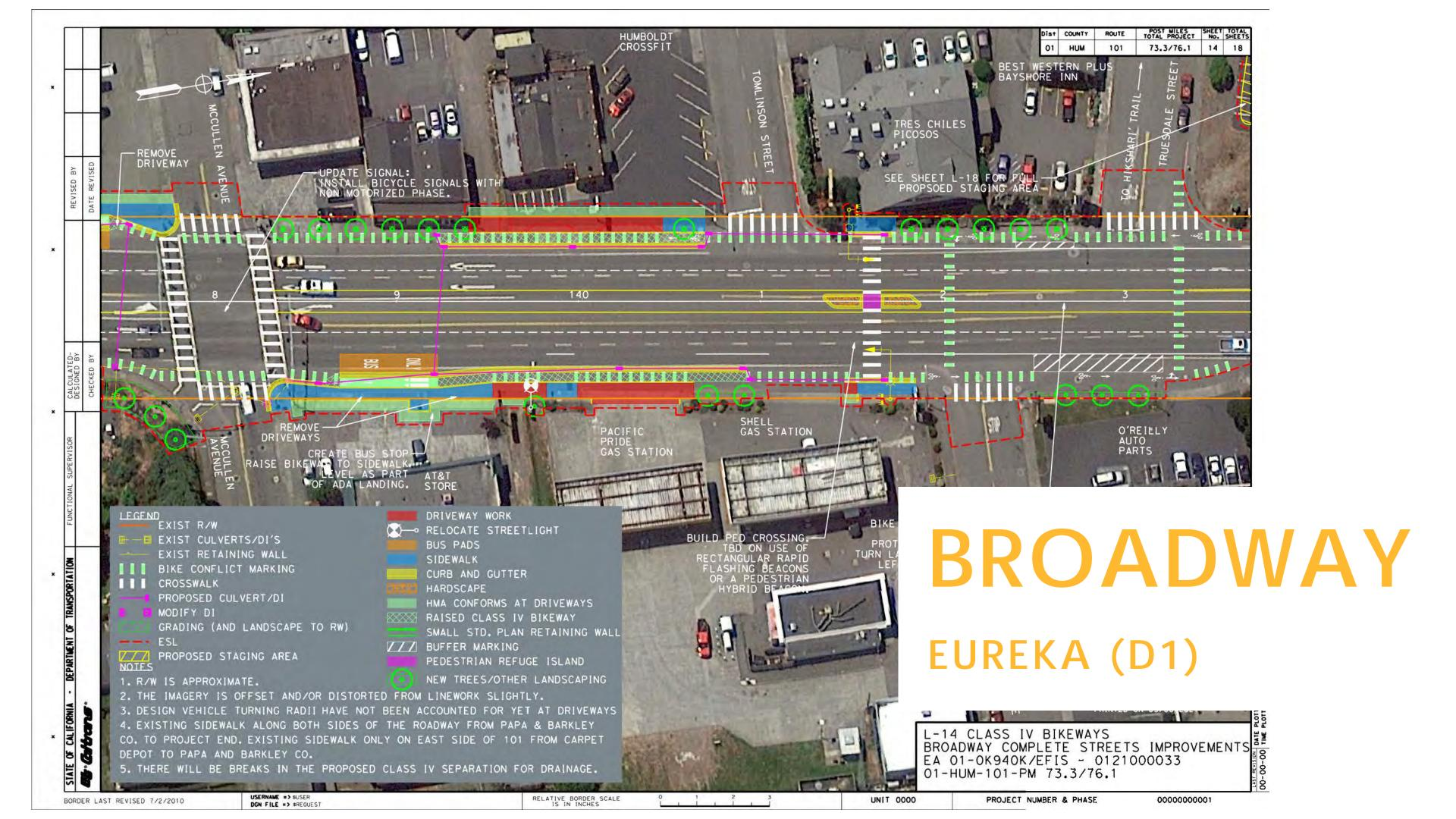
Will add bike/ped facilities to Broadway (US 101), currently busiest Main St in D1 and ranked high on OTS bike/ped collisions list; currently no bike facilities and only 3 pedestrian crossings in 1.3-mile stretch

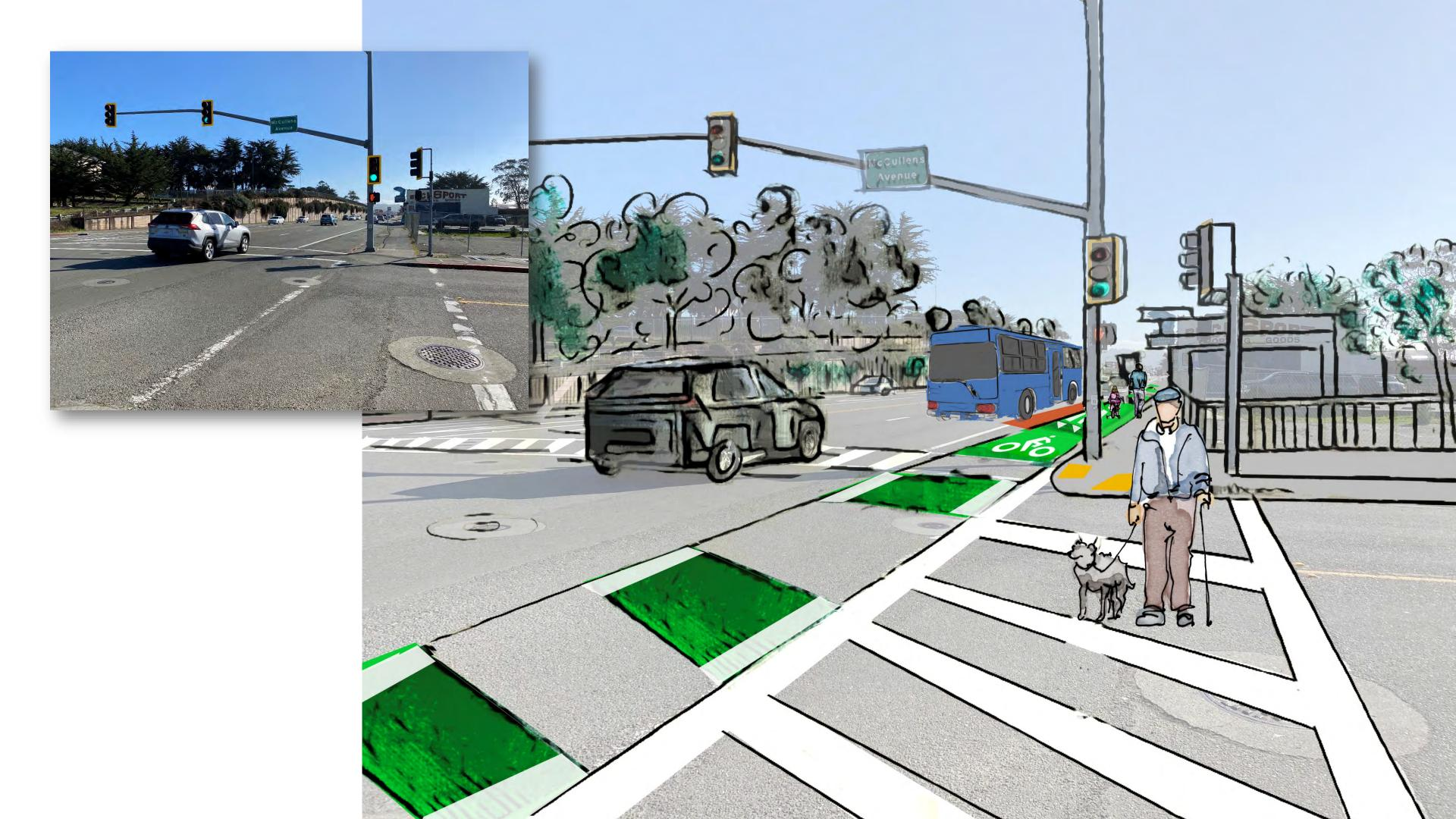
#### PROJECT HIGHLIGHTS


DAC: Fully; MHI \$43,375 (2018 ACS 5-year)

Safety: Busiest corridor in D1; high AADT (36,550); consistently high ranking on OTS list of highest bike/ped collisions; lack of pedestrian crossing infrastructure

Local Alignment: High regional priority; identified in numerous corridor plans and feasibility studies







SR 129

WATSONVILLE (D5)

#### **PROJECT SUMMARY**

Expands scope of existing SHOPP projects on SR 129 to build continuous bicycle and pedestrian network on SR 152 and SR 129 in Watsonville, city considered one of the most dangerous for walking/biking

#### PROJECT HIGHLIGHTS

<u>DAC:</u> Fully; 80-85% CalEnviroScreen 3.0 score; 88% of students eligible for FRPM

<u>Safety:</u> City ranks among the worst for ped. collisions and youth ped. collisions; between 2011-2017, 209 pedestrian collisions & 130 bicycle collisions

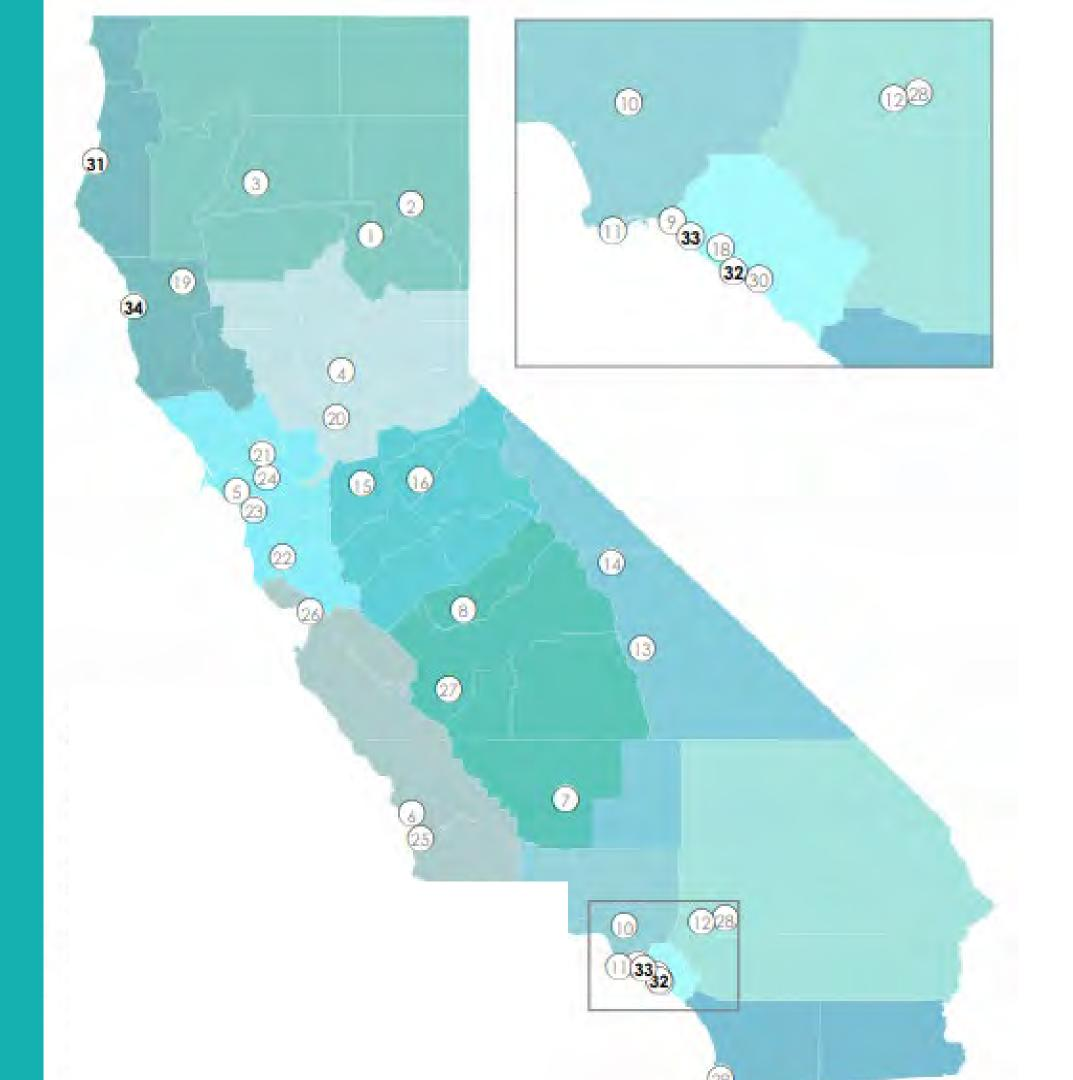
Local Alignment: Improvements identified in Safe Routes to School plan, regional transportation plan, and District 5 Active Transportation Plan





# PROGRAMMING STATUS

- This is the distribution of 34 projects across the state.
- 30 Projects have been Amended into the SHOPP.
- 1 project is at this meeting for Amendment.
- 3 remaining projects will come in for Allocation.



# DELIVERY STATUS

Number of projects starting construction by fiscal year

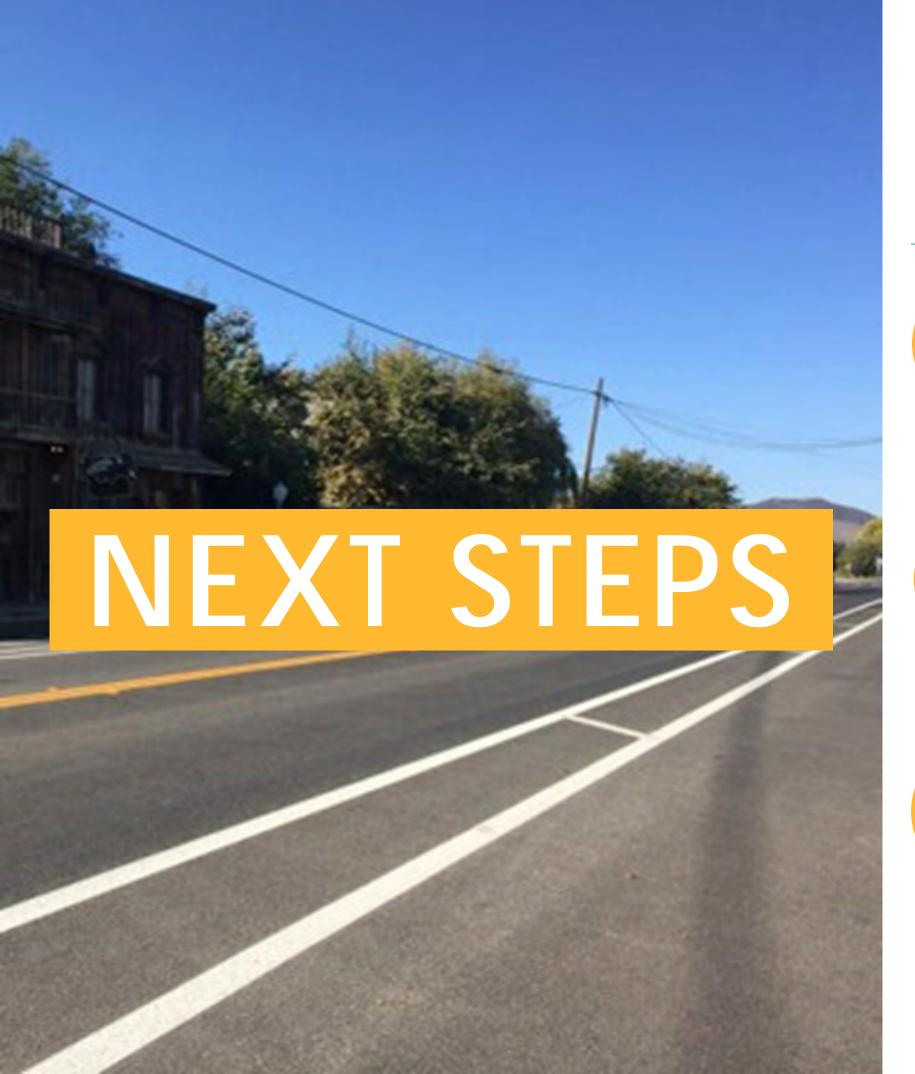
2021 2022

2023

2024







#### '21 SHSMP included Complete Streets as a new asset



 New Asset Manager for Complete Streets in Project Delivery



SME's identified in **District Design Divisions**



 Caltrans Active Transportation (CAT) Plans being developed for all 12 Districts; will inform performance targets and project development for the '23 SHSMP



#### '21 SHSMP included Complete Streets as a new asset



 Performance Targets for Fix Existing and Build New



6 Asset Types Crosswalks, Sidewalks,
 Bikeways Class I, II, II buffered,
 and IV



Funding

\$205 million for Fix Existing, \$1,384 million for Build New



#### QUESTIONS?

#### CONTACT

Susan Lindsay
Complete Streets Program Manager
susan.lindsay@dot.ca.gov