US 101 Montecito Flood & Mudslide January 9-21, 2018



California Department of Transportation US 101 PM 10.54 at Olive Mill OC 05-1J630



U.S. 101 at Olive Mill Overcrossing




U.S. 101 – Looking towards Olive Mill OC



US 101 Buried under 12 Feet of Mud/Debris



Mobilizing Equipment and Resources




Simultaneous, collaborated work to drain site




Work Continues 24/7

Search and Rescue / Recovery





Caltrans works to clear storm drains / culverts



"At one point there were four excavators filling four trucks every three minutes."



Final work to prepare highway surface



Note debris line on bridge support beam. Crews work to replace damaged guardrail on US 101.



US 101 BY THE NUMBERS

- 105,000 cubic yards removed
- 350 staff, Granite and Caltrans
- 40 pieces of equipment
- 1,500 trucks
- 13,000 truck loads of material/round trips
- 45,000 combined hours worked
- Responded to 9 locations over 11 miles
- Worked at 8 creek crossings
- Cost \$11.25 million





Look at what team work did for the 101freeway. Thanks @CaltransD5 and every crew that made this happen.



6:50 PM - 21 Jan 2018



Highway 192 Clean-Up Efforts Continue



California Department of Transportation EA 1J640: Hwy 144, 150, 192



Path of destruction along the banks of the San Ysidro Creek near Hwy. 192





Caltrans crews work to remove large boulders/debris along Hwy. 192

HIGHWAY 192 RECOVERY PLAN Repair and Rebuild Several Bridges

Bridges under long-term closure which will be completely replaced:

- Montecito Creek (PM 8.12)
- Romero Creek Bridge (PM 10.92)
- Toro Canyon Bridge (PM 12.49)
- Arroyo Parida Creek (PM 15.5) (Currently under 1-way traffic control)

Bridges remaining open with one-way traffic control, to be repaired:

- San Ysidro Creek Bridge (PM 9.6)
- Toro Creek Bridge (PM 12.14)







Thank you

